BCDCOG

Transit and Bus Stop Design Guidelines



October 2021









Table of Contents

		Page
1	Introduction	1-1
	Structure of the Guidelines	1-6
	Design Principles	1-7
	How to Use this Guide	1-9
2	Bus Stop Spacing and Placement	2-1
	Bus Stop Spacing	2-2
	Bus Stop Placement	2-4
3	Bus Stop Configurations	3-1
	Pull-Out Stops	
	In-Lane Stops	
	Boarding Bulb Stops	3-6
	Shared Bus-Bike Lanes	3-8
	Side Boarding Island Stops	3-9
	Shared Cycle Track Stops	3-10
	Transfer Centers	3-11
4	Bus Stop Typologies	4-1
	Transit Centers	
	Transfer Stops	
	Park & Rides	
	LCRT Stations	
	High Activity Stops	4-7
	Standard Stops	
	Summary of Bus Stop Amenities by Typology	
5	Bus Stop Amenities	5-1
	Landing Pads	
	Bus Stop Signs	
	Lighting	
	Real-Time Information	
	Enhanced Passenger Information	5-12
	Trash Cans	5-14
	Benches and Seating	5-16
	Shelters and Shade	5-18
	Bicycle Racks	5-21
	Fare Machines	5-23
	Electric Bus chargers	5-25
	Safety and Security Elements	5-26
6	Bus Stop Modifications	6-1
	Modifying Amenities at an Existing Bus Stop	
	Adding Bus Stops	
	Relocating Bus Stops	
	Removing Bus Stops	
	Modifications During Construction	



		hment Permits, Private Property Use Agreements, and Municipal Review tees	6-10
		onal Considerations	
	-	Dimensions	
		dii	
	-	dths	
		ation with Other Curb Uses	
8 Ir	mpleme	entation	8-1
Р	rioritizi	ng Investments	8-1
С	CARTA-	Approved and -Funded Amenities	8-3
		Installation And Maintenance	
Apper	ndices		i
		x A: Glossary of Terms	
Д	 Appendi	x B: Checklist for Bus Stop Inventory and maintenance Field Visits	iv
Д	Appendi	x C: Developer Checklist	ix
Д	 Appendi	x D: Bus Stop Accessibility and ADA Standards	xi
		x E: Amenity Standards and Specifications	
Д	Appendi	x F: Bus Stop Modifications Checklist	xxxii
Д	Appendi	x G: Bus Stop Amenities Installation Guide	xxxix
Д	Appendi	x H: CARTA Bus Stop Database	xl
		Figures	Page
Figure	e 2-1	Too Closely Spaced Bus Stops Slow Service without Significantly Increasing Access to Transit	2-2
Figure		Recommended and Maximum Stop Spacing for Local Fixed Routes.	
Figure		Undesirable Driveway Arrangements	
Figure		Acceptable Driveway Arrangements	
Figure		Near-Side, Far-Side, and Mid-Block Bus Stops	
Figure		Near-Side Stop in Charleston	
Figure Figure		Mid-Block Stop on Sam Rittenhouse Boulevard (Driveway shown	2-9
rigure	e 2-0	behind stop is not an intersecting street)	2-10
Figure	e 4-1	BCDCOG Typology Descriptions, Examples, and Characteristics	
Figure	e 4-2	BCDCOG Bus Stop Types and Minimum, Preferred, and Optional Amenities	
Figure	e 5-1	ADA Compliance at a Bus Stop	
Figure		ADA-Accessible Boarding Area (Landing Pad)	5-3
Figure		Bus Stop Sign Elements Mockup	
Figure		Bus Stop Sign Placement	
Figure	e 5-5	Examples of Bus Stop Lighting (Charleston, SC and North Charlest SC)	on, 5-8
Figure	e 5-6	Real-Time Arrival Information Board mounted to CARTA Bus Stop	5-10
Figur		Transit System Mans Installed at Rus Stons (Charleston SC)	



Bus Stop Guidelines Contents

Figure 5-8	Trash Can at a CARTA Bus Stop	5-14
	CARTA-Approved Bus Stop Benches in the Charleston region	
Figure 5-10	CARTA-Approved Leaning Rail Design(Source: BASCO)	5-17
Figure 5-11	Standard CARTA Shelter	5-18
Figure 5-12	Shade Sails at Avondale Park & Ride (Avondale, Arizona)	5-19
Figure 5-13	Building Overhang used for Shade at North Charleston Super Sto	p)5-19
Figure 5-14	Square Tube Bicycle Racks at Bus Stop (North Charleston, SC)	5-21
Figure 5-15	Off-Board Payment Equipment (New York, NY)	5-24
Figure 5-16	Example Overhead Charger Built by ABB	5-25
Figure 6-1	Example Rider Notice at Modified Bus Stop	6-7
	Stop at St Andrews Blvd / Sycamore Ave Before Relocating for Sa and Access Reasons	fety
Figure 6-3	Bus Stops by Municipality	6-12
Figure 6-4	Map of Bus Stops by Municipality	
Figure 7-1	Standard 40-Foot Bus Dimensions and Curb Radii Dimensions (AASHTO, 2011)	
Figure 7-2	Sight Distance Triangles for Intersections and Driveways	



1 INTRODUCTION

Bus stops are the "front door" of transit systems. Their location, design, and maintenance influence how riders experience transit. This document provides bus stop guidance for the Berkeley-Charleston-Dorchester region.

About the Transit and Bus Stop Design Guidelines

This document—the Transit and Bus **Stop Design Guidelines**—is a tool to help the Berkeley-Charleston-**Dorchester Council of Governments** (BCDCOG), Charleston Area Regional Transportation Authority (CARTA), and TriCounty Link (TCL), and its regional partners deliver transportation choices that link people, jobs, and community conveniently, consistently, and safely. The intent of the Guidelines is to facilitate the proper siting, design, installation, and maintenance of either existing or proposed bus stops throughout the Tri-county Region. These guidelines were developed by BCDCOG for CARTA, As TCL service evolves into an urban area system, they can be applied.



CARTA stop on Rivers Avenue at Remount Road






Why It's Important

Well-designed bus stops enhance the transit experience, decrease perceived wait times for transit services, and can contribute to increased ridership.

Conversely, poorly designed bus stops can decrease customer satisfaction, make transit less attractive to potential new customers, and potentially make waiting at stops unsafe for riders.

Who Should Use these Guidelines

The information in these Guidelines will be of use to anyone involved in the planning, design, construction, maintenance, and/or use of bus stops: community members, transit staff, planners at the municipal, county, and state level, and developers and private landowners. More information on these audience types is available in the **How to Use this Guide** section.



No Two Transit Stops Are Identical

Every bus stop has unique site characteristics, which can make designing a consistent bus stop challenging. The Transit and Bus Stop Design Guidelines outline best practices for bus stop design and present clear and practical recommendations for processes such as choosing bus stop locations, placing amenities at bus stops, and prioritizing stop upgrades. These Guidelines are applicable to bus stops used by CARTA and TriCounty Link.



Guidance and Standards

Much of the content in this document is not intended to be strict standards, but rather to provide **guidance** and inform design decisions within the site context. Flexibility is central to the development of these guidelines, especially given the fact that the region is subject to earthquakes, hurricanes, and flooding. Site contexts and these potential impacts must be considered when designing a bus stop.

However, information pertaining to the Americans with Disabilities Act (ADA) for making bus stops accessible are **standards** that should be followed.

This document incorporates the latest mandates and best practices as of September 2021.





About BCDCOG

BCDCOG is an association of, by and for local governments that helps Berkeley, Charleston and Dorchester county leaders plan for common needs, cooperate for mutual benefit and coordinate for sound regional development, including oversight for two public transit programs—CARTA and TriCounty Link (TCL).



CARTA Approved and Funded Amenities

CARTA's over 860 stops vary in terms of their ridership, existing condition, and level of service. These guidelines include the process for CARTA to prioritize capital improvements at stops. Importantly, they also describe the approved amenities for CARTA stops that the agency could fund for stops. The amenities and the baseline capital costs for each that CARTA could cover are summarized below. These amenities are described in detail in Chapter 5 Bus Stop Amenities.



#	CARTA-Approved Amenity	Total Cost (see note)
1	Bus stop post and sign	\$150
2	ADA-compliant landing pad	\$4,825
3	Bike rack	\$168
4	Solar shelter lighting	\$1,550
5	Bench	\$906 - \$1,620
6	Trash can	\$105 - \$525
7	Shelter	\$12,495
8	Digital signage (not pictured)	\$8,515 - \$9,315

Notes:

Minimum amenities at all CARTA bus stops are a bus stop post, sign, and ADA compliant landing pad. If a municipality calls for additional amenities, CARTA would pay for the baseline cost of those amenities. Any additional costs due to upgraded or additional amenities, including variations in paint schemes, must be borne by the relevant municipality requesting that upgraded amenity. Developers would cover all costs of any new stop or stop improvements, including the installation.

The costs above for bus stop capital items do not include engineering or install fees. Those additional fees are below:

- Engineering fees ranging from \$10,000 to \$20,000 per shelter/bench
- Shelter installation at approximately \$6,500



- Bench installation at approximately \$1,500
- Digital signage installation at approximately \$750
- LED signage installation at approximately \$1,100

In this Chapter

The rest of this chapter includes three sections: (1) structure of the guidelines, (2) design principles, and (3) how to use this guide.

CARTA Is Here to Help

CARTA receives requests year-round and implements modifications to bus stops on an as-needed and approved basis.

To make a bus stop-related request for CARTA, email Transit Planning at beleny@bcdcog.com or call BCDCOG at (843) 529-0400.



STRUCTURE OF THE GUIDELINES

The Guidelines include the following sections:

Chapter	What Questions It Answers
1 Introduction	What are design guidelines? Who are they for?
2 Bus Stop Placement	Where do bus stops go? What factors are important?
3 Bus Stop Configuration	• How can bus stops be configured in different roadway environments?
4 Bus Stop Typologies	What are the different types of bus stops in the system? How do they differ in terms of their minimum, preferred, and optional amenities?
5 Bus Stop Amenities	• What amenities can be found at bus stops? How should they be placed?
6 Bus Stop Modifications	What are the processes to request changes to a bus stop?
7 Operational Considerations	What else should be considered when designing a bus stop?
8 Implementation	 How are bus stop investments prioritized? How much do bus stops cost? Who installs and maintains amenities?



DESIGN PRINCIPLES

A high-quality transit stop is one that is well connected to the neighborhood or community it serves, accommodates the needs of all transit passengers freely and comfortably, increases the safety of those boarding, alighting, waiting for, or riding the bus and permits efficient transit operations. Bus stop design should be guided by the following principles:



Locate Bus Stops in Convenient and Comfortable Locations

Bus stops should be located in places that are convenient to where people are traveling to and from, including concentrations of residences or jobs and major destinations such as social services or shopping destinations.



Locate Bus Stops in Safe Locations

Bus stops should be located where passengers feel comfortable, which is a location with enough people, activity, and/or lights to not feel isolated. In addition, the location of the stop itself should be well lit, and the stop should provide adequate space for waiting riders to sit or stand, away from other pedestrian flow and street traffic.



Make Bus Stops Visible and Easily Identifiable

Bus stops should be located in easily identifiable places, so they can be found without difficulty by riders and bus drivers alike. Stops should follow CARTA or TCL branding guidelines so that they are a recognizable component of the transit infrastructure.



Provide Amenities to Make the Wait Comfortable

Providing amenities, such as benches, lighting, bike facilities, trash cans, etc. at stops make waiting for the bus more comfortable. While it is not practical nor cost-effective to provide all amenities at all stops, more extensive amenities should be provided at high need locations.





Provide Information on Available Services

Bus stops should make it intuitive for riders to know when and where they're traveling. Bus stop signs should provide basic service information such as route number and destination. Higher volume stops should have schedule and route information at the stop.



Integrate Bus Stops into Street Design Processes

When new developments are constructed, the stops should be designed as part of the overall project, rather than placed as an afterthought. Similarly, when roads and/or sidewalks are reconstructed, bus stops should be developed as part of the overall design.



Provide Good Pedestrian and Bicycle Access to Bus Stops

Bus stops should be located at sites that provide safe, ADA-accessible pedestrian access to the surrounding area, especially to the other side of the street. This should include well-defined and contiguous pathways to and from the stop, as well as crosswalks. ADA compliance is a primary concern in the Tri-County Region. As pedestrian and bicycle infrastructure develops, the responsible agencies will need to encourage pedestrian pathways, especially pathways to/from high volume bus stops.



HOW TO USE THIS GUIDE

These Guidelines are designed for many different target audiences. BCDCOG partners with relevant parties for the design and placement of high-quality bus stops.

To help explain roles and responsibilities, this document organizes audiences into four categories: (1) community members, (2) BCDCOG staff, (3) agency at the city, county, and state level, and (4) developers and property owners.

Start Here: In Which Group Do You Belong?



COMMUNITY

Transit riders, residents, elected officials, employers



BCDCOG/CARTA STAFF

CARTA staff, TriCounty Link staff



OTHER AGENCY STAFF

Municipal, county, and state planners and engineers



DEVELOPERS

Developers and property owners



Community

For Information On:	GoTo
Bus stop typologies and their minimum, preferred, and optional amenities	Chapter 4 Bus Stop Typologies
ADA Accessibility Overview	 Chapter 5 Bus Stop Amenities Appendix D Bus Stop Accessibility and ADA Standards
Requesting Bus Stop Modifications	Chapter 6 Bus Stop Modifications
Amenity Installation and Maintenance Responsibilities	■ Chapter 8 Implementation
Temporary bus stop modifications during construction	 Chapter 6 Bus Stop Modifications, page 6-9 ("Modifications During Construction")





BCDCOG/CARTA Staff

For Information On:	GoTo	
Bus Stop Spacing and Placement Guidelines:	Chapter 2 Bus Stop Spacing and Placement	
Configurations for Different Roadway Contexts	Chapter 3 Bus Stop Configurations	
Bus stop typologies and their minimum, preferred, and optional amenities	Chapter 4 Bus Stop Typologies	
Guidance for the selection and placement of amenities for bus stops	Chapter 5 Bus Stop AmenitiesAppendix G	
ADA Accessibility Overview	Chapter 5 Bus Stop AmenitiesAppendix D Bus Stop Accessibility and ADA Standards	
Guidance for attaining encroachment permits, private property use agreements, and municipal review committees	 Chapter 6 Bus Stop Modifications, pages 6-10 	
Operational considerations for operators and bus stop placement	 Chapter 7 Operational Considerations 	
Prioritizing bus stop investments	Chapter 8 Implementation	
Amenity Installation and Maintenance Responsibilities and Amenity Cost Estimates	Chapter 8 Implementation	
Checklist for Bus Stop Inventory Field Visits	■ Appendix B	
Amenity Standards and Specifications	Appendix E	
Bus Stop Modifications Checklist	■ Appendix F	
Bus Stop Database	■ Appendix H	



Other Agency Staff

For Information On:	Go То	
Bus stop typologies and their minimum, preferred, and optional amenities	 Chapter 4 Bus Stop Typologies 	
Bus Stop Spacing and Placement Guidelines	Chapter 2 Bus Stop Spacing and Placement	
Configurations for Different Roadway Contexts	Chapter 3 Bus Stop Configurations	
Requesting Bus Stop Modifications	Chapter 6 Bus Stop Modifications	
ADA Accessibility Overview	Chapter 5 Bus Stop AmenitiesAppendix D Bus Stop Accessibility and ADA Standards	





Developers

For Information On:	Go To	
Checklist to begin with	Appendix C Developer Checklist	
Bus stop typologies and their minimum, preferred, and optional amenities:	■ Chapter 4 Bus Stop Typologies	
Guidance for attaining encroachment permits, private property use agreements, and municipal review committees	 Page 6-10 Encroachment Permits, Private Property Use Agreements, and Municipal Review Committees 	
Amenity Installation and Maintenance Responsibilities and Amenity Cost Estimates	■ Chapter 8 Implementation	
Amenity Standards and Specifications	Appendix E	
Temporary bus stop modifications during construction	 Page 6-9 Modifications During Construction 	



2 BUS STOP SPACING AND PLACEMENT

This chapter explains where bus stops should go, from the corridor to the site: How far apart should they be from one-another? Where, relative to the intersection? And what other factors are important?

The information in this chapter helps plan optimal bus stop locations for fixed-route service. It also ensures that enough space is allocated for bus stops at an early design stage. This is particularly relevant for planning entire corridors or multiple stops surrounding new developments. However, it can also be used for a single bus stop.

This chapter includes the following two sections:

- Bus Stop Spacing discusses the recommended distance between bus stops, as well as considerations for stop pairing and high transfer activity stops.
- Bus Stop Placement discusses factors to be considered in selecting new bus stop locations along a route.



BUS STOP SPACING

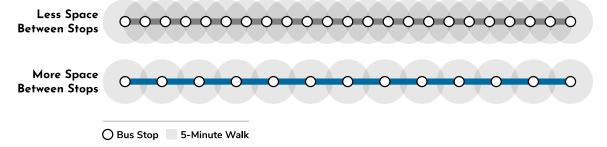
Key Takeaways

- Aim for stop spacing of 1,300 feet for local fixed routes.
- When possible, pair inbound and outbound bus stops, so that riders can get on and off the bus on opposite sides of the street, in same general area.
- In places with lots of transfers between routes, place bus stops as close to one another as possible, to make transfers easier for riders.



The distance between stops significantly impacts travel times. More closely spaced stops provide customers with shorter walk times, but they also increase travel times and are the major reason that transit is slower than automobile travel. Each additional stop requires the bus to decelerate, come to a complete stop, load and unload riders, and then accelerate and re-merge into traffic. Most customers want transit service that balances convenience and speed, and the number and location of stops is a key component of determining that balance.

Figure 2-1 Too Closely Spaced Bus Stops Slow Service without Significantly Increasing Access to Transit



Spacing Guidelines

The ideal spacing of bus stops is based on the density of population and employment around a stop. In areas where there are more people living and working, bus stops should be closer together. The BCDCOG Spacing Guidelines below recommend an average stop spacing of 1,300 feet for local fixed routes. For express routes, stops are only placed at the route termini and, if applicable, a central point in downtown Charleston (e.g. the Visitors' Center).

Figure 2-2 presents guidelines for the space between stops and stops per mile for CARTA's fixed route bus service. Guidelines for maximum stops per mile and minimum spacing between stops are included for areas where walking conditions are poor or



there are other significant operating considerations limiting placement (see also Chapter 7 – Operational Considerations)

Figure 2-2 Recommended and Maximum Stop Spacing for Local Fixed Routes

Bus Stop Spacing Standard	Local Fixed Routes
Recommended Stops per Mile	4-6
Recommended Spacing between Stops	1,300 feet
Maximum Stops per Mile	8
Minimum Spacing between Stops	660 feet

These guidelines do not apply to express routes, whose stops are only placed at the route termini and, if applicable, a central point in downtown (e.g., the Visitors' Center).

In dense or sparse areas or corridors, a variation to the standard is warranted. CARTA staff use professional judgement for spacing, especially with placing at large attractors and trip generators. They work to adjust spacing to accommodate accessing key destinations, which might result in stop spacing that falls below the minimum guidelines.

Stop Pairing

Whenever possible, bus stop locations should be paired, so that customers board and alight on opposite sides of the same street in the same vicinity when making a round trip. This allows the transit service to be more intuitive and maximizes convenience for the greatest number of users.

Stops with High Transfer Activity

At locations where transfer activity between routes is heavy, bus stops for the intersecting routes should be located as close to each other as possible in order to shorten travel for passengers transferring between routes.



BUS STOP PLACEMENT

Key Takeaways

- When possible, make bus stops accessible by a sidewalk in good condition, between the bus stop and the nearest intersection.
- Bus stop placement should be responsive to major activity generators and should have a direct, accessible path to them.
- When possible, place bus stops on the far side of intersections.



In addition to spacing, existing conditions such as roadway type, sidewalk conditions and land use affect where new or moved bus stops are placed and how they are designed. Additional considerations that impact the safety, convenience, and accessibility of a stop, such as placement relative to street intersections must also be considered. The following is an overview of several factors that influence the placement of bus stops.

Environmental Context

The environmental context of an area impacts bus stop placement. Environmental factors, such as surrounding land use, street network, and the infrastructure conditions surrounding a bus stop are often important considerations for placement and design of bus stops.

Land Use and Activity Generators

Placing bus stops near activity centers, such as shopping areas, civic buildings, schools, medical centers, or multi-unit residential complexes attracts ridership by enhancing the convenience of transit service.

In areas where there are several activity centers in close proximity, such as a block with several popular shopping destinations, bus stop placement will depend more on bus stop spacing and other factors. However, for major activity generators (industrial areas, the airport, malls, hospitals, etc.), the stop should be located close to the entrance of the destination.

Street Network

The functional class designation of a bus stop's roadway indicates the general characteristics of a roadway including its intended purpose and typical roadway speed. It can impact both design and operation of bus service and stops. For example, wider streets (often a higher functional class) may allow for curb extensions (also called bulb-



outs) at bus stops, which create more space for amenities and reduce the pedestrian crossing distance. However, wider streets also typically have higher speeds, which increase the sight distance needed for bus operators and make it harder for pedestrians to cross the roadway. As such, adjacent roadway speed and width should be considered when siting and designing a bus stop.

Driveways

Driveways and other curb cuts near bus stops can pose safety hazards for boarding and alighting passengers and transit vehicles. There are six principles that guide the siting of bus stops in relation to driveways,¹ enumerated as follows and illustrated in Figure 2-3 and Figure 2-4.

- 1. Avoid restricting sight distances for exiting vehicles.
- 2. Avoid blocking a driveway that provides the only access to a property
- 3. Avoid unloading passengers into driveways.
- 4. Stop on the far side of a driveway if there is adequate sidewalk length close to the intersection.
- 5. Allow for safe sight distances for exiting vehicles.
- 6. Where there are two driveways in a constrained location near an intersection and the best stop location is on the far side of the second driveway, a transit vehicle may block the second driveway.

There may be locations where it is not possible to meet all six principles for driveway arrangements to create or preserve equal access to the transit stop. Safety and accessibility are the most important considerations when siting stops around driveways and curb cuts.

 $^{^{1}}$ These principles are adapted from MDOT MTA's Bus Stop Design Guide (2019).



2-5

Figure 2-3 Undesirable Driveway Arrangements

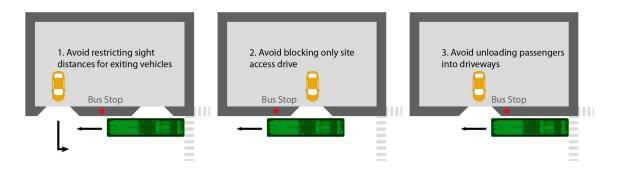


Figure 2-4 Acceptable Driveway Arrangements



Getting to and from the Bus Stop

Most people traveling to and from the bus stop are pedestrians or users of a wheeled mobility device, such as a wheelchair or bicycle. Therefore, the conditions of the sidewalk and connections with the surrounding area are important determinants of transit access and affect the prioritization of bus stop improvements.

At the least, a stop should be accessed by a sidewalk in good condition between the bus stop and the closest intersection. In addition, a safe, nearby street crossing with curb cuts for wheelchairs is required; almost all riders will need to make round trips using a pair of bus stops. For denser areas where it is likely that many people visit multiple destinations in a single bus trip, priority should be given to making sure that there is an accessible path throughout the area. For bus stops which serve mostly a single destination, the focus can be on a path between that destination and the bus stop.

Bicycling and transit can complement each other, and the reach of the transit service can be greatly extended by providing connections so that people can combine these two modes in a single trip. Particularly in more outlying locations where the transit network is less dense, people may be more likely to access the bus stop by bicycle. Generally, bicycle lanes and separated paths increase bicycle usage by making riders



safer and more comfortable. Wherever possible, bus stops should be placed close to this bicycle infrastructure, especially at places where a stop can facilitate bicycle connections to areas without transit service. In addition, some stops may warrant more bicycle parking. See Chapter 3 – Bus Stop Configuration for bus stop guidelines for designing bus stops that interact with on-street bicycle infrastructure.

Bus Stop Location Relative to Intersection

Bus stop position directly impacts the convenience and accessibility of the transit system. Determining the proper position of bus stops involves choosing between near-side, far-side and mid-block stops. While many other factors should be considered when choosing a bus stop position, including adjacent land use, space availability, and pedestrian access, the location of the stop relative to the intersection is an important consideration. If all other factors were similar, far-side stops would be preferable, since they encourage people to cross behind the bus and not in front. However, there are often complicating factors. The Bus Stop Configuration section (Chapter 3) of this document provides drawings for how bus stops should fit at each possible bus stop position.

Figure 2-5 Near-Side, Far-Side, and Mid-Block Bus Stops



Figure 2-6 Near-Side Stop in Charleston



Near-Side

Near-side bus stops are located before an intersection, allowing passengers to load and unload while the vehicle is stopped at a red light or stop sign (see Figure 2-4). Near-side bus stops can minimize interference when traffic is heavy on the far-side of an intersection. At stop-controlled locations, near-side stops eliminate "double stopping," as passengers can board the bus during the stop. Additionally, at near-side stops, gaps in traffic flow are created for buses re-



entering traffic at the intersection and passengers access the bus closest to the crosswalk.

The stop configuration can generate conflicts with right turning vehicles. Delays associated with loading and unloading passengers may lead to unsafe driving practices, where right turning vehicles drive around the bus to make a right turn in front of the bus. Additionally, buses serving near-side stops may restrict sight distances for crossing pedestrians and vehicles.

Far-Side

Far-side bus stops are located after an intersection, allowing the bus to travel through the intersection before stopping to load and unload passengers. When the bus pulls away from the stop to reenter traffic at an intersection controlled by a traffic signal, the signal generates gaps in traffic allowing buses to reenter the traffic lane. Far-side stops also require shorter deceleration distances and encourage pedestrians to cross behind the bus. Far-side bus stops support the use of a broad array of active transit signal priority treatments and take up the least amount of curbside space. Additionally, far-side stops provide additional right turn capacity at the intersection by eliminating bus blockage in the curb lane on the approach to the intersection.

However, during peak travel periods, when traffic is heavy and bus queuing is possible, intersections may be blocked by buses waiting to access a far-side bus stop. Queued buses may restrict sight distances for crossing pedestrians and vehicles. Additionally, stopping far-side after stopping for a red light may interfere with bus operations as well as general traffic flow.





Figure 2-7 Far-Side Stop Located at Calhoun Street at Meeting Street

Mid-Block

Mid-block bus stops are located between intersections. Mid-block stops minimize sight distance problems for vehicles and pedestrians. Additionally, passenger waiting areas located mid-block often experience less pedestrian congestion. However, mid-block stops require both deceleration and acceleration areas, requiring additional distances for no parking restrictions or increased turnout construction costs. Mid-block stops also increase walking distances for patrons crossing at intersections, or result in patrons illegally crossing the street mid-block.

Mid-block stops should generally be used under special circumstances, such as where large destinations justify high-volume access or when the distance between adjacent intersections exceeds stop spacing recommendations.



Figure 2-8 Mid-Block Stop on Sam Rittenhouse Boulevard (Driveway shown behind stop is not an intersecting street)





3 BUS STOP CONFIGURATIONS

This chapter provides technical guidance on bus stop configurations in different operating environments.

The position of a bus stop relative to the travel lane affects how easily buses can reenter traffic flow and continue on their route.

It includes seven categories of configurations: (1) pull-out stops, (2) in-lane stops, (3) boarding bulb stops, (4) shared bus-bike lanes, (5) side boarding island stops, (6) shared cycle track stops, and (7) transfer centers.

For pull-out, in-lane, and boarding bulb stops, placement specific guidance is also provided. As described in Chapter 2 – Bus Stop Spacing and Placement, bus stop position is the location of the bus stop relative to the intersection or within a block. Types of bus stop positions include far-side (just after an intersection), near-side (just prior to an intersection), mid-block (at least 200' away from any intersection).

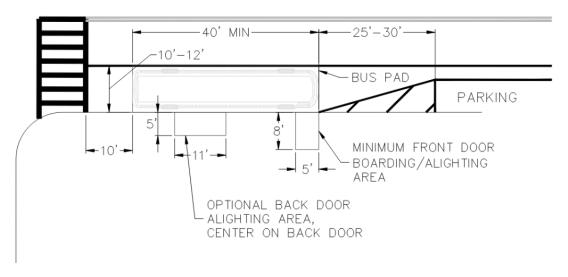
The majority of CARTA buses are between 35' and 40'. As such, the dimensions shown below are designed for 40' buses. These dimensions are technical recommendations and their feasibility are subject to available right of way. Refer to Appendix D for more detail on ADA standards relevant to bus stop accessibility.



PULL-OUT STOPS

A pull-out bus stop is located in a curbside lane requiring the bus to merge out of and back into the travel lane in order to serve the stop. Pull-out stops are a low-cost option for bus stops on streets with curbside parking. Pull-out stops prioritize through-traffic, including through-moving transit and are most useful where flow is a priority or where in-lane stops would be problematic. Pull outs are designed to be long enough to accommodate 40' vehicles.

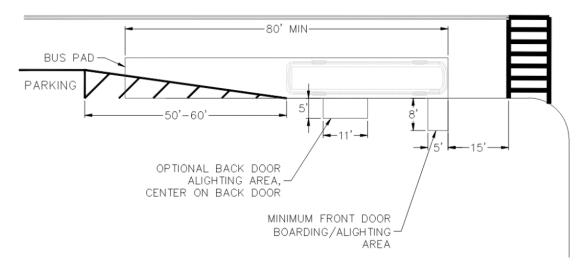
Far-Side Pull-out Stop



- Maintain a minimum of 10' clear distance from crosswalk to bus dwelling location at all times.
- Bus pads shall be a minimum of 8.5' wide.
- Bus pads shall end before the crosswalk. If the bus pad must extend into the crosswalk, the bus pad shall extend across the full width of the crosswalk.



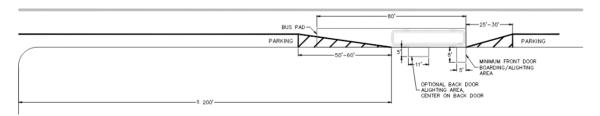
Near-Side Pull-Out Stop



GENERAL GUIDELINES

- Maintain a minimum of 10' clear distance from crosswalk to bus dwelling location at all times.
- Bus pads shall be a minimum of 8.5' wide.
- Bus pads shall end before the crosswalk. If the bus pad must extend into the crosswalk, the bus pad shall extend across the full width of the crosswalk.

Mid-Block Pull-Out Stop



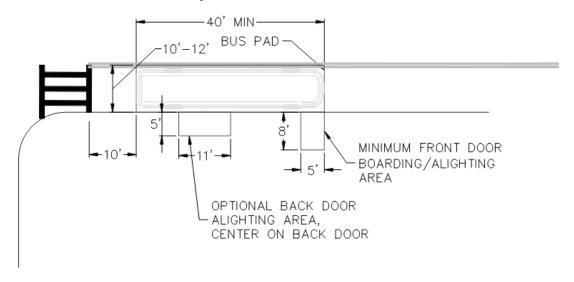
- Bus pads shall be a minimum of 8.5' wide.
- Bus pads shall end before the crosswalk. If the bus pad must extend into the crosswalk, the bus pad shall extend across the full width of the crosswalk.



IN-LANE STOPS

In-lane bus stops are located in a travel lane, allowing the bus to serve the stop and continue the route without having to merge out and then back into the travel lane. In-lane stops are a low-cost option, requiring a minimum of a sign and ADA boarding area, while saving the bus time since it does not have to pull out into traffic. In-lane stops also result in a more compact bus stop zone as compared to pull-out stops, preserving parking and other curbside uses.

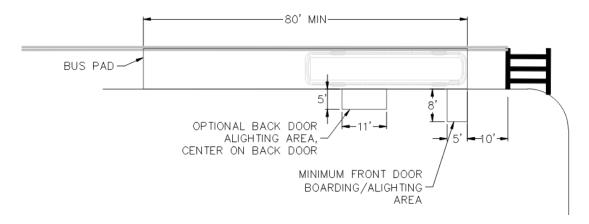
Far-Side In-Lane Stop



- Maintain a minimum of 10' clear distance from crosswalk to bus dwelling location at all times.
- Bus pads at in lane stops shall extend the full width of the lane.
- Bus pads shall end before the crosswalk. If the bus pad must extend into the crosswalk, the bus pad shall extend across the full width of the crosswalk.



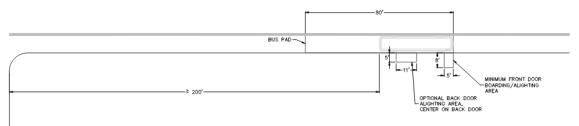
Near-Side In-Lane Stop



GENERAL GUIDELINES

- Maintain a minimum of 10' clear distance from crosswalk to bus dwelling location at all times.
- Bus pads at in lane stops shall extend the full width of the lane.
- Bus pads shall end before the crosswalk. If the bus pad must extend into the crosswalk, the bus pad shall extend across the full width of the crosswalk.

Mid-Block In-Lane Stop



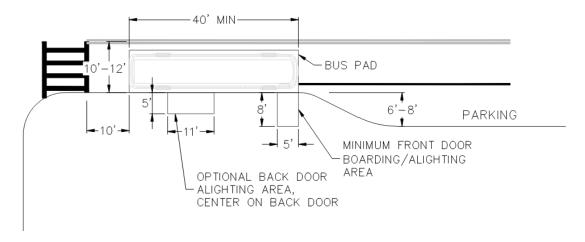
- Bus pads at in lane stops shall extend the full width of the lane.
- Bus pads shall end before the crosswalk. If the bus pad must extend into the crosswalk, the bus pad shall extend across the full width of the crosswalk.



BOARDING BULB STOPS

Boarding bulb stops use curb extensions to align the transit stop with the parking lane, creating an in-lane stop. Boarding bulbs improve speed and reliability, provide more space for transit passenger amenities, and maintain clear pedestrian paths on the sidewalk. Curb extensions are most effective in dense urban environments with high pedestrian activity or areas where the sidewalk is too narrow to accommodate a bus stop. Boarding bulb stops also reduce the need to displace parking spaces since a bus serving a stop on a curb extension will stop in the traffic lane instead of traveling into the parking lane as they do at pull-out bus stops. Finally, boarding bulb stops work well in conjunction with crosswalks by reducing the crossing distance for pedestrians.

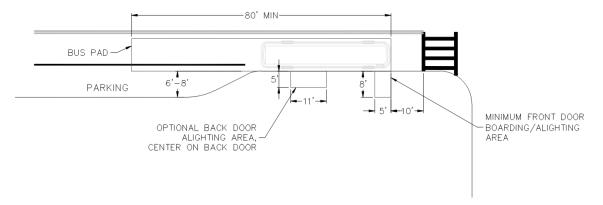
Far-Side Boarding Bulb Stop



- Maintain a minimum of 10' clear distance from crosswalk to bus dwelling location at all times.
- Bus pads at boarding bulb stops shall extend the full width of the lane.
- Bus pads shall end before the crosswalk. If the bus pad must extend into the crosswalk, the bus pad shall extend across the full width of the crosswalk.
- Bus bulbs shall be long enough to serve all doors of at least one design vehicle.
- Bus bulbs shall extend up to 2' from the edge of the travel lane. Bus bulbs typically extend out 6-8' from the curb.



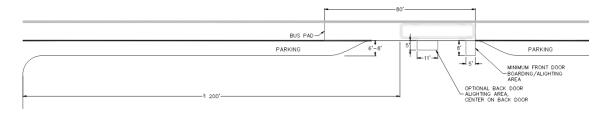
Near-Side Boarding Bulb Stop



GENERAL GUIDELINES

- Maintain a minimum of 10' clear distance from crosswalk to bus dwelling location at all times.
- Bus pads at boarding bulb stops shall extend the full width of the lane.
- Bus pads shall end before the crosswalk. If the bus pad must extend into the crosswalk, the bus pad shall extend across the full width of the crosswalk.
- Bus bulbs shall be long enough to serve all doors of at least one design vehicle.
- Bus bulbs shall extend up to 2' from the edge of the travel lane. Bus bulbs typically extend out 6-8' from the curb.

Mid-Block Boarding Bulb Stop

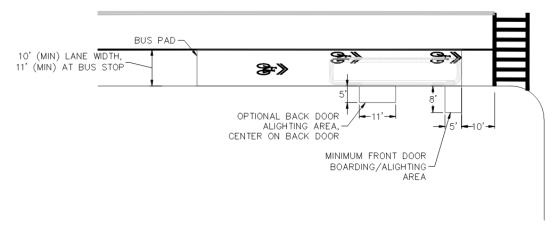


- Bus pads at boarding bulb stops shall extend the full width of the lane.
- Bus pads shall end before the crosswalk. If the bus pad must extend into the crosswalk, the bus pad shall extend across the full width of the crosswalk.
- Bus bulbs shall be long enough to serve all doors of at least one design vehicle.
- Bus bulbs shall extend up to 2' from the edge of the travel lane. Bus bulbs typically extend out 6-8' from the curb.



SHARED BUS-BIKE LANES

Shared bus-bike lanes improve the speed, reliability, and efficiency of bus service and enhance safety for cyclists. Stops adjacent to a bus lane may have high passenger volumes, since typically bus lanes are used for corridors with heavy transit usage. Shared bus-bike lanes are applicable on curbside or offset bus lanes with no existing or planned dedicated bicycle facility.



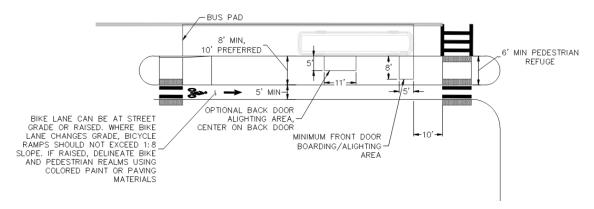
- Maintain a minimum of 10' clear distance from crosswalk to bus dwelling location at all times.
- In shared bus-bike lanes, bus pads shall extend the full width of the lane to provide a level surface to both buses and bikes.
- Bus pad lengths shall be 80' at near-side and mid-block stops and 40' at far-side stops.
- Bus pads shall end before the crosswalk. If the bus pad must extend into the crosswalk, the bus pad shall extend across the full width of the crosswalk.
- In shared bike-bus lanes, shared lane markings shall be placed in the center or left side of the lane. At bike/bus stops, shared lane markings shall be placed at the left side of the lane.



SIDE BOARDING ISLAND STOPS

Side boarding island stops, also referred to as floating stops, are designed to channelize a bike lane between the sidewalk and the bus stop boarding zone itself. Boarding islands eliminate the interaction between buses and bicycles at the curb, and allow the bus to stop in-lane while maintaining physical bike lane protection and providing separation to more users. Pedestrians crossing the bicycle lane should be channeled into clearly-marked crossings to reduce conflicts between bicycles and pedestrians.

While there are currently no examples of floating bus stops in the BCDCOG region, this type of bus stop facility is an emerging design.



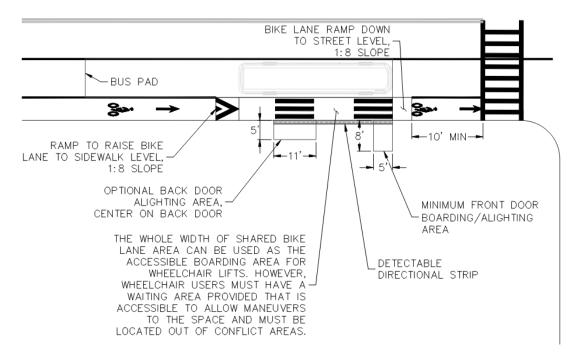
- Maintain a minimum of 10' clear distance from crosswalk to bus dwelling location at all times.
- Bus pads shall be a minimum of 8.5' wide.
- Bus pad lengths shall be 80' at near-side and mid-block stops and 40' at far-side stops.
- Bus pads shall end before the crosswalk. If the bus pad must extend into the crosswalk, the bus pad shall extend across the full width of the crosswalk.
- Bus island shall be long enough to serve all doors of at least one design vehicle.



SHARED CYCLE TRACK STOPS

Shared Cycle Track stops are used when limited right-of-way precludes boarding islands on streets with standard bicycle lanes. In this configuration, a bike lane or protected bike lane rises and runs along the boarding area, along the curb, rather than wrapping behind the boarding area. Bicyclists can ride through the boarding area when no transit vehicles are present, but must yield the space to boarding and alighting passengers when a bus stops.

While there are currently no examples of shared cycle track stops in the BCDCOG region, this type of bus stop facility is an emerging design.



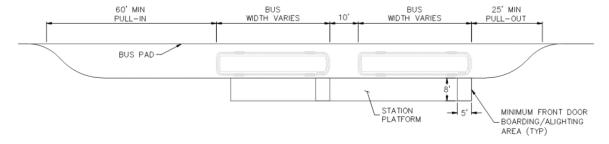
- Maintain a minimum of 10' clear distance from crosswalk to bus dwelling location at all times.
- Bus pads shall be a minimum of 8.5' wide.
- Bus pad lengths shall be 80' at near-side and mid-block stops and 40' at far-side stops.
- Bus pads shall end before the crosswalk. If the bus pad must extend into the crosswalk, the bus pad shall extend across the full width of the crosswalk.
- Ensure bicyclists are in view of traffic at intersections.
- Maintain a 10' distance between the bike ramp exiting the boarding platform and crosswalk.



TRANSFER CENTERS

Several of CARTA's stops that experience high ridership as well as a high volume of transfers are designated as Transfer Centers. Transfer Centers are often installed along the systems most frequent transit routes and should have design footprints that accommodate multiple buses at a time.

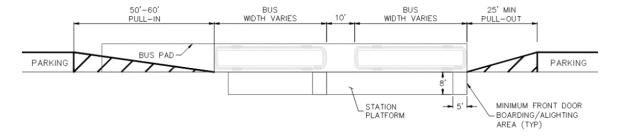
Pull-Out Transfer Center



GENERAL GUIDELINES

- All bus stops and transfer centers shall be long enough to accommodate the number and types of buses using it.
 - For each additional bus, add the length of bus plus 10' of clearance between the consecutive buses.
- Accommodations such as emergency call boxes, area maps, real-time information displays, shelters, benches, lighting, bicycle racks, and trash receptacles are preferred at transfer centers.

In-Lane Transfer Center



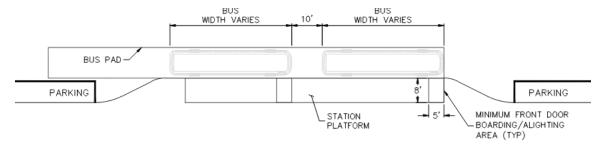
GENERAL GUIDELINES

- All bus stops and transfer centers shall be long enough to accommodate the number and types of buses using it.
 - For each additional bus, add the length of bus plus 10' of clearance between the consecutive buses.



- In-lane transfer centers should not be used as dwelling centers at the end of route lines.
- Accommodations such as emergency call boxes, area maps, real-time information displays, shelters, benches, lighting, bicycle racks, and trash receptacles are preferred at transfer centers.

Bulb-Out Transfer Center



GENERAL GUIDELINES

- All bus stops and transfer centers shall be long enough to accommodate the number and types of buses using it.
 - For each additional bus, add the length of bus plus 10' of clearance between the consecutive buses.
- Bulb out transfer centers should not be used as dwelling centers at end of route lines.
- Accommodations such as emergency call boxes, area maps, real-time information displays, shelters, benches, lighting, bicycle racks, and trash receptacles are preferred at transfer centers.



4 BUS STOP TYPOLOGIES

This chapter groups all CARTA and TCL bus stops into six "types" according to their context and usage. These types reflect the diversity of bus stops in the region, from standard stops to major urban transit centers.

One of the unique factors of the BCD region is the diversity of communities—rural, suburban, urban, and historic—creating a range of transit operating environments for both CARTA and TCL.

Together, the six types below form a bus stop "typology", which categorizes bus stops based on their operational characteristics, service levels, ridership, and surrounding land use contexts.

- 1. Transit Centers
- 2. Transfer Stops
- 3. Park & Rides
- 4. LCRT Stations
- 5. High Activity Stops
- 6. Standard Stops

These categories help determine which amenities are suitable at different stops. All stops will have required, preferred, and optional amenities based on their type:

Figure 4-1 provides a description of each bus stop type, examples for each, and how the types differ in terms of weekday ridership and frequency.



Bus Stop Guidelines Bus Stop Typologies

Figure 4-1 BCDCOG Typology Descriptions, Examples, and Characteristics

Stop Type	Description	Examples	CARTA Buses per Weekday
Transit Centers	Official CARTA transit centers	 N. Charleston Super Stop/Shipwatch Sq. Downtown Transit Center (including Transit Mall, Mary St. @ Meeting St., Visitors Center) Citadel Mall 	~100 Buses every 6 min
Transfer Stops	Stops with transfer activity but are not official transit centers	 Calhoun St / Jonathan Lucas St (far side) Hungry Neck Blvd / Theater Dr (Mt. Pleasant Towne Centre) Calhoun St / St Philip St 	60-90 Buses every 10 min
Park & Rides	Parking lots with connecting services to major activity centers	 Citadel Mall P&R Melnick P&R Wando Crossing P&R Walmart-Market at Oakland James Island Walmart Dorchester Village Shopping Center 	15-60 Buses every 15-60 min
LCRT Stations	Future Lowcountry Rapid Transit Stations	 LCRT stations at Mall Drive, Hanahan Road, John Street, and others 	Buses every 10 min
High Activity Stops	Stops where ridership, transfer activity, and/or proximity to a major activity center merit higher investment	 Medcom St/Trident Medical Center Waterfront Park King St/Mt Pleasant St (Joseph Floyd Manor) 	30-50 Buses every 30 min
Standard Stops	The most typical stops often served by 1 route		<30 Buses every 30-60 min



TRANSIT CENTERS

Transit Centers are transit stops that experience very high ridership and a high number of transfers. They usually serve the system's most frequent bus routes. Since these stops have the region's highest level of ridership and service, they should provide a wide range of information and passenger amenities.

CARTA maintains 3 official transit centers: the
North Charleston Super Stop, the Downtown
Transit Center (including Transit Mall, Mary
Street at Meeting Street, Visitors Center), and the
Citadel Mall. The Shipwatch Square Center is planned to replace the North Charleston
Super Stop.





Bus stop at Citadel Mall.



Mary Street Transit Center (Downtown Charleston).



 $North\,Charleston\,Super\,Stop.$

Amenities

Required	Preferred	Optional
 Landing Pad Bus Stop Sign Shelter Lighting Real Time Information Enhanced Passenger Information Trash Can Bench 	■ Bike Rack	Electric Bus ChargerFare MachineCar Parking



Bus Stop Guidelines Bus Stop Typologies



Safety and Security Elements

TRANSFER STOPS

Transfer Stops have higher ridership and levels of bus service than most CARTA stops. They are characterized by serving more than 1 bus route. Transfer stops should provide high levels of passenger amenities and information to help riders navigate the bus system. Transfer stops can have extended boarding areas to accommodate multiple buses at the same time.

Transfer stops such as Calhoun Street at Jonathan Lucas Street (far side) and Hungry Neck Boulevard at Theater Drive (Mount Pleasant Towne Center) have significant transfer activity but are not official transit centers.

Example



Bus stop at Calhoun St / Jonathan Lucas St.



Amenities



Required	Preferred	Optional
Landing Pad	Bike Rack	■ Fare Machine
Bus Stop Sign		 Safety and Security Elements
Shelter		
Lighting		
 Real Time Information 		
 Enhanced Passenger 		
Information		
Trash Can		
Bench		

PARK & RIDES

Park & Ride stops are parking lots with connecting transit services that allow commuters heading to major activity centers to leave their vehicles and transfer to a bus for the remainder of their journey. CARTA and TriCounty Link operate 19 Park & Ride lots. Park & Ride stops have special amenity needs, such as the provision of parking and additional passenger information. The North Charleston Rivers Avenue Park & Ride is one example of the region's Park & Ride stops.



Example



North Charleston Rivers Avenue Park & Ride (2150 Melnick Dr, North Charleston, SC 29406)

Amenities

Required	Preferred	Optional
Landing Pad		■ Fare Machine
Bus Stop Sign		Electric Bus Chargers
Shelter		
Lighting		
 Real Time Information 		
 Enhanced Passenger Information 		
Trash Can		
Bench		
 Safety and Security Elements 		
■ Bike Rack		
Car Parking		

LCRT STATIONS

The Lowcountry Rapid Transit is a programmed Bus Rapid Transit line that will connect North Charleston and Charleston via US 78/US 52 (the Rivers Avenue corridor) from the Exchange Park Fairgrounds to the Charleston Peninsula/Medical District. LCRT stations will have special branding and many amenities. These station design guidelines are being developed as part of the separate LCRT study, and they will occupy their own bus stop type within the design guidelines. There are 20 LCRT stations planned for the corridor.



Bus Stop Guidelines Bus Stop Typologies



LCRT Station Architecture

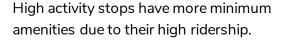


LCRT Station Amenities



HIGH ACTIVITY STOPS

High activity stops have high existing or potential ridership due to proximity to major or transit-critical destinations. These include but are not limited to hospitals, transportation facilities, large residential developments, low-income housing, shopping centers, government buildings, colleges, and universities. Roughly 25 CARTA stops fall into the High Activity Stops type.





Example



Bus stop at Medcom St / Trident Medical Center.

Amenities

Required	Preferred	Optional
Landing Pad	Shelter	■ Fare Machine
Bus Stop Sign	Bike Rack	 Safety and Security Elements
Lighting		
 Real Time Information 		
 Enhanced Passenger 		
Information		
Trash Can		
Bench		



STANDARD STOPS

The vast majority of CARTA stops (about 750) fall into the Standard Stops type. These stops, typically served by only 1 route, experience relatively lower ridership and bus service.

Because they range widely in terms of curb condition, ADA compliance, and room available for investment, these stops have minimum requirements that require only ADA compliance and a bus stop sign. These stops have a longer list of preferred amenities that are recommended to be included where space and funding allow.



Example





Standard Stops with a variety of curb conditions, room available for improvements and investment, as well as ADA compliance.

Amenities

d	Optional
ng nced Passenger nation Can	 Real Time Information Bike Rack Safety and Security Elements Fare Machine
ו וו	er ing nced Passenger nation n Can



Bus Stop Guidelines

Bus Stop Typologies

SUMMARY OF BUS STOP AMENITIES BY TYPOLOGY

Figure 4-2 shows the required, preferred, and optional amenities for all bus stop types. Good faith efforts should be made to meet these requirements. Beyond **required** amenities, every effort should be made to include **preferred** amenities at stops, but they may not be feasible because of physical constraints or other factors. **Optional** amenities are the remaining amenities that may feasibly be included at a bus stop.

Figure 4-2 BCDCOG Bus Stop Types and Minimum, Preferred, and Optional Amenities

Amenity	Transit Centers	Transfer Stops	Park & Rides	LCRT Stations	High Activity Stops	Standard Stops
🍰 ADA compliance	Required	Required	Required	*	Required	Required
Bus stop sign	Required	Required	Required	*	Required	Required
Lighting	Required	Required	Required	*	Required	Preferred
Real-time information	Required	Required	Required	*	Preferred	Optional
Enhanced passenger information	Required	Required	Required	*	Required	Preferred
Trash can	Required	Required	Required	*	Required	Preferred
🌦 Bench	Required	Required	Required	*	Required	Preferred
Shelter	Required	Preferred	Required	*	Preferred	Preferred
Rike rack	Preferred	Preferred	Required	*	Preferred	Optional
† Fare machine	Optional	Optional	Optional	*	Optional	Optional
Electric bus charger	Optional		Optional	*		
Safety and Security Elements	Required	Optional	Required	*	Optional	Optional
Parking	Optional		Required	*		

^{*}LCRT station amenities are being determined through a separate study.



5 BUS STOP AMENITIES

Bus stop amenities are the elements available at a given bus stop, such as bus stop signs, maps, shelters, and benches. This chapter provides guidance on the bus stop amenities referenced in Chapter 4 – Bus Stop Typologies.

Amenities covered in this chapter include:



Landing pads



Bus stop signs



Lighting



Real-time information



Enhanced passenger information



Trash cans



Benches and seating



Shelters and shade



Bike racks



Fare machines



Overhead chargers for electric buses



Safety and Security Elements

Each category of amenity includes: (1) a description, (2) where they're required, preferred, or optional, (3) guidance, (4) roles and responsibilities, and (5) relevant appendices. Photos and diagrams are available when relevant.

One central consideration for bus stop amenities is compliance with the Americans with Disabilities Act (ADA). For more information on **ADA compliance**, see the callout box on the next page.



ADA Compliance

Access to bus stops is essential to the success of the transit network. Accessible boarding and alighting areas help to afford equal access to transit for all passengers, including those who use wheelchairs or other mobility devices. All bus stops being installed or upgraded must conform to the physical dimension requirements derived from the Americans with Disabilities Act of 1990 (ADA) and the Public Rights-of-Way Accessibility Guidelines (PROWAG), which are the primary federal guidelines for accessibility relating to transit facilities produced by the United States Access Board. Modifying existing stops to comply with ADA, though desirable from an accessibility perspective, is not required under ADA. Modification of existing stops can be difficult, especially if the stops are at sites with limited easement or not subject to CARTA's control, such as shopping malls, on state rights-of-way, or suburban subdivisions.

A bus stop area is a designated location indicated by a bus stop sign where the bus will stop to let passengers board and alight. Bus stop signage, landing pads, passenger waiting areas, benches, and shelters are subject to ADA requirements to ensure access for all users. Flag stop areas/zones are not considered a designated area and thus not subject to the requirements outlined.

Bus stops with any of the amenities included in this chapter must have a 3-foot wide path through the stop for pedestrians to bypass the stop. Additionally, a 3-foot wide path must be provided to access any of the bus stop elements provided, including shelters, information, and any interactive elements such as push buttons. ADA Compliance was identified as one of the largest areas of opportunity for improving bus stops in the Charleston region.

With warning strip

By minimum

By strip

Figure 5-1 ADA Compliance at a Bus Stop





LANDING PADS

The landing pad, also known as the accessible boarding area, is the place where riders get on and off the bus from the front door, directly adjacent to the bus stop sign. This is also the space where bus drivers deploy the ramp for riders using mobility devices, such as a wheelchair.

Landing Pads are a Top Priority

The landing pad is the BCDCOG's top priority for compliance with ADA mandates. Other amenities listed in this chapter are important but should not displace investment in adequate landing pads.

Where They're Required

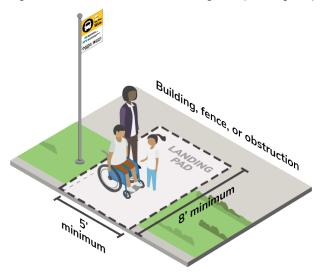
Transit Center	Park High Activity er Transfer Stop & Ride LCRT Station Stop		Standard Stop		
Required	Required	Required	TBD	Required	Required

Guidance

According to ADA Standards issued by the U.S. Department of Transportation (DOT), all new or upgraded bus stops are **required** to have a front landing pad that:

- Provides a firm, stable surface
- Provides a clear length of 96 inches (8 ft.) minimum, measured perpendicular to the curb, and a clear width of 60 inches (5 ft.) minimum, measured parallel to the roadway

Figure 5-2 ADA-Accessible Boarding Area (Landing Pad)



- Parallel to the roadway, has a slope that is the same as the roadway, to the maximum extent practicable
- Has a cross slope perpendicular to the roadway that does not exceed 1:48 (approx. 2%)



A rear accessible boarding area should also be provided at high ridership bus stops to accommodate boardings and alightings occurring at the rear door of the vehicle. Since the position of the rear door may vary somewhat on various bus types, the rear door clear zone is recommended to be 10' wide (parallel to the roadway), and 4' deep (perpendicular to the roadway). Finally, landing pads and clear zones should not be obstructed by any physical features such as utility poles, sign poles, trees, newspaper machines, etc.

For CARTA, the standard depth for poured concrete or asphalt landing pads is 4".

Roles and Responsibilities

Role	Responsibilities and Considerations
BCDCOG/CARTA Staff	 Coordinate with dev/town planners to make sure all new/upgraded stops have landing pad and that they meet federal guidelines Does not own street and road right-of-way, except within certain Transit Centers Responsible for approving all landing pad designs Responsible for designing or constructing accessible landing pads and paths [when appropriate]
Other Agency Staff	 Responsible for designing or constructing accessible landing pads and paths [when appropriate] Coordinate with CARTA for their installation as outlined in Chapter 8 – Bus Stop Modifications
Developer	 Responsible for designing or constructing accessible landing pads and paths [when appropriate] Coordinate with CARTA for their installation as outlined in Chapter 8– Bus Stop Modifications

Relevant Appendices

Appendix D – Bus Stop Accessibility and ADA Standards





BUS STOP SIGNS

Bus stop signs are the most basic element of a bus stop and are vital to the transit customer experience. As such, all bus stops served by CARTA must have consistently maintained bus stop signs, indicating where bus drivers will stop and where riders will board and alight the bus.

Where They're Required

Transit Center	Transfer Stop	Park & Ride	LCRT Station	High Activity Stop	Standard Stop
Required	Required	Required	TBD	Required	Required

Guidance

This guidance covers: (1) elements and design, (2) placement, and (3) mounting.

Sign Elements and Design

Figure 5-3 shows a potential bus sign design for CARTA. It shows the information that should be visible on all CARTA bus stop signs: bus stop icon and text; route number(s), name(s), direction(s), terminus(es), and service type(s); contact information; transit provider logo and branding; and the bus stop ID code.

Figure 5-3 Bus Stop Sign Elements Mockup



Note: The above mockup is not intended to be an official sign redesign. It is shown only to convey the key elements that should be visible on all bus stop signs.



Sign Design and Accessibility (ADA)

Transit signs should have letter styles, design, and color choices that are unique to the transit system so that passengers can easily identify bus stops. Customer information on the signs, as discussed earlier, should be legible and clear for all users, including persons with disabilities. According to ADA requirements, letters and numbers should have a width-to-height ratio between 3:5 and 1:1 and a stroke-width-to-height ratio between 1:5 and 1:10 (Toolkit for the Assessment of Bus Stop Accessibility and Safety, TCRP Report 19, 1996). The characters and background of signs should be contrasting and should have a non-glare finish. When possible, double-sided signs should be used, so the sign is visible from both directions.

Sign Placement

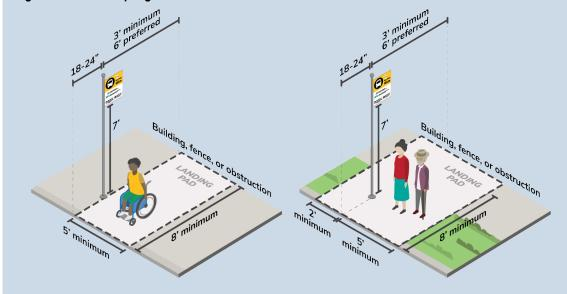
Bus stop signs should be placed where customers board at the front door of the bus, adjacent to the landing pad.

Sign Placement: Inside or Outside the Landing Pad

Figure 5-4 shows minimum dimensions for the placement of a sign with respect to the landing pad of the stop.

If the sign is placed outside the landing pad concrete, then the landing pad must be the standard 5' width, perpendicular to the street (left side of Figure 5-4). However, if the sign is placed *inside* the landing pad concrete, then the minimum landing pad width must be 2' wider (right side of Figure 5-4).

Figure 5-4 Bus Stop Sign Placement





Sign Mounting

Whenever possible, bus stop signs should be mounted on their own post or other approved standard post, such as a square post perforated by holes down its length, to make it easier to recognize for riders with visual disabilities to identify the bus stop. Bus stop sign poles can be installed in pavement or turf grass. BCDCOG recommends that bus stop sign posts be buried below grade a minimum of 2 feet, but signs can be surface mounted as needed.

Roles and Responsibilities

Role	Responsibilities and Considerations
BCDCOG/CARTA Staff	Provide, install, and maintain a bus stop sign at every bus stop
Other Agency Staff	 Coordinate with CARTA for pole placement and installation in the public right-of-way, as outlined in Chapter 6 – Bus Stop Modifications
Developer	 Coordinate with CARTA for pole placement and installation in the private right-of-way, as outlined in Chapter 6 – Bus Stop Modifications

Relevant Appendices

Appendix D – Bus Stop Accessibility and ADA Standards





LIGHTING

Adequate lighting is important for passenger comfort and security, as well as to improve the visibility of waiting passengers to approaching bus drivers and other oncoming traffic.

Where They're Required

Transit Center	Transfer Stop	Park & Ride	LCRT Station	High Activity Stop	Standard Stop
Required	Required	Required	TBD	Required	Preferred

Guidance

Almost all bus stops are served after dark or during inclement weather and should ideally be located to take advantage of existing street lighting or other outside facility lighting. If that is not possible, lighting should be installed at the stop, either via mounted lights or within shelters.

When possible, efforts should be made to reduce the presence of shadows and dark enclosures in and around the bus stop

Once bus stop lighting is installed, it is important to ensure that all bus stop lights work. Members of the public may report damaged lighting and unsafe waiting conditions to CARTA.

Figure 5-5 Examples of Bus Stop Lighting (Charleston, SC and North Charleston, SC)







 $Solar \ lights \ and \ shelter \ lights \ installed \ at \ CARTA \ stops.$



Roles and Responsibilities

Role	Responsibilities and Considerations
BCDCOG/CARTA Staff	 Fund, install, and maintain integrated bus shelter lighting and sign-mounted solar power lights at bus stops
Other Agency Staff	 Install and maintain overhead street lamps at bus stops Coordinate with CARTA for placement and installation, as outlined in Chapter 6 – Bus Stop Modifications
Developer	 Install and maintain adjacent lighting at bus stops Coordinate with CARTA for placement and installation, as outlined in Chapter 6 – Bus Stop Modifications

Relevant Appendices

Appendix E – Solar Lighting Specifications





REAL-TIME INFORMATION

Real-time information (RTI) shows riders when a bus will reach a given stop, based on the actual vehicle's location. RTI enables riders to spend less time waiting for the bus and anticipate arrival times more accurately—even when a bus is delayed. Furthermore, when the underlying RTI data is open source, third-party developers can integrate it into websites and smartphone apps.

RTI can be available at bus stops in the form of digital signage (Figure 5-6). This is especially useful for riders who do not own a smartphone. However, riders who can access RTI through a smartphone app will nonetheless find it easier to check available options on a larger screen.

Real-Time Information Displays are Currently Being Expanded

Real-time information displays are not currently installed at any CARTA stops, but the agency is in the process of deploying the boards at select high-ridership locations.

Figure 5-6 Real-Time Arrival Information Board mounted to CARTA Bus Stop



Where They're Required

Transit Center	Transfer Stop	Park & Ride	LCRT Station	High Activity Stop	Standard Stop
Required	Required	Preferred	TBD	Required	Optional



Roles and Responsibilities

Role	Responsibilities and Considerations
BCDCOG/CARTA Staff	Fund, install, and maintain real-time information displays at bus stops
Other Agency Staff	 Municipal planners approve shelters [where appropriate. See Page 6-10 (on Encroachment Permits, Private Property Use Agreements, and Municipal Review Committees for additional information on municipal review committees.]

Relevant Appendices

Appendix D –Digital Sign Specifications





ENHANCED PASSENGER INFORMATION

Enhanced passenger information at stops includes schedules, system and route maps, and local area maps. These are important because:

- Schedule information at bus stops helps reduce some of the uncertainty associated with taking the bus.
- Transit system maps can assist passengers in determining the best routing for their trip—including identifying transfer locations. System maps can also act as low-cost advertising and help potential customers understand how they can use transit services.
- Local area maps provide neighborhood context for transit riders unfamiliar with a given location and can alert regular users to previously overlooked destinations and transfer opportunities.

Community Input: More Passenger Information at Key Stops

Community input has revealed a preference for more system information, particularly at stops near major activity centers.

Where They're Required

Transit Center	Transfer Stop	Park & Ride	LCRT Station	High Activity Stop	Standard Stop
Required	Required	Required	TBD	Required	Preferred

Guidance

This section provides guidance on: (1) schedule information, (2) system and route maps, and (3) local area maps and information.

Schedule Information

CARTA should provide relevant route schedules at select bus stops. In the case of schedule changes, CARTA will place rider notices at the affected bus stops. Schedule information may be posted in bus shelters at transfer locations and at stops where it is likely that new, visiting, or occasional passengers are likely to interact with the transit network.



System and Route Maps

Most high ridership stops, especially stops that are major transfer locations, should have some form of a transit system map. CARTA will provide system-wide or route-specific maps at selected bus stops depending on the services available at a given stop. Maps should be prioritized at stops with high volumes of transfers and where new, visiting, or occasional passengers are likely to interact with the transit network.

Figure 5-7 Transit System Maps Installed at Bus Stops (Charleston, SC)



Local Area Maps and Information

Local area maps often highlight nearby transportation services, such as train stations, and other bus stops. Local area maps may also highlight tourist destinations, government offices, or information centers. Local governments may post area maps and information in bus shelters at transfer locations and at stops where it is likely that new, visiting, or occasional passengers are likely to interact with the transit network. Maps should be prioritized at stops with high volumes of transfers and where new, visiting, or occasional passengers are likely to interact with the transit network.

Roles and Responsibilities

Role	Responsibilities and Considerations
BCDCOG/CARTA Staff	 Fund, install, and maintain printed bus schedules and system and route maps at bus stops
	 Fund, install, and maintain print local area maps and information at bus stops Coordinate with CARTA for placement and installation, as outlined in Chapter 6 – Bus Stop Modifications





Other Agency Staff

TRASH CANS

Trash receptacles provide a convenience for waiting riders and help to reduce the amount of trash left on buses and on the street.

Where They're Required

Transit Center	Transfer Stop	Park & Ride	LCRT Station	High Activity Stop	Standard Stop
Required	Required	Required	TBD	Required	Preferred

Guidance

Trash cans should be within easy reach of the bus stop waiting area but must not block accessible paths, landing pads, bus door opening zones, shelters, or posted information. Trash cans should be secured to the ground to prevent accidental tipping or unauthorized movement. Trash cans on the ground typically require a 2' by 2' footprint.

Trash receptacle design should be consistent with the design of the other bus stop amenities. There are multiple types of trash cans in use across bus stops in the region. CARTA installs two types of receptacles: landscape trash receptacles, which are attached to signposts, and shelter trash receptacles. The Town of Mount Pleasant and the City of Charleston use streetscape trash cans to service bus stops.

Figure 5-8 Trash Can at a CARTA Bus Stop



Roles and Responsibilities

Role	Responsibilities and Considerations
BCDCOG/CARTA Staff	 Fund and install CARTA Standard Trash Receptacles at bus stops Maintain CARTA-installed trash receptacles at appropriate intervals to ensure bus stops remain comfortable for those waiting for the bus





- May fund and install municipal or custom trash receptacles at bus stops
- Maintain municipal or custom trash receptacles at appropriate intervals to ensure bus stops remain comfortable for those waiting for the bus
- Coordinate with CARTA for placement and installation, as outlined in Chapter 6 Bus Stop Modifications

Relevant Appendices

Appendix E – Trash Receptacle Specifications





BENCHES AND SEATING

Providing seating at bus stops significantly enhances the experience of waiting for a bus. Benches are the most typical type of seating, but alternatives such as low walls, leaning rails or bollards can also be used. Seating also presents an opportunity to integrate art or advertising into bus stop design.

Where They're Required

Transit Center	Transfer Stop	Park & Ride	LCRT Station	High Activity Stop	Standard Stop
Required	Required	Required	TBD	Required	Preferred

Guidance

All benches and leaning rails installed by CARTA or local governments must meet ADA requirements. Benches must not block accessible paths and landing pads, bus door opening zones, shelters or posted information.

Benches should provide a level of comfort appropriate for the typical wait and constructed of materials that will not be excessively hot in direct sunlight. Seating exposed to the elements can sometimes be placed under trees or near buildings to provide shade. Seating should be secured to a poured foundation and incorporated within shelters when possible. The standard depth for poured concrete or asphalt foundations beneath benches is 4".

CARTA encourages local governments and private entities to install benches at bus stops to increase passenger comfort, especially at stops with long wait times and at stops frequented by older adults, people with disabilities, and children.

Figure 5-9 CARTA-Approved Bus Stop Benches in the Charleston region









Figure 5-10 CARTA-Approved Leaning Rail Design(Source: BASCO)



Roles and Responsibilities

Role	Responsibilities and Considerations
BCDCOG/CARTA Staff	 Fund and install only CARTA Standard Benches attached to bus shelters Maintain all bus stop seating
Other Agency Staff	 May fund and install municipal or custom seating at bus stops Coordinate with CARTA for placement and installation of bus stop seating, as outlined in Chapter 6 – Bus Stop Modifications

Relevant Appendices

Appendix E – Bench Specifications and Leaning Rail Specifications





SHELTERS AND SHADE

Bus shelters protect transit riders from the elements, provide seating for waiting passengers, and help to identify stop locations. Aside from buses, they are one of the most visible elements of a transit system. As such, attractive and well-designed shelters can help enhance public perceptions of transit and function as advertisements for available services. Similar to benches, shelters also present an opportunity to integrate art or advertising into bus stop design.

Where They're Required

Transit Center	Transfer Stop	Park & Ride	LCRT Station	High Activity Stop	Standard Stop
Required	Preferred	Required	TBD	Preferred	Preferred

Guidance

Shelters

A number of different shelters are currently in use in the BCDCOG region, including the CARTA standard shelter and standard shelters unique to municipalities. Shelter specifications are not consistent across the system due to various municipal and historic district regulations. Appendix E – Shelter Specifications describes the specific requirements and specifications related to shelters in the historic district of Charleston and all relevant municipalities.

Figure 5-11 Standard CARTA Shelter



CARTA pays for the baseline costs of its approved shelter described in Appendix E – Shelter Specifications. All costs above the baseline costs of the approved shelter design must be borne by the entity requesting or requiring the shelter.

Additionally, all shelter guidelines discussed in Appendix E exist in addition to ADA guidelines. Shelters must not block accessible paths and landing pads, bus door opening zones, shelters or posted information. All shelters must meet Federal ADA requirements. A clear path to access the shelter, minimum 3' wide, must be available to provide access for pedestrian and people using mobility devices.



All proposed shelter locations must be evaluated by CARTA to ensure installation feasibility and accessibility, for each shelter type requires different minimum site envelopes. All shelters must be constructed to be durable and easy to maintain. Shelters must be built on and secured to a reinforced concrete foundation; CARTA requires that the poured foundation for its standard shelter be 8" deep reinforced concrete. Poured foundations for historic shelters must be 12" deep reinforced concrete. Poured foundations for custom shelters must be 4" deep with an 18" edge around the perimeter, and they must also include a "turn down" edge and 4 12" x 30" depth footers of reinforced concrete. Bus shelters should provide a clear line of sight to approaching buses and ensure that waiting passengers are visible to bus operators and other street users.

Shade

Amenities that offer shade from the sun but not shelter include building overhangs, awnings, and trees.
Addition shade options include cantilever shade structures like "shade sails" which provide shade over areas that require unobstructed spaces.
CARTA does not currently fund, install or maintain shade structures other than the CARTA standard shelter.
Local governments or private entities interested in providing alternative shade structures must coordinate with CARTA staff to evaluate implementation and feasibility.

Figure 5-12 Shade Sails at Avondale Park & Ride (Avondale, Arizona)



Figure 5-13 Building Overhang used for Shade at North Charleston Super Stop)





Roles and Responsibilities

Role	Responsibilities and Considerations
Community	 Members of the public may report damaged shelters to CARTA. Residents, businesses, property owners, and civic groups may take an active role in keeping shelters clean through the Adopt-A-Stop Program. Members of the public may request a shelter at a stop.
BCDCOG/CARTA Staff	 Fund and install CARTA standard shelters at locations chosen using the Shelter Scoring Criteria described in Chapter 8 – Implementation. If shelter is being installed by a local government, a developer or in private right-ofway, coordinate with the relevant parties for installation as outlined in Chapter 6 – Bus Stop Modifications Maintain all shelters within the bus stop network
Other Agency Staff	 Fund and install upgrade shelters Coordinate with CARTA for their installation as outlined in Chapter 6 – Bus Stop Modifications
Developer	 Fund and install CARTA approved and upgraded shelters Coordinate with CARTA for their installation as outlined in Chapter 6 – Bus Stop Modifications

Relevant Appendices

Appendix E – Shelter Specifications





BICYCLE RACKS

Bicycle racks help to provide an additional way for passengers to access bus service. At most bus stops in the BCDCOG region, outdoor unsheltered bike racks are an appropriate solution for short-term bike parking. Short-term bike parking serves those who leave their bicycles for relatively short periods of time, typically for shopping or errands, eating or recreation. Unsheltered bicycle racks provide a high level of convenience by being readily visible and moderate level of security.

Where They're Required

Transit Center	Transfer Stop	Park & Ride	LCRT Station	High Activity Stop	Standard Stop
Preferred	Preferred	Required	TBD	Preferred	Optional

Guidance

Unsheltered bike racks are a common and affordable way to provide short-term parking. While there is a large range of bike storage solutions, "inverted-u" racks with a square tube are CARTA's approved design for outdoor, unsheltered bike racks at bus stations. "Inverted-u" designs make for easy bike parking by giving bikes full support and multiple locking points for a u-style bike lock, in accordance with the guidelines of the Association of Pedestrian and Bicycle Professionals.

Figure 5-14 Square Tube Bicycle Racks at Bus Stop (North Charleston, SC)



Specifications related to the CARTA approved bicycle rack are available in Appendix E. Bicycle racks at bus stops may be installed and maintained by CARTA, local governments or private entities. SCDOT does not install or maintain bike racks at transit stops. Both CARTA and the City of Charleston use square tube "inverted-u" racks as their standard bike rack.



Bicycle racks should be within easy reach of the bus stop waiting area but must not block accessible paths and landing pads, bus door opening zones, shelters or posted information. They should be sited in areas with adequate lighting to discourage theft.

Bicycle racks should be affixed to a paved surface. For CARTA, the standard depth for poured concrete or asphalt bicycle rack foundations is 4". If multiple bicycle racks are installed, they must be placed at least 3 feet apart to allow convenient access. Where multiple rows of racks are installed to form a "bicycle parking lot," there should be 4 feet between each row, measured from tire to tire.

Roles and Responsibilities

Role	Responsibilities and Considerations
BCDCOG/CARTA Staff	 Fund and install CARTA standard bike racks at high need locations If a bike rack is being installed by a local government, a developer, or by CARTA in private right-of-way, coordinate with the relevant parties for installation as outlined in Chapter 6 – Bus Stop Modifications Maintain CARTA-installed racks within the bus stop network
Other Agency Staff	 Fund and install municipal bike racks Coordinate with CARTA for their installation as outlined in Chapter 6 – Bus Stop Modifications
Developer	 Fund and install bike racks Coordinate with CARTA for their installation as outlined in Chapter 6 – Bus Stop Modifications

Relevant Appendices

Appendix E – Standard Bike Rack Specifications





FARE MACHINES

Fare machines, also known as ticket vending machines (TVMs) are secure electronic kiosks that allow passengers to purchase single fares and passes. The installation of fare payment/purchase equipment at bus stops can improve customer convenience and service reliability by reducing on-board cash transactions and bus stop dwell times.

Where They're Required

Transit Center	Transfer Stop	Park & Ride	LCRT Station	High Activity Stop	Standard Stop
Optional	Optional	Optional	TBD	Optional	Optional

Guidance


There are currently no fare machines at transit stops within the BCDCOG region. To be effective, fare payment equipment should be located in close proximity to the bus boarding areas and instructional signage must be provided. Fare machines must not block accessible paths and landing pads, bus door opening zones, shelters, or posted information.

Fare machines must incorporate braille or other tactile labels for buttons and keys and audible instructions for how to use the machine. Operable parts of fare machines must be placed at a height between 34 and 48 inches to accommodate passengers using mobility devices.

Off-board fare payment vending machines typically require a 10' by 10' footprint for two machines and should be semi-enclosed for protection from the elements. Additionally, fare payment equipment requires both power and communication connections as well as video surveillance. It is increasingly feasible to have these machines be solar-powered with wireless communications.



Figure 5-15 Off-Board Payment Equipment (New York, NY)





Roles and Responsibilities

Role

Responsibilities and Considerations



- Fund, install, and maintain fare machines at select transit stops
- Coordinate with utility providers for electric and internet connections
- Coordinate with public or private partners for equipment installation as outlined in Chapter 6 – Bus Stop Modifications



Bus Stop Guidelines Bus Stop Amenities



ELECTRIC BUS CHARGERS

As many transit fleets convert to electric vehicles, agencies increasingly have the need to install on-street chargers to charge electric buses during layover periods. After receiving several discretionary grants and matching funds from BCDCOG, CARTA has a CIP in place to replace its fixed route transit bus fleet with battery electric buses and will have 28 in service by the end of 2022. CARTA is developing an Electric Bus Master Plan to identify charging infrastructure needs and placement. CARTA's Shipwatch Square transit center in North Charleston is planned to have overhead bus chargers.

The overhead chargers require an adjacent power cabinet that transforms the power, as

well as the charge pole, a roughly 17' high structure that brings the power to the electrical port in the roof of the vehicle. Overhead chargers are suitable in layover locations where agencies store vehicles in between runs (this includes transit centers and Park & Rides), and they typically require a 5' by 5' area on the sidewalk for the power cabinet and a 3' by 3' area on the sidewalk for mounting the charge pole.



Figure 5-16 Example Overhead Charger Built by ABB

The power cabinet is in the background to the left of the vehicle.



Bus Stop Guidelines **Bus Stop Amenities**



SAFETY AND SECURITY ELEMENTS

In addition to lighting, elements video surveillance can contribute to making bus stops feel more safe and secure.

Where They're Required

Transit Center	Transfer Stop	Park & Ride	LCRT Station	High Activity Stop	Standard Stop
Required	Optional	Required	TBD	Optional	Optional

Guidance

A key consideration for implementing video surveillance at stops is the supporting infrastructure, which would require at least a power source. Consideration also should be given to connectivity to monitoring systems. Alternatively, the use of CCTV by businesses proximate to bus stops or shelters should be considered.

The use of communication systems at bus stops may enhance security. If cell phones are prevalent in a system, then a security program advising whom to call to report suspicious activity or actual criminal events could benefit passengers. Additionally, improving stops design to avoid blind spots and improve visibility can also help make waiting for the bus feel safer.



6 BUS STOP MODIFICATIONS

This chapter explains how bus stop modifications take place. It focuses on <u>when</u> modifications typically occur, and <u>what</u> the process is.

CARTA attempts to locate bus stops where they will be most convenient, accessible, and safe. Nonetheless, sometimes changes are necessary.

Bus stop modifications may originate through a CARTA analysis of local conditions using the guidelines in this section, or by request from elected officials, community organizations, transit riders, or property owners.

Changing a bus stop can be a complex process that involves access, safety, and operational efficiency. It also requires analysis and coordination among stakeholders. Ultimately, factors related to access, safety, and security for people who use the street may take priority and override the concerns of property owners when determining transit stop locations.

The modifications listed in this chapter include: (1) modifying amenities at an existing bus stop, (2) adding bus stops, (3) relocating bus stops, (4) removing bus stops, and (5) modifications during construction. This chapter also covers different types of encroachment permits involved in bus stop modifications.

CARTA Is Here to Help

CARTA receives requests year-round and implements modifications to bus stops on an as-needed and approved basis.

To make a bus stop-related request for CARTA, email Transit Planning at <u>belenv@bcdcog.com</u> or call BCDCOG at (843) 529-0400.



MODIFYING AMENITIES AT AN EXISTING BUS STOP

ADD, REMOVE, MOVE, OR OTHERWISE CHANGE AMENITIES—SUCH AS SEATING, LIGHTING, OR A SHELTER—AT A BUS STOP THAT ALREADY EXISTS.

When Might this Happen?

- A member of the public or a property developer requests a modification to amenities at an existing bus stop. Any member of the public can make such a request.
- CARTA determines through a planning effort that modifying amenities at existing bus stops is desired.
- SCDOT or a local municipality or county requests a modification to amenities at an existing bus stop based on state or local planning efforts, or as part of a roadway project.

What's the Process?

Step	Community	BCDCOG/ CARTA Staff	Other Agency Staff	Developers
Send a request for modifications to amenities at an existing bus stop (or stops). The request can come from a community member, property developer, municipality, county, SCDOT, or CARTA.	✓	✓	✓	✓
Use the Bus Stop Amenities Scoring process (see Chapter 8) to determine whether it is appropriate to make the requested modifications.		✓		
If the modification request is approved, CARTA staff will manage implementation.		✓		



ADDING BUS STOPS

ADD A NEW BUS STOP TO AN EXISTING BUS ROUTE.

Today, CARTA bus stops are generally spaced at appropriate distances to balance access and efficiency. While it is neither feasible nor efficient for every origin and destination point in the transit network to have a bus stop directly in front of it, there are instances where CARTA might consider adding a new stop to a bus route.

When Might this Happen?

- A member of the public or a property developer requests a modification to amenities at an existing bus stop. Any member of the public can make such a request.
- CARTA determines through a planning effort that modifying amenities at existing bus stops is desired.
- SCDOT or a local municipality or county requests a modification to amenities at an existing bus stop based on state or local planning efforts, or as part of a roadway project.

What's the Process?

Step	Community	BCDCOG/ CARTA Staff	Other Agency Staff	Developers
Send a request for bus stop addition. The request can come from a community member, property developer, municipality, county, SCDOT, or CARTA.	✓	✓	✓	✓
Evaluate a potential new location for an existing stop based on access, safety, and operational efficiency factors (see below call out box and Chapter 2 – Bus Stop Placement)		✓		
If the addition request is approved, CARTA staff will manage implementation.		✓		



All new stops must improve the transit network as a whole by strategically improving access to bus routes while maintaining operational efficiencies that enable passengers to reach their destinations quickly and reliably.

New Bus Stops: What Does CARTA Take into Account?

CARTA considers the following factors related to access, safety, and operational efficiency, when evaluating proposed new bus stop locations.

ACCESS

- Transit need, defined by demographics, socioeconomics, and other criteria;
- Access to (and at) the proposed stop in compliance with the Americans with Disabilities Act (ADA), including the boarding and alighting area, sidewalks, curb ramps, and pedestrian crossings;
- Equity, as defined and measured by Title VI of the Civil Rights Act of 1964;
- Amenities, including the feasibility of installing seating or a shelter;
- Block lengths, street connectivity, presence of controlled pedestrian crossings, and topography around the proposed stop;
- Curb space uses (i.e. loading, parking) and available curb space for buses to dwell.

SAFETY

- Lighting, visibility, and protection from vehicle traffic for waiting passengers;
- Presence of controlled pedestrian crossings;
- Ease of bus movement in and out of the proposed stop;
- Volumes and movements of traffic other than transit.

OPERATIONAL EFFICIENCY

- Routes that would serve the proposed stop, including their service type (Fixed, Commuter, DASH, Neighborhood Circulator) and their frequency of service;
- Land uses surrounding the proposed stop and their suitability for transit service;
- Spacing between adjacent stops and compliance with the Bus Stop Spacing Guidelines (See Chapter 2 - Bus Stop Placement)
- Travel time and dwell time effects on bus operations and passengers' trips;
- Potential ridership, primarily in the form of passengers who currently do not have adequate access to the transit network.



RELOCATING BUS STOPS

MOVE THE LOCATION OF AN EXISTING BUS STOP.

Most CARTA stops are located within the public right-of-way on public property. CARTA strives to provide safe, efficient, reliable transportation to as many people as possible. The relocation of a bus stop is a complex and costly process that involves a variety of safety and operational considerations, requiring input and cooperation from internal and external stakeholders. Relocating a bus stop is a decision that should not be made lightly.

When Might this Happen?

- CARTA determines that there is a major safety concern at an existing bus stop that is best resolved through relocation (based on the factors listed under "Safety" on the previous page.)
- CARTA determines through a planning effort that there is an opportunity to improve the safety, accessibility, or operational efficiency of a bus stop or route by relocating an existing bus stop.
- SCDOT or a local municipality or county requests the relocation of an existing bus stop based on state or local planning efforts, or as part of a roadway project.
- A property developer requests the relocation of an existing bus stop to provide more convenient access to residents, visitors or employees.

What's the Process?

Step	Community	BCDCOG/ CARTA Staff	Other Agency Staff	Developers
Send a request for relocating an existing bus stop (or stops). The request can come from a community member, property developer, municipality, county, SCDOT, or CARTA.	✓	✓	✓	✓
Evaluate a potential new location for an existing stop based on access, safety, and operational efficiency factors.		✓		
If relocation request is approved, CARTA will coordinate.		✓		



REMOVING BUS STOPS

REMOVE A SINGLE BUS STOP OR SEVERAL BUS STOPS ON A STREET SEGMENT OR ROUTE.

When Might this Happen?

- CARTA determines through a planning effort that one or several bus stops should be removed or consolidated to increase the operational efficiency of a bus route.
- CARTA permanently discontinues a bus service.

What's the Process?

Step	Community	BCDCOG/ CARTA Staff	Other Agency Staff	Developers
Analyze the stop or stops for safety, accessibility, transfer points, trip generators, ridership, and spacing guidelines (see Chapter 2- Bus Stop Placement)		✓		
Post a rider notice to notify transit users and the surrounding community of the proposed stop removal 15 days before stop is removed. See figure on next page for an example rider notice.		✓		
Remove bus stop.		/		



Bus Stop Guidelines Bus Stop Modifications

Figure 6-1 Example Rider Notice at Modified Bus Stop

1



ATTENTION CARTA CUSTOMERS

BUS STOP RELOCATION-EFFECTIVE 02/05/21 #840 St. Andrews Blvd/Sycamore Ave.

Bus Stop #840 will be moved several feet down across Sycamore Ave.

View map below for details.



Visit RideCarta.com for more info or please call customer service -- 724-7420 Menu option 1

Stop Removal or Relocation: What Does CARTA Take into Account?

CARTA considers the following factors related to access, safety, location, ridership and trip generation when evaluating removing or relocating bus stops:

SAFETY/ACCESSIBILITY

It is vitally important that passengers only access the bus network where it is safe to do so. Because street infrastructure is the responsibility of the state, county, and/or local jurisdictions' departments of transportation, CARTA can make only minor accessibility improvements at bus stops. Bus stops without a safe waiting area, sidewalks, crosswalks, or lighting may be relocated to safer and more accessible locations.

For example, a stop on St. Andrews Boulevard at Sycamore Avenue was shifted from near-side to far-side to be located adjacent to a crosswalk that allows riders to more safely cross St. Andrews Boulevard (Figure 6-2 shows the stop before it was relocated. The crosswalk is visible in the left of the image).



CIRCLET

Figure 6-2 Stop at St Andrews Blvd / Sycamore Ave Before Relocating for Safety and Access Reasons

TRANSFER POINTS

For the transit network to operate efficiently and effectively, passengers must be able to connect between services. Bus stops should be maintained at locations where passengers can connect to Tri-County Link and other transit providers. Bus stops may be retained at transfer points even if they do not meet spacing guidelines.

RIDERSHIP

Because CARTA has limited resources it is sometimes necessary to discontinue service to bus stops that are used by only a small number of passengers. Stops with less than five boardings and alightings per day may be considered for removal if it is not needed to meet the Bus Stop Spacing Guidelines in Chapter 2.

A bus stop with more than 100 boardings and alightings per day is a useful stop that should be retained. However, even stops that have more than 100 passengers a day may be removed when they are close to another stop, adjacent to a stop that functions as a transfer point, or adjacent to a stop with greater capacity for waiting passengers or amenities such as a bus shelter.

TRIP GENERATORS AND SPECIAL CONSIDERATIONS

Many origins and destinations in the transit network are very important to serve as directly as possible. Before removing a stop, consideration is given to nearby schools and universities, healthcare facilities, services and dense housing for people with disabilities and older adults, large employers, community centers, and other major points of interest. Bus stops near some trip generators may be retained even if they do not meet spacing quidelines.



MODIFICATIONS DURING CONSTRUCTION

Construction and maintenance near bus stops, whether related to public infrastructure or private development, is inevitable. It is vital that state and local government agencies and private developers coordinate with CARTA to ensure that passengers can safely access the transit network during periods of construction or maintenance.

Requirements for construction and maintenance near bus stops:

- In accordance with SCDOT Complete Streets regulations, work zone traffic control plans must address all modes of travel that are currently accommodated within the limits of the construction project. This may require appropriate design features to adequately maintain existing accommodations during construction.¹
- Traffic control devices, including variable message signs, must not interfere with accessible paths to bus stops. If a traffic control device must block access to a bus stop, then an accessible temporary bus stop must be established during construction.
- Where an alternative route to an existing bus stop cannot be provided, work zone traffic control plans² must include a temporary bus stop. Temporary bus stops must be accessible to passengers with disabilities, with accessible boarding and alighting and waiting areas, and signage and notice must be provided to passengers.
 - A temporary bus stop should be signed by posting a temporary bus stop sign provided by CARTA
 - Local government agencies and private developers may mount a temporary bus stop sign on a temporary support they provide during construction.

Guidelines for construction and maintenance near bus stops:

- CARTA should be involved in the planning of traffic control during construction.
 CARTA seeks to minimize delay for passengers when creating detours, but street closures are not within its jurisdiction.
- Pedestrian routes during construction should be located on the same side of the street as the construction activity to reduce pedestrian crossings.

² Detailed here: https://www.scdot.org/inside/pdfs/WZTCM/Work_Zone_Traffic_Control_Manual.pdf



¹ Source: SCDOT http://info2.scdot.org/SCDOTPress/PublishingImages/DD%2028%20Complete%20Streets.pdf

ENCROACHMENT PERMITS, PRIVATE PROPERTY USE AGREEMENTS, AND MUNICIPAL REVIEW COMMITTEES

If a bus stop is approved to be moved or added according to the above guidelines, CARTA may have to obtain an encroachment permit, private property use agreement, and/or approval by municipal review. A bus stop modification may be subject to one or more of the following requirements. CARTA is available to assist with directing any relevant parties to the correct and relevant permitting websites described below:

Private Property Use Agreement

If a change will impact private property—e.g., a bus stop landing pad and shelter will encroach onto the land of a privately owned commercial site—CARTA will seek an Agreement with the property owner to either own or lease the land that the bus stop will occupy. CARTA, the property owner, the engineering firm CARTA hires to design and build the bus stop, and the municipality where the change is taking place will work together to obtain a permit to make the change.

If a change will impact public property, CARTA must obtain permits from the affected agency or municipality. All possible agencies and municipalities are listed below:

SCDOT Encroachment Permit

As of 2021, approximately three-quarters of CARTA bus stops are located on state roads. In the event that a stop is added or moved on a SCDOT road, and the stop involves a major capital improvement, CARTA must obtain an Encroachment Permit from SCDOT. The Encroachment Permit form and drawings are submitted for review to SCDOT, which reviews the submission for safety concerns, site visibility issues and traffic controls. Following rounds of review and changes, SCDOT will issue an Encroachment Permit. Guidelines and checklists for obtaining an Encroachment Permit from SCDOT are available online at https://www.scdot.org/business/permits.aspx. SCDOT maintains a "Street Finder" to help determine if a road is under municipal or SCDOT jurisdiction: https://ris.scdot.org/RoadwayInformationStreetFinder.aspx.

County of Charleston Encroachment Permit

Most CARTA bus stops are located in Charleston County. Where bus stops are sited to encroach on Charleston County public property, an encroachment permit is needed. Following rounds of reviews and changes to an application for an encroachment permit, the Charleston County Department of Public Works will issue an encroachment permit.



Application and instructions for an encroachment permit in Charleston County are available online: https://www.charlestoncounty.org/departments/public-works/index.php

City of Charleston Design Review Committee

As of 2021, approximately 375 of CARTA's stops are located in the City of Charleston (see Figure 6-3 and Figure). The Design Review Committee (DRC) is special to the City of Charleston. DRC has approved the new and historical shelter design used at CARTA bus stops (see Appendix E – Shelter Specifications) and is tasked with approving any major elements of a bus stop improvement located south of Line Street (the historic district) within the City of Charleston. Following rounds of review and changes, DRC will issue a final approval. DRC processes and procedures are available online: <a href="https://www.charleston-sc.gov/DocumentCenter/View/1336/DRC-process-and-application-form?bidld="https://www.charleston-sc.gov/DocumentCenter/View/1336/DRC-process-and-application-form?bidld="https://www.charleston-sc.gov/DocumentCenter/View/1336/DRC-process-and-application-form?bidld="https://www.charleston-sc.gov/DocumentCenter/View/1336/DRC-process-and-application-form?bidld="https://www.charleston-sc.gov/DocumentCenter/View/1336/DRC-process-and-application-form?bidld="https://www.charleston-sc.gov/DocumentCenter/View/1336/DRC-process-and-application-form?bidld="https://www.charleston-sc.gov/DocumentCenter/View/1336/DRC-process-and-application-form?bidld="https://www.charleston-sc.gov/DocumentCenter/View/1336/DRC-process-and-application-form?bidld="https://www.charleston-sc.gov/DocumentCenter/View/1336/DRC-process-and-application-form?bidld="https://www.charleston-sc.gov/DocumentCenter/View/1336/DRC-process-and-application-form?bidld="https://www.charleston-sc.gov/DocumentCenter/View/1336/DRC-process-and-application-form?bidld="https://www.charleston-sc.gov/DocumentCenter/View/1336/DRC-process-and-application-form?bidld="https://www.charleston-sc.gov/DocumentCenter/View/1336/DRC-process-and-application-form?bidld="https://www.charleston-sc.gov/DocumentCenter/View/1336/DRC-process-and-application-form?bidld="https://www.charleston-sc.gov/DocumentCenter/View/1336/DRC-process-and-application-form?bidld="https://www.charleston-

Town of Mt. Pleasant Design Review Team

As of 2021, approximately 85 of CARTA's stops are located in Mt. Pleasant (see Figure 6-3 and Figure). Mt. Pleasant's Design Review Team (DRT) is charged with reviewing CARTA's bus stop site plans. DRT is tasked with approving any site plans for modified bus stops. Following rounds of review and changes, DRT will issue a final approval. DRT processes and procedures are available online: http://www.tompsc.com/1170/Development-Review-Team.

Town of James Island Encroachment Permit

An application is required when any type of work is proposed within a Town of James Island right-of-way or easement. The Town of James Island Encroachment Permit application is available online: https://www.jamesislandsc.us/Data/Sites/1/media/public-works-forms/encroachment-permit-application.pdf

City of North Charleston Permit

As of 2021, approximately 345 of CARTA's stops are located in North Charleston (see Figure 6-3 and Figure 6-4). If a site plan is along a North Charleston street, CARTA must work with the City to obtain an encroachment permit. Following rounds of review and changes to CARTA's site plan, the City will issue an Encroachment Permit. City of North Charleston encroachment permit processes and procedures are available online: https://www.northcharleston.org/business/construction-and-development/permits/encroachment-permit/.



Bus Stop Guidelines Bus Stop Modifications

Figure 6-3 Bus Stops by Municipality

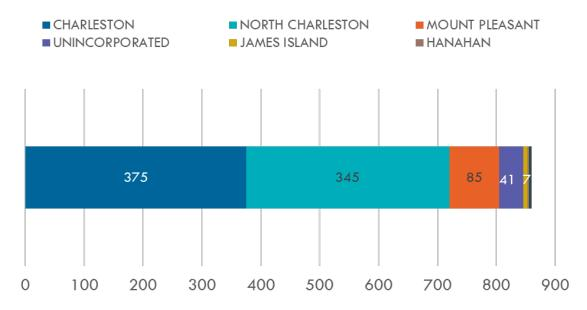
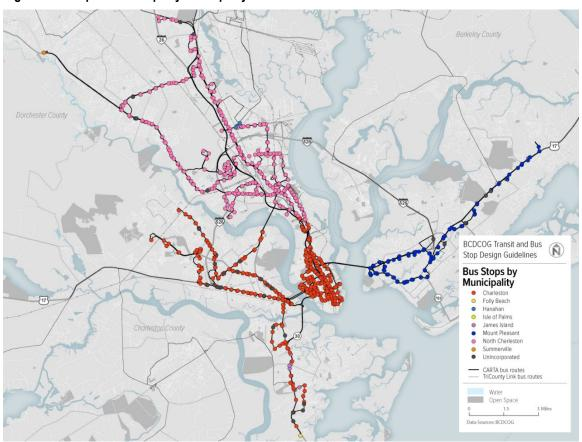


Figure 6-4 Map of Bus Stops by Municipality





7 OPERATIONAL CONSIDERATIONS

This section covers relevant technical and engineering considerations associated with transit operations: (1) vehicle dimensions, (2) turn radii, (3) visibility, (4) lane widths, and (5) coordination with other curb uses.

VEHICLE DIMENSIONS

Any space that will be served by a CARTA bus should consider the height, width, and length of vehicles to ensure safe accommodation. CARTA currently operates a fleet of standard transit buses in two sizes: 35 feet and 40 feet. CARTA has programmed 60' buses to come online in the future, and they will fit within the operational limitations described here. Most buses operated in CARTA's service area are 35' in length. Most buses are equipped with bicycle racks, front wheelchair ramps and a front-end kneeling feature that reduces step height for mobility-impaired patrons. CARTA owns and operates Tel-A-Ride, the regional paratransit service. At several bus stop locations, the curb space is shared by both standard transit buses and paratransit vehicles.

The most common lifts used on buses are conventional wheelchair lifts. Since the wheelchair lift may be at the front or rear door, bus stop designs need to allow for either possibility. The length of the ramp typically extends 2 to 3 feet from the edge of the bus for a standard height curb.

TURN RADII

Because transit vehicles make wide turns, properly designing or modifying the geometry of an intersection through corner radii, stop lines, and on-street parking helps minimize conflicts among buses, cars, bicycles, and pedestrians. Minimizing turning speeds is also critical to the safety of pedestrians, who are the most vulnerable street users.



Standards for turning radius can vary depending on the effective radius of each bus and other factors such as whether a bicycle lane or parking lane is available or if traffic volumes are so low as to allow transit vehicles to make full use of either or both of the departure or receiving lanes. Design considerations for designing turning radii include:

- Turning speeds should be limited to 15 miles per hour or less, with turn radii as small as is feasible.
- Since 30'-, 35'-, and 40' buses are used throughout the region, all future transit designs shall accommodate the AASHTO standard 40' city bus to accommodate fleet flexibility and future needs.
- Curb radii on dense urban grid streets where buses operate should be designed with a target radius of 20-30 feet.
- Parking may need to be restricted close to a street corner to achieve the required effective turn radii.
- A stop line on a receiving street may need to be relocated back from an intersection to achieve the required effective turn radii.
- Other modifications to striping at intersections may be made to achieve the required effective turn radii, including shifting through lanes.
- At intersections where buses turn, bus stops for the turning bus route should be located only on the far side of the intersection.



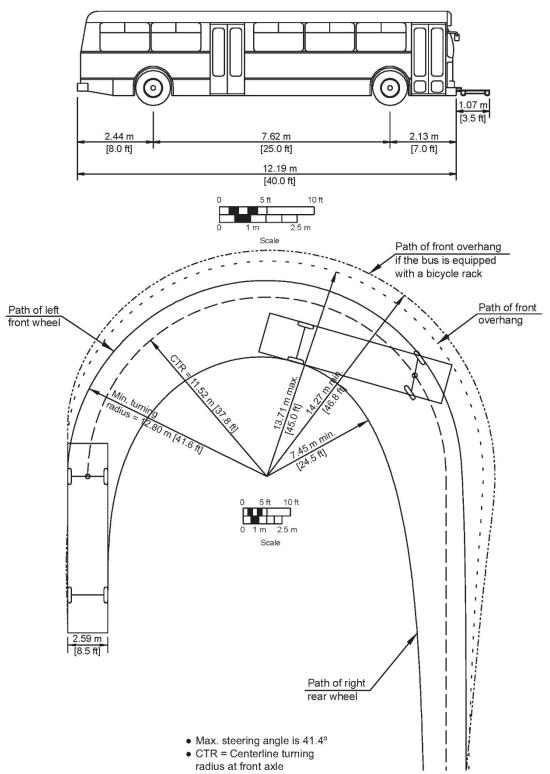


Figure 7-1 Standard 40-Foot Bus Dimensions and Curb Radii Dimensions (AASHTO, 2011)



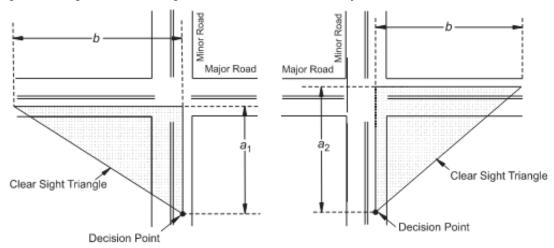
VISIBILITY

Bus operators need to see far enough ahead to assess developing situations and take actions appropriate for the conditions. This includes being able to see bus stops and waiting passengers adjacent to a roadway, approaching vehicles, crossing cyclists, and pedestrians. Short sight distances due to topography or curves can prevent traffic from stopping safely behind a stopped bus. Sight distance calculations for road design should follow the AASHTO requirements outlined in the Geometric Design Guide for Transit Facilities on Highways and Streets, or specific local jurisdiction requirements. Design considerations for appropriate sight distances include:

- When developing transit facilities, bus shelters and other sight-obscuring amenities such as trees should be located outside of the sight distance triangle of intersections and driveways. Professional judgment should be used to ensure that the shelters minimize visual obstructions between the approaching operator's view and the shelter location.
- Bus stops must not be placed over the crest of a hill or around a blind curve, nor located near a corner, curve, gully, traffic island, or intersection if the stop blocks sight lines for pedestrians and vehicle drivers.



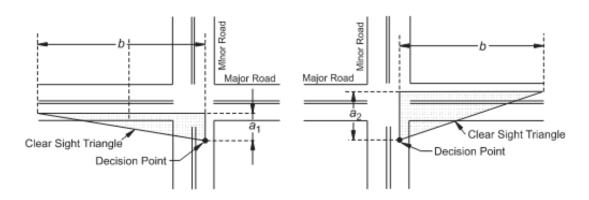
Figure 7-2 Sight Distance Triangles for Intersections and Driveways



Approaching Sight Triangle for Viewing Traffic Approaching the Minor Road from the Left Approaching Sight Triangle for Viewing Traffic Approaching the Minor Road from the Right

Approach Sight Triangles (Uncontrolled or Yield-Controlled)





Departure Sight Triangle for Viewing Traffic Approaching the Minor Road from the Left Departure Sight Triangle for Viewing Traffic Approaching the Minor Road from the Right

Departure Sight Triangles (Stop-Controlled)

– B –

Source: AASHTO A Policy on Geometric Design of Highways and Streets, Figure 9-15 Intersection Sight Triangles (2011). Variables:

- $a_1 \hspace{-0.05cm}:\hspace{-0.05cm} \text{Distance from the major road along the minor road}$
- a_2 : Distance of a_1 plus the width of the lanes departing from the intersection on the major road. This should also include the width of any median present on the major road unless the median is wide enough to permit a vehicle to stop before entering or crossing the roadway beyond the median
- b: Length of the leg of the sight triangle.

Note: The appropriate measurement of distances a_1 and a_2 for departure sight triangles depends on the placement of any marked stop line that may be present.



LANE WIDTHS

Bus travel lanes should be designed to ensure the safety of both the passenger on-board and the surrounding vehicles, bicycles and pedestrians. Street transit operations are best accommodated on streets with travel lanes that are a minimum of 10 feet, or 11 feet for center running travel lanes, but operations can still be possible on narrow streets such as those found throughout downtown Charleston. Narrower lanes can impede maneuverability, result in more difficult tuming movements for buses and/or a need for buses to encroach into the adjacent lane to complete a turn (known as lane splitting).

COORDINATION WITH OTHER CURB USES

Parking and Loading Zones

In many locations, on-street parking and/or loading zones may surround the bus stop and compete for available curb space. Since many bus stops need to be lengthened in order to meet modern accessibility standards, the impact to on-street parking can be somewhat offset by increasing the space between bus stops to the recommended 1000 feet. Alternatively, a curb extension (also known as a bulb-out) may also be developed in order to leave more on-street parking in place.

Driveways

Driveways and other curb cuts near bus stops can pose safety hazards for boarding and alighting passengers and transit vehicles. There are six principles that guide the siting of bus stops in relation to driveways, as described below:

- 1. Avoid restricting sight distances for exiting vehicles.
- 2. Avoid blocking a driveway that provides the only access to a property.
- 3. Avoid unloading passengers into driveways.
- 4. Stop on the far side of a driveway if there is adequate sidewalk length close to the intersection.
- 5. Allow for safe sight distances for exiting vehicles.
- 6. Where there are two driveways in a constrained location near an intersection and the best stop location is on the far side of the second driveway, a transit vehicle may block the second driveway.

There may be locations where it is not possible to meet all six principles for driveway arrangements to create or preserve equal access to the transit stop. Safety and accessibility are the most important considerations when siting stops around driveways and curb cuts.



8 IMPLEMENTATION

This chapter explains how to prioritize bus stop investments and provides an overview of cost estimates, and oversight and maintenance responsibilities.

The information in the preceding chapters provides guidance to ensure that bus stops will be designed for safety, comfort, and accessibility. It is equally important to have a program for ongoing improvement and maintenance of bus stops, so that these high-quality designs can be implemented. This chapter discusses these topics.

PRIORITIZING INVESTMENTS

While many bus stop improvements will occur because of roadway or development projects, some funding should be devoted to bus stop enhancements. For these projects, criteria to evaluate and prioritize investments is needed. This section includes a scoring rubrics for prioritizing bus stops for capital investment.

Bus Stop Capital Improvement Scoring Rubric

When considering a bus stop modification request, CARTA uses the following Basic Bus Stop Upgrade scoring rubric to determine whether further investment, usually in the form of additional amenities or relocation, is appropriate. CARTA will prioritize the highest scoring bus stops for capital investment.

Consideration should be given to implementing improvements at the same time for both halves of a bus stop pair, since most people need to make round trips. Exceptions to this rule might be made if one of the stops is already in relatively good condition (with only minor deficiencies) while the other is in poor condition.

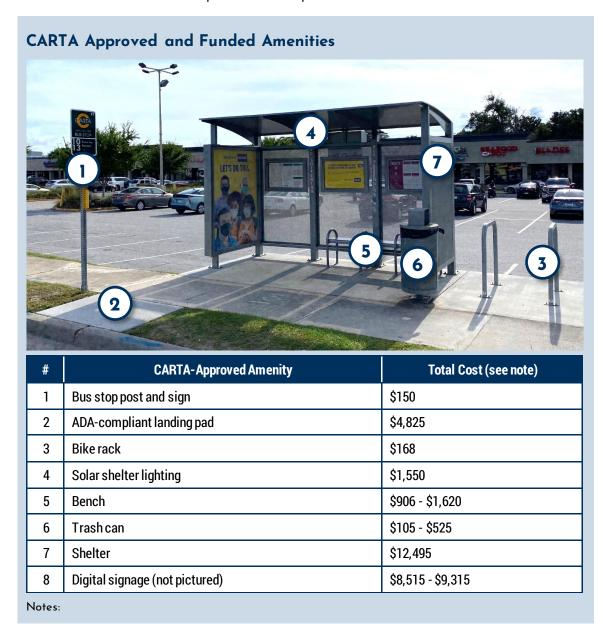


Criteria	Responsibility
Passenger Activity – Sum of weekday boardings and alightings	40 points if sum is greater than 5030 points if sum is between 25-50
Existing Conditions	 20 points if rated as 1 (Very Poor) 15 points if rated as 2 (Poor) 10 points if rated as 3 (Fair)
Zero-vehicle households and Environmental Justice Area	 10 points if zero-vehicle household population in the surrounding census block group is greater than CARTA service area average 10 points if stop is located in an Environmental Justice Area 20 points if both
Significant Transfer Point	■ 10 points
Near Medical Facility, Significant Civic Building or Educational Institution (1/4 mile)	■ 10 points
Part of corridor or neighborhood initiative to strengthen identity	■ 10 points



CARTA-APPROVED AND -FUNDED AMENITIES

CARTA's over 860 stops vary in terms of their ridership, existing condition, and level of service. These guidelines include the process for CARTA to prioritize capital improvements at stops. Importantly, they also describe the approved amenities for CARTA stops that the agency could fund for stops. The amenities and the baseline capital costs for each that CARTA could cover are summarized below. These amenities are described in detail in Chapter 5 Bus Stop Amenities.





Minimum amenities at all CARTA bus stops are a bus stop post, sign, and ADA compliant landing pad. If a municipality calls for additional amenities, CARTA would pay for the baseline cost of those amenities. Any additional costs due to upgraded or additional amenities, including variations in paint schemes, must be borne by the relevant municipality requesting that upgraded amenity. Developers would cover all costs of any new stop or stop improvements, including the installation.

The costs above for bus stop capital items do not include engineering or install fees. Those additional fees are below:

- Engineering fees ranging from \$10,000 to \$20,000 per shelter/bench
- Shelter installation at approximately \$6,500
- Bench installation at approximately \$1,500
- Digital signage installation at approximately \$750

LED signage installation at approximately \$1,100

Developers and local planners interested in coordinating with CARTA for bus stop improvements should refer to Chapter 6 – Bus Stop Modifications.

AMENITY INSTALLATION AND MAINTENANCE

The installation of amenities at bus stops and their ongoing physical maintenance often involves both public and private partners. The table below shows the distribution of installation and maintenance responsibilities among the parties most commonly involved in bus stop installation and upgrades: (1) CARTA, and (2) the property owner who may be SCDOT, a municipality, or private land owner.

Amenity	CARTA	Other Agency Staff or Property Owner	Notes
	Installation Coordination	Maintenance	
0	Installation Maintenance	Coordination	CARTA funds, installs, and maintains its bus stop signs.
Ŋ	Installation Maintenance	Installation Maintenance	CARTA funds, installs, and maintains integrated bus shelter lighting and sign-mounted solar power lights. Overhead streetlamps and other forms of lighting can be installed at bus stops by local roadway authorities and adjacent property owners in coordination with CARTA.



	CARTA	Other Agency Staff or Property Owner	Notes
EFFE H	Installation Maintenance	Coordination	CARTA funds, installs, and maintains its real-time information signs
	Installation Maintenance	Coordination	CARTA funds, installs, and maintains passenger information at its stops.
	Installation Maintenance	Installation Maintenance	At most stops, CARTA is responsible for installing and maintaining trash cans, but in certain cases, trash receptacles at bus stops are emptied by the municipality or business district in which they are sited.
***	Installation Maintenance	Installation	Benches at bus stops may be funded and installed by CARTA, local jurisdictions, or private entities. CARTA funds and installs only standard benches attached to bus shelters, making seating at bus stops that do not have shelters the responsibility of local jurisdictions and private entities. CARTA is committed to maintaining all bus stop benches.
Pip	Installation Maintenance	Installation	CARTA funds, installs, and maintains most shelters, except for shelters built by a developer.
Sel.	Installation Maintenance	Installation Maintainance	The funding, installation, and maintainaince of bike racks are determined on a case by case basis.
ia	Installation Maintenance	Coordination	CARTA funds, installs, and maintains fare machines at its bus stops.
	Installation Maintenance	Coordination	CARTA funds, installs, and maintains electric bus charters at its bus stops.
Safety & Security	Installation Maintenance	Installation Maintenance	At most stops, CARTA is responsible for installing and maintaining safety and security elements like cameras and emergency call boxes, but in certain cases, they may be installed and



Amenity	CARTA	Other Agency Staff or Property Owner	Notes
			maintained by the municipality or business district in which they are sited.

CARTA Is Here to Help

CARTA receives requests year-round and implements modifications to bus stops on an as-needed and approved basis.

For bus stop amenity, procurement, and construction-related questions, email Transit Planning at belenv@bcdcog.com or call BCDCOG at (843) 529-0400.



APPENDICES

Appendix	Contents
Appendix A	Glossary of Terms
Appendix B	Checklist for Bus Stop Inventory Field Visits
Appendix C	Developer Checklist
Appendix D	Bus Stop Accessibility and ADA Standards
Appendix E	Amenity Standards and Specifications Solar Lighting Specifications Digital Sign Specifications Trash Receptacle Specifications Bench Specifications Shelter Specifications Bike Rack Specifications Leaning Rail Specifications
Appendix F	BCDCOG Staff Checklist
Appendix G	Bus Stop Amenities Installation Guide
Appendix H	Bus Stop Inventory



APPENDIX A: GLOSSARY OF TERMS

Accessible boarding area (ADA pad or landing pad): The place where passengers get on and off the bus at the front door, directly adjacent to the bus stop sign. This is also where the bus operators deploy the ramp for passengers using mobility devices. The area is a firm and stable surface, and shall provide a clear length of 96 in. (8 ft.), measured perpendicular to the curb or vehicle roadway edge, and a clear width of 60 in. (5 ft.) minimum, measured parallel to the vehicle roadway, as stated in 810 Transportation Facilities chapter of the 2010 ADA Standards for Accessible Design.

ADA compliance: Characteristics of transit equipment, service and boarding areas that comply with the Americans with Disabilities Act (ADA) of 1990 and subsequent amendments. ADA legislation that mandates equal access to all public transportation services, regardless of mobility status The ADA requires that fixed-route transit be accessible and that paratransit service be provided in the same geographic areas on the samedays and hours as the fixed route service.

Alight: To get off or out of a transportation vehicle.

Board: To get on or into a transportation vehicle.

Bumpout/curb extension: A curb bumpout is a strategy to improve safety for all road users, by extending the curb at a corner and narrowing the roadway width at intersections.

Bus Rapid Transit (BRT): Bus Rapid Transit offers rail-like transit on an upgraded, rubber-tired bus service. BRT is characterized by attention to major transit corridors, simple but frequent service, preferential traffic light controls and reduced number of stops.

Bus stop: A location marked with site specific signs, indicating where buses will stop.

Dwell zone: The dwell zone is the space, in the street, needed for a transit vehicle to stop at the curb, or edge of roadway, and perform dwell functions: rider boarding and alighting, fare collection, etc.

Far side: Bus stop located after the intersection (in the direction of travel).

Fixed route bus service: Transit provided along dependable and defined routes with published schedules and stops at designated locations.

Floating bus stop: A floating bus stop design channelizes the bike lane behind the clear zone of the bus stop, to maintain separate spaces for people biking and people boarding, alighting, and waiting for transit.



Headway: The frequency interval between the passing of successive buses moving along the same route in the same direction, usually expressed in minutes. Also known as Frequency.

In-lane stop: Bus stop located in a travel lane, allowing the bus to serve the stop and continue the route without having to merge out and then back into the travel lane.

Mid-block: Bus stop located at least 200 feet from nearest intersection.

Near side: Bus stop located before the intersection (in the direction of travel).

Pedestrian Access Route (PAR): A continuous, and clear path with width of 4.0 ft minimum, exclusive of the width of the curb, as stated Chapter R3 Technical Requirements of the Proposed Accessibility Guidelines for Pedestrian Facilities in the Public Right-of-Way 2011 (PROWAG). The PAR connects the bus stop to destinations.

Proposed Accessibility Guidelines for Pedestrian Facilities in the Public Right-of-Way 2011 (PROWAG): Recommended guidelines for designing and constructing facilities within the public rights of way, most recently released in 2011, as a best practice for accessibility issues in the public right of way not covered by the Department of Justice's currently adopted standards.

Pull-out stop: Bus stop located in a curbside lane (usually a parking lane or pull-out bay, signed as a bus stop), requiring the bus to merge out of and back into the travel lane in order to serve the stop.

Travel lane: A lane devoted exclusively to vehicular traffic.

Trip generator: A land use or discrete activity that by nature of its operations tends to create a significant amount of travel.

United States Access Board 2010 ADA Standards for Accessible Design: The US Access Board is a federal agency that promotes equality and inclusion of people with disabilities by creating accessibility guidelines and standards for the built environment, transit vehicles, telecommunications equipment, medical diagnostic equipment, and information technology. The most recent federal standard is the 2010 ADA Standards for Accessible Design, which sets the minimum requirements – both scoping and technical for newly designed and constructed or altered State and local government facilities, public accommodations, and commercial facilities to be readily accessible to and usable by individuals with disabilities.



APPENDIX B: CHECKLIST FOR BUS STOP INVENTORY AND MAINTENANCE FIELD VISITS

In addition to being useful for updating and maintaining this guide, bus stop data is important to facilitate planning throughout the region. The information that is currently known about CARTA bus stops is attached at Appendix G: CARTA Bus Stop Database. CARTA staff will continue to maintain this information with regular field visits and bus stop inventory updates. Additional up-to-date information for each stop should also be collected for CARTA's bus stop inventory, and this checklist includes a list of all bus stop attributes to collect. This checklist will also be used by CARTA maintenance during regular field visits to inspect bus stops.

General Information					
Created on:		U	pdated on:		
Stop ID #					
Stop Name					
Routes Served					
Bus direction	□ Inbound □	□ Outbound	☐ Terminal		
Location relative to	□ Near-side □	⊐ Midblock	□ Loop		
intersection	□ Far-side □	□ Off-street (e	e.g. in a parking lot or	transit center)	
Amenities available:	□ Sidewalk □	⊐ Crosswalk			
	☐ Bus stop sign				
	☐ Mounted on po ☐ Mounted on po	st (with u-cha	nnel)		
	☐ Mounted on existing pole (e.g. electric pole)				
	☐ Lighting				
	☐ Street light ☐ CARTA solar pole-mounted ☐ Pole mounted (not sola ☐ Building light ☐ CARTA solar shelter light				
	☐ Seating				
	☐ CARTA approve☐ Non-standard I	-	☐ Commercial adve	ertising bench	
	□ Trash receptacle	e			
	☐ Mounted trash	can (10 gal)	☐ Trash can on grou	und (28+ gal) □ Other	
	☐ Shelter				
	☐ Bike rack				
	☐ Real time inform	ation			
	☐ Existing overhea	ad shade (from	a tree, building awnii	ng, building overhang, etc.)	



Landing Zone and Sidewalk Information						
Is there an accessible 5' wide by 8' deep landing zone in front of the bus stop sign?	☐ Yes ☐ No					
If not, landing area width and depth	Width:					
Does the landing zone comply with the other following ADA standards?						
1. A cross slope no greater than 2% (1/50).	□ Yes □ No □ N/A					
 Any connections to a street, sidewalk, path etc. are at least 3' wide. 	□Yes □No □N/A					
Do elements obstruct the landing area (e.g. barrels, news	□Yes					
boxes, bench, bike racks, etc)	□ No					
What is the material of the landing area?	☐ Hard paving material (concrete, stone, asphalt) ☐ Soil ☐ Grass ☐ Other					
What is the material of the sidewalk?	☐ Concrete ☐ Asphalt ☐ Stone ☐ Other:					
Are there physical barriers that constrict the width of the sidewalk? If yes, take and include a photo.	☐ Yes ☐ No					
Are there any problems with the sidewalk or landing area surface? If yes, take and include a photo.	☐ Yes ☐ No					
Rank the sidewalk condition (1-5)						
If stop is not accessible, is it feasible to shift the stop to an alternate location nearby?						
Is there a level and clear boarding area at each back door of the bus?	☐ Yes ☐ No					
Seating Inform	ation					
What is the seat height of the bench	Width:					



Does the bench comply with the following ADA standards?					
1.	Seat dimensions: 20 inches minimum to 24 inches maximum in depth and 42 inches minimum in length.	□ Yes	□ No	□ N/A	
2.	Seat height: 17 inches minimum to 19 inches maximum above the floor or ground.	☐ Yes	□No	□ N/A	
3.	Back support: 42 inches minimum in length and that extends from a point 2 inches maximum above the seat to a point 18 inches minimum above the seat.	□Yes	□No	□ N/A	
4.	Structure supporting vertical or horizontal forces of 250 pounds applied at any point on the seat,	□Yes	□No	□ N/A	
5.	fastener, mounting device, or supporting structure. Exposed benches: slip resistant and designed to	□ Yes	□No	□ N/A	
6.	shed water. If installed inside the shelter it must be installed in such as manner to allow a wheelchair passenger to	□ Yes	□ No	□ N/A	
_	still use the shelter (30").	☐ Yes	□ No	□ N/A	
7.	Do not install bench on ADA landing pad	☐ Yes	□ No	□ N/A	
8.	Minimum of 2' between the bench and back face of curb.	П V	□ N-	ET N/A	
9.	Minimum of 3' circulation space on either side of the bench for access.	□ Yes	□No	□ N/A	
Rank the bench condition (1-5)					
Which way does the bench face?		☐ Parallel to curb			
		☐ Perpendicular to curb			
		☐ Angle	d to curb		
	Shelter Inform	ation			
Wha	t type of shelter is it?	☐ CARTA standard shelter			
		☐ Historic district shelter			
		☐ Domed top shelter			
			roof shel		
		□ Other	:		
Shelter dimensions		Width:			
		Height: _			
Distance from front of shelter (windscreen or post) to curb					



Distance from back of shelter (windscreen or post) to back of sidewalk or building/fence/wall			
Is the shelter in the middle of the sidewalk and obstructing the general pedestrian path of travel?	☐ Yes ☐ No		
Is there a 32" deep x 48" wide accessible spacefully within and under the shelter roof?	☐ Yes ☐ No		
Does the shelter comply with the following ADA standards?			
 Clear path of 3' minimum in front or behind shelter for sidewalk. 	□Yes □No □N/A		
2. Entrance must be 2'8" wide at minimum.	□ Yes □ No □ N/A		
Minimum clear floor area of 30 inches wide by four feet deep.	□Yes □No □N/A		
4. Not placed on the ADA landing pad.	□ Yes □ No □ N/A		
5. Minimum height of 6'8".	□Yes □No □N/A		
If it abuts a building, there must be 12" between the shelter and building at minimum.	□Yes □No □N/A		
7. Connected to route to the landing pad.	□Yes □No □N/A		
Does the shelter have a bench?	□Yes		
	□No		
Who owns the shelter?			
Information Fe	NA UMAA		
Is there a bus stop sign?	□ Yes □ No		
Bus stop sign is posted how high above the ground/surface (in inches)?	Height:		
Does it include the correct Stop ID?	□Yes		
bocs temolade the confect otopid:	□No		
List the route numbers indicated on the bus stop sign			
Are existing signs and/or posts damaged, worn or not	☐ Yes. Explain:		
secured?	□No		
What is the sign face orientation to the curb?	☐ Parallel to curb		
	☐ Perpendicular to curb		



What is the distance from the pole/post/other to the street edge/curb (in inches)?					
Does the bus stop sign mounting/placement conform with the following ADA Standards?	□ Yes □ No □ N/A				
 If it is mounted on a wall or telephone pole and between 27" and 80" off the ground, it cannot protrude into the pathway by more than 4". Below 27" can protrude any amount. 	□ Yes □ No □ N/A				
 If it is mounted on its own pole between 27" and 80" from the ground, it can overhang by up to 12". 	□ Yes □ No □ N/A				
 If the bottom of the sign is mounted less than 80" from the ground, a barrier must be provided to warn the visually impaired. 	□Yes □No □N/A				
Is there a route map posted?	☐ Yes ☐ No				
Is there a schedule posted?	□ Yes □ No				
Is there an area map posted?	☐ Yes ☐ No				
Is parking allowed in the bus stop (i.e. is the bus stop mistakenly painted to members of the public to parallel park in it or use the curb for pick up/drop off)?	□ Yes □ No				
Miscellaneous Information					
Is bus stop near an at-grade railroad crossing?	☐ Yes ☐ No				

Ranking System

Regarding rating conditions at each stop, a suggested scoring system is shown below:

- Score of 5 = Stop is already fully accessible and in excellent condition
- Score of 4 = Good condition, functionally accessible, deficiencies are minor
- Score of 3 = Fair condition, some significant issues for safety and/or accessibility
- Score of 2 = Poor condition, not accessible, very significant problems
- Score of 1 = Very poor condition, difficult for anyone to use stop



APPENDIX C: DEVELOPER CHECKLIST

When CARTA receives a request for bus stop addition or relocation, it evaluates the proposed bus stop location using the access, safety, and operational efficiency factors outlined in Chapter 6 – Bus Stop Modifications. This checklist is designed to guide property developers though the bus stop addition or relocation process. Projects covered in this checklist include, but are not limited to, new developments, renovations, road projects, and streetscape projects.

First things first: defining the need

Property developers interested in upgrading transit service to a development must contact CARTA during the project planning phase to explore whether it is operationally feasible to provide new or relocated transit stops on or adjacent to the proposed development. If feasible, CARTA will determine what type of bus stop and what level of amenities should be provided.

To make a bus stop-related request for CARTA, email Transit Planning at belenv@bcdcog.com or call BCDCOG at (843) 529-0400.

Developer Checklist:

Transit Circulation and Stop Placement			
	Design all roadways and driveways that will accommodate buses to have lane widths between 10-12 ft. (See Chapter 7 Operational Considerations)		
	For all intersections and driveways that will accommodate buses, design corners for a 50 ft. (15.2m) outside and 30 ft. (9.1m) inside turning radius. (See Chapter 7 Operational Considerations)		
	For all roadways, driveways, and stop areas that will accommodate buses, design pavement cross-sections to withstand the wear-and-tear that will be generated by heavier vehicles (ideally including concrete pads at bus stop areas) (See Chapter 3 – Bus Stop Configurations)		
	Locate proposed bus stop in a safe, visible, and well-litlocation in reasonable proximity to primary destinations (See Chapter 2 – Bus Stop Placement)		
	If the proposed bus stop will be located in the public right of way, secure right-of-way and appropriate encroachment permits. (See Chapter 6 – Bus Stop Modifications)		
Bus Stop Design and Accessibility			
	Allocate sufficient length along the curb lane to accommodate the proposed bus stop configuration. (See Chapter 3 – Bus Stop Configurations)		
	Allocate sufficient right of way behind the curb to meet ADA requirements and accommodate all required amenities for the proposed bus stop type, at a minimum. (See Chapter 3 – Bus Stop Configurations)		



Coordinate with CARTA for bus stop design and amenity placement consistent with the Transit and Bus Stop Design Guidelines.			
Coordinate an amenity installation and maintenance agreement with CARTA and any other involved local parties.			
Coordinate with local public works agencies for utility services and pavement markings, if necessary.			
Provide adequate pedestrian walkways to transit stops. Ensure proposed bus stops are connected to the development and any primary destinations with an ADA-compliant pedestrian access path free of obstacles. (See Chapter 5 – Bus Stop Amenities and Appendix D – Bus Stop Accessibility Guidelines).			



APPENDIX D: BUS STOP ACCESSIBILITY AND ADA STANDARDS

The following standards are based on the Americans with Disabilities Act of 1990 and the subsequent ADA Accessibility Guidelines for Buildings and Facilities (ADAAG). These minimums will help determine if a stop can be placed or what modifications must be made to the proposed location to meet the minimum guidelines. The ADA Standards presented are the minimum requirements to comply with the law and are not necessarily best practices.

Background and Applicability of ADA Standards

The Americans with Disabilities Act of 1990 (ADA) is broad legislation intended to make American society more accessible to people with disabilities. It consists of five sections or titles. Titles II and III (public services and public accommodations) affect bus stop planning, design, and construction.

Although the definition of disability under the ADA is broad, bus stop placement and design most directly affect persons with mobility and visual impairments. Making new stops conform to ADA physical dimension requirements is relatively easy. Modifying existing stops to comply with ADA, though desirable from an accessibility perspective, is not required under ADA. Modification of existing stops is more difficult, especially if the stops are at sites with limited easement or not subject to the transit agency's control, such as shopping malls, on state rights-of-way, or suburban subdivisions. Either way, the "equal access" provisions of the ADA require that the route for persons with limited mobility or vision be as accessible as the route used by those without disabilities. A person with disabilities should not have to travel further, or use a roundabout route, to get to a designated area.

ADA Bus Stop Design Principles

ADA bus stop design principles govern bus stop signs, landings, benches, and shelters. Currently, BCDCOG bus stop design principles do not exceed ADA standards in any way. In addition, SCDOT guidelines emphasize that all bus stops on state roads must meet the accessibility criteria in the ADA. The following pages describe ADA bus stop design principles, organized by bus stop element.

SIGNAGE

Bus stops marked with signs indicate to passengers where the bus will stop and publicize the availability of transit service to the general public.



1. Letters and numbers to be a width-to-height ratio between 3:5 and 1:1 and a stroke-width-to-height ratio between 1:5 and 1:10.

- 2. Characters and numbers should be sized according to the viewing distance from which they are to be read. The minimum height is measured using an uppercase X.
- 3. Accompany pictograms with the equivalent verbal description placed directly below, with a border dimension of 6 inches (152 millimeters) minimum in height.
- 4. Characters and background of signs in a non-glare finish, with characters and symbols contrasting from their background.
- 5. If it is mounted on a wall or telephone pole and between 27" and 80" off the ground, it cannot protrude into the pathway by more than 4". Below 27" can protrude any amount.
- 6. If it is mounted on its own pole between 27" and 80" from the ground, it can overhang by up to 12".
- 7. If the bottom of the sign is mounted less than 80" from the ground, a barrier must be provided to warn the visually impaired.

LANDING PAD AND PASSENGER WAITING AREA

A bus stop area is a designated location where the bus will stop to let on and off passengers. It is indicated by a bus stop sign. Flag stop areas/zones are not considered a designated area and thus not subject to the requirements outlined.

- A firm stable surface including concrete, asphalt, brick, stone, tile and wood.
 Loose material such as gravel or stone dust do not meet the requirements unless
 properly treated with binders, consolidants, compaction or grid forms. Grass is
 not considered a firm stable surface.
- 2. ADA landing pad an area that is clear of obstructions and measures eight feet (perpendicular to the curb) by five feet (parallel to the curb, connected to a pedestrian path or accessible walkway, and a firm stable surface). The landing pad can include part of the sidewalk.
- 3. A cross slope no greater than 2% (1/50).
- 4. Accessible connections to a street, sidewalk, path etc. if any exist. Must be at least 3' wide.



BENCHES

1. Seat dimensions: 20 inches minimum to 24 inches maximum in depth and 42 inches minimum in length.

- 2. Seat height: 17 inches minimum to 19 inches maximum above the floor or ground.
- 3. Back support: 42 inches minimum in length and that extends from a point 2 inches maximum above the seat to a point 18 inches minimum above the seat.
- 4. Structure supporting vertical or horizontal forces of 250 pounds applied at any point on the seat, fastener, mounting device, or supporting structure.
- 5. Exposed benches: slip resistant and designed to shed water.
- 6. If installed inside the shelter it must be installed in such as manner to allow a wheelchair passenger to still use the shelter (30").
- 7. Do not install bench on ADA landing pad
- 8. Minimum of 2' between the bench and back face of curb.
- 9. Minimum of 3' circulation space on either side of the bench for access.



Example Bench at CARTA Bus Stop



SHELTER

Shelters provide protection from the elements while waiting for the bus and the decision to install a shelter is typically based upon passenger volumes.

- 1. Clear path of 3' minimum in front or behind shelter for sidewalk.
- 2. Entrance must be 2'8" wide at minimum.
- 3. Minimum clear floor area of 30 inches wide by four feet deep.
- 4. Not placed on the ADA landing pad.
- 5. Minimum height of 6'8".
- 6. If it abuts a building, there must be 12" between the shelter and building at minimum.
- 7. Connected to route to the landing pad.
- 8. Accessible connections to a street, sidewalk, path etc.



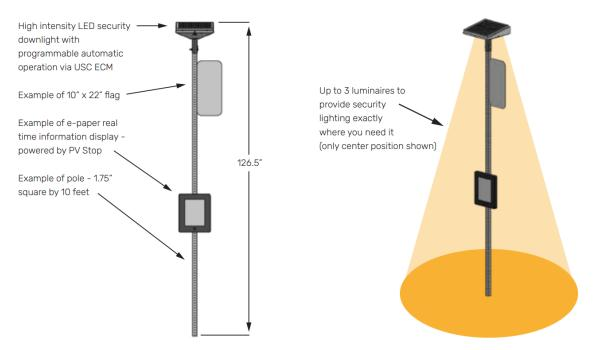
APPENDIX E: AMENITY STANDARDS AND SPECIFICATIONS

Appendix E contains the specifications for all CARTA amenities, as described in Chapter 5: Bus Stop Amenities. Amenities at bus stops may differ, but the following amenities are those formally approved by CARTA for use at their bus stops.

Solar Lighting Specifications

CARTA has approved solar lights for two discrete uses. The first is a sign mounted solar light, and the second is a solar light package approved for shelters. The specifications for each are below:

PV-STOP+ TRANSIT SOLAR-POWERED LED LIGHTING SYSTEM







Solar Lighting in Use at CARTA Bus Stop.

BRASCO SOLAR LIGHTING PACKAGE

Includes:

- 1. 175 watt flexible solar panel
- 2. 4.3 watt LED light
- 3. 73 AMP hour batteries





Shelter light installed at a CARTA shelter

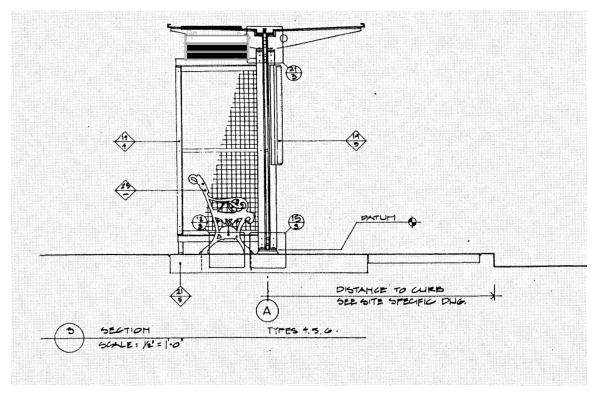
SPECIFICATIONS	
Model No.	SU-6
Dimensions	5" x 5"
Power Consumption	4.3 W
Fixture	Aluminum Weldment with Frosted Acrylic Lens
Input Voltage	12 Volts DC
Operating Temperature	-40 - 74°C
Finish	Standard Powder Coat or Anti-Graffiti Powder Coat
Power Supply	A/C, Solar Powered
Hardware	Tamper Resistant
Mounting	Header or Column Mounted
Operating Hours	50,000

BRASCO Solar Light Specifications



Digital Sign Specifications

CARTA has an approved digital sign approved for use at its bus stops. The sign is built by Sunrise Systems and comes in single- or double-sided models.



Sunrise Systems Single Side Digital Sign shown in use at a Charleston bus shelter.





Digital sign mounted to a CARTA bus sign.



Trash Receptacle Specifications

Trash receptacles vary throughout the region based on the municipality. CARTA has two pre-approved trash receptacles for their own stops: The "Landscape" trash receptacle and the "Eclipse 32." Specifications for these stops and other popular trash receptacle models by municipality are below.

CARTA uses the "Landscape" trash receptacles and attaches them to sign posts.



Eclipse-10-20

Landscape 10-20

Small steel waste receptacles for column mounting with optional lids and optional mounting bracket. Includes center message band.

10 Gallon Landscape Trash Receptacle

20 Gallon Landscape Trash Receptacle

- Retainer bands hold bags in place
- Bottom drainage holes included
- Mounting holes for poles or walls Included
- · Add decals to center band for message
- Weather and UV-resistant powder coat
- Available in black, coffee brown, or hunter green

The "Eclipse 32" is typically installed with Brasco Sunline shelters.



Eclipse-32

Eclipse 32

18" Diameter, 38" H. Large freestanding aluminum waste receptacle with optional lid and optional liner.

32 Gallon Eclipse Trash Receptacle

- Pedestal base with drainage holes included
- Weather and UV-resistant powder coat
 - Available in standard powder coat painted finish RAL colors

Mt. Pleasant and the City of Charleston typically use the "Streetscape" trashcans.



Streetscape

26" Diameter, 33" H. Large freestanding steel waste receptacle with optional lid, optional liner and optional center message band.

35 Gallon Streetscape Trash Receptacle

- Optional "Recycle Blue" finish
- Pre-drilled mounting holes for concrete
- Weather and UV-resistant powder coat
- Available in black, coffee brown, or hunter green



Additionally, Mt. Pleasant often uses the Chase Park model trash bin at stops.

RECYCLING-LITTER BIN

Model Chase Park, dual use

ManufacturerLandscape Forms

Openings Standard side (1), 5 inch diameter hole (1) Size 36 gallon, 24 inch diameter, divided liner

Signs (2) standard design, 10-recyclable, 13 waste

only

Color Black, Powdercoat







Bench Specifications

CARTA has an approved bench design for its new shelters. In addition, historical benches are used in Charleston's historic district, and Mt. Pleasant has its own preferred bench design. Seating should be secured to a poured foundation and incorporated within shelters when possible. The standard depth for poured concrete or asphalt foundations beneath benches is 4".

CARTA's approved bench is the BRASCO 6' Curveline bench. The specifications for this bench and a photo of it installed at a BRASCO shelter are shown below.

The historical bench used in the Charleston historic district is built by J&M Foundry in Summerville (Address - 1594 State Rd, Summerville, SC 29483; Phone Number- (843) 761-2990). Below is a picture of the benches installed at a historic district bus stop.



Additionally, the Town of Mt. Pleasant often installs the "Austin" model bench shown below.

Model Austin

Manufacturer Landscape Forms

Style Backed

Wood Ipe, no finish

Mounting Cantilever Surface Mount

Arm Option No arms

Color Titanium Powdercoat

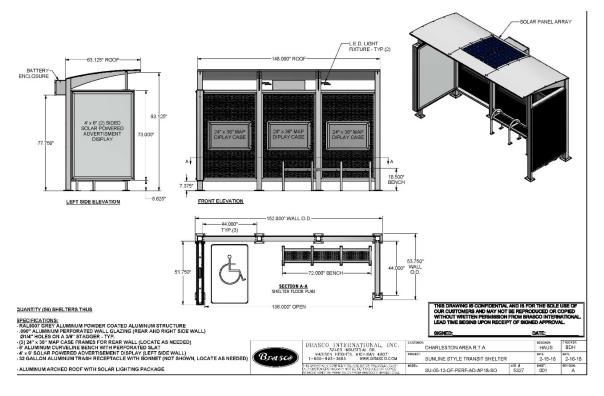




Shelter Specifications

CARTA's standard shelter is manufactured by BRSCO. The shelter is ADA compliant and made of aluminum. Shelters must be built on and secured to a reinforced concrete foundation; CARTA requires that the poured foundation for its standard shelter be 8" deep reinforced concrete. Bus shelters should provide a clear line of sight to approaching buses and ensure that waiting passengers are visible to bus operators and other street users.

Its specifications and two example photos are below. The shelter comes in gray and green.



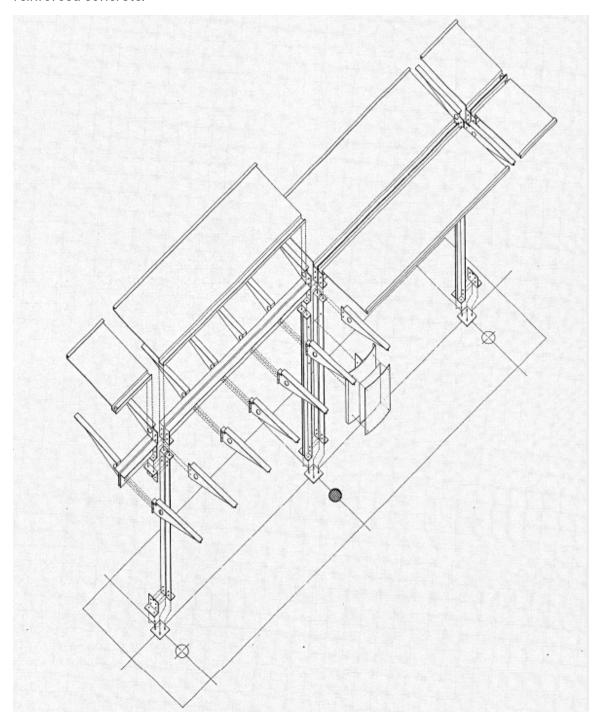








The City of Charleston has approved and adopted two shelter designs. The first is the Standard CARTA Stop. The second is the Historical Shelter Design, which is the preferred shelter design for all shelters installed south of Line Street. The Historical Shelter features a unique roof structure. Dimensions and additional photos the historical shelter designs are below. Poured foundations for historic shelters must be 12" deep reinforced concrete.

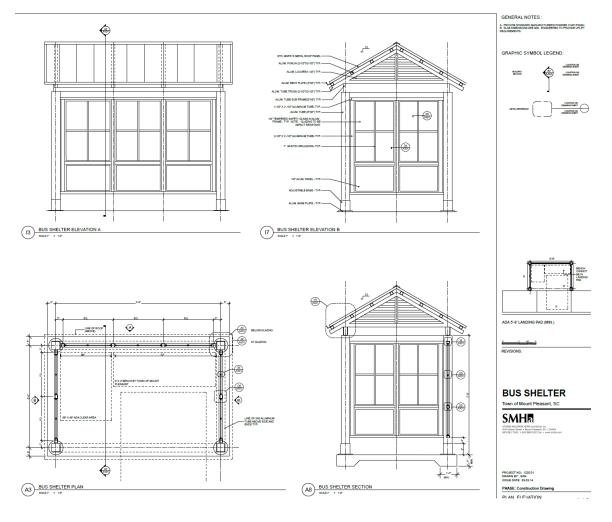








The Town of Mount Pleasant has adopted a standard BRASCO bus shelter for all shelters within the municipality. The Mount Pleasant shelter features a gable roof design. Similar to the City of Charleston's shelter designs, Mt. Pleasant's has been adopted by the city so that the town's Design Review Team is generally only asked to approve shelter locations. Shelter specifications for Mt. Pleasant's design are below. Poured foundations for custom shelters like that approved by the Town of Mount Pleasant must be 4" deep with an 18" edge around the perimeter, and they must also include a "turn down" edge and 4 12" x 30" depth footers of reinforced concrete.





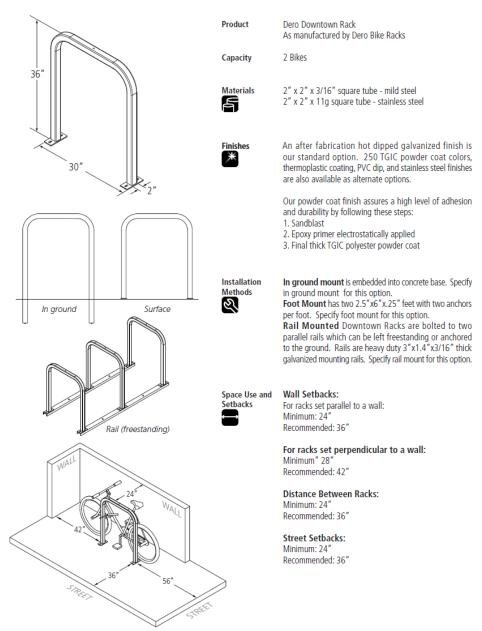
The Town of James Island uses the CARTA standard shelter but painted blue. Shelters must be built on and secured to a reinforced concrete foundation; CARTA requires that the poured foundation for its standard shelter be 8" deep reinforced concrete.





Bike Rack Specifications

CARTA's preferred bike rack design is the Dero Downtown Rack | Square Tube Secure Bike Rack. In areas outside of the Historic District, this bike rack is gray. Within the historic district, this rack is black. Specifications and an example of the gray rack in action are below. Bicycle racks should be affixed to a paved surface. For CARTA, the standard depth for poured concrete or asphalt bicycle rack foundations is 4". If multiple bicycle racks are installed, they must be placed at least 3 feet apart to allow convenient access. Where multiple rows of racks are installed to form a "bicycle parking lot," there should be 4 feet between each row, measured from tire to tire.








Outdoor, unsheltered racks are the most common and cheapest to provide for short-term parking in the Charleston region. Bike parking can also be provided in indoor, guarded storage areas or lockers, which are highly secure. Or, they can be provided in sheltered storage area It is uncommon for a municipality or agency to have a specific policy on the number of bike parking spaces that must be provided at a given public location like a transit stop.

The Town of Mt. Pleasant often installs "Ring" model bike racks, made of stainless steel, but these are not CARTA-standard.





Leaning Rail Specifications

Leaning rails are uncommon today in CARTA's system but are planned to be expanded to more stops. CARTA's preferred leaning rack design is BRASCO's Contour leaning rail design, pictured below.



CONTOUR (LR-CO)

A modern rail that can be surface-mounted or affixed to a shelter or wall. Constructed from 4" round aluminum extrusion and is available in 4', 6' and 8' lengths and a 32" height. Powder coated to the color of your choice.



APPENDIX F: BUS STOP MODIFICATIONS CHECKLIST

The following checklist will be used by CARTA upon receiving a bus stop modification request:

Evaluating Bus Stop Requests
Receive bus stop modification request via CARTA-led planning effort or by email/phone call to CARTA (directions to make requests to CARTA are described on Page 6-1).
Determine typology category of affected bus stop (described in Chapter 4 Bus Stop Typologies)
Proceed to relevant checklist based on modification request type:
 For requests to modify amenities at an existing bus stop, continue to Evaluating Modification Requests.
 For requests to add a new bus stop to an existing bus route, continue to Evaluating Addition and Relocation Requests.
 For requests to permanently move the location of an existing bus stop, continue to Evaluating Addition and Relocation Requests.
For requests to remove a bus stop, continue to Evaluating Removal Requests.
For temporary bus stop changes, continue to Temporary Bus Stop Changes.
Evaluating Modification Requests
Does affected stop meet bus stop spacing guidelines (described on Page 2-3)?
 If yes (bus stop is within recommended spacing of adjacent stops), proceed below.
 If no (bus stop if removed would maintain good bus stop spacing), continue to Evaluating Removal Requests
Score bus stop using Bus Stop Amenities Scoring Rubric (Page 8-1)
 If bus stop scores higher than other prioritized and funded bus stops, proceed to Implementing Bus Stop Changes.
 If bus stop scores lower than other prioritized and funded bus stops, note request in inventory and notify requestor that other bus stops have received priority
Evaluating Addition and Relocation Requests
Evaluating Addition and Relocation Requests Evaluate potential new bus stop location based on Access, Safety, and Operational Efficiency guidelines (described on Page 6-4). Does bus stop location meet these guidelines?
Evaluate potential new bus stop location based on Access, Safety, and Operational Efficiency



Does new bus stop location meet bus stop spacing guidelines (described on Page 2-3)? If yes (bus stop will be within recommended spacing of adjacent stops), proceed to Implementing Bus Stop Changes. If no (bus stop if added would result in poor bus stop spacing), is a bus stop still needed in the proposed location due to safety issues (e.g. existing bus stops do not allow for safe access to a destination)? - If yes, proceed to Implementing Bus Stop Changes If no, deny request. **Evaluating Removal Requests** If approved, will remaining bus stops meet bus stop spacing guidelines (described on Page 2-3)? If yes (bus stop will be within recommended spacing of adjacent stops), proceed to next stop. • If no (bus stop if removed would result in poor bus stop spacing), deny request. Evaluate the proposed stop based on its existing access, role as a transfer point, proximity to major destinations, existing ridership (see guidelines on page 6-7. Would the removal of this stop significantly and negatively affect access, transit operations, or stop spacing as described by these guidelines? • If yes, is bus stop removal request due to the existing stop being unsafe? If yes, proceed to Evaluating Addition and Relocation Requests. - If no, deny request. • If no, proceed to next step. Post a rider notice to notify transit users and the surrounding community of the proposed stop removal 15 days before stop is removed. See Figure 6-1 (Example Rider Notice at Modified Stop). Proceed to next step. Notify and coordinate with facilities staff and transit operator on removal plans and remove stop. **Temporary Bus Stop Changes** Identify primary point of contact with entity responsible for construction, DOT, property owner, and official of any involved municipalities. Review work zone traffic control plans to ensure that transit is accommodated within the limits of the construction project as described on Page 6-9. Post a rider notice to notify transit users and the surrounding community of the temporary bus stop change 15 days before stop is changed or as soon as possible. See Figure 6-1 (Example Rider Notice at Modified Stop). **Implementing Bus Stop Changes** If appropriate, bring the requester of the bus stop change as a partner in this process. Ensure that funding is available and committed to this project.



Determine high-level design and bus stop amenities based on the following:

- Includes all minimum amenities of relevant bus stop typology (described in Chapter 4 Bus Stop Typologies)
- Includes any preferred or optional amenities that CARTA and partner(s) agree upon
- Uses the approved amenities of the area where the bus stop is located (described in Appendix E),
- Consistency with any corridor or street plans
- ADA compliant (described in Appendix D)
- Includes foundation under all amenities using material at standard depth specifications (as
 described in Chapter 5 Bus Stop Amenities. For example, all landing pads must be 4" deep of
 poured asphalt or concrete, and all benches must be secured to a foundation of at least 4" of
 depth)

If needed due to amenities planned to be installed, enter into a cost sharing agreement and maintenance agreement:

- Cost sharing agreement: As described on Page 8-2, at non-developer stops, CARTA will only pay for the amenities and baseline costs of its approved amenity package. Any costs above those base costs are known as a "betterment." CARTA is not responsible for betterment costs; these costs are borne by the entity requiring the betterment. Developers are responsible for all costs at their stops.
- Maintenance agreement: In some cases, a developer, property owner, town, or business improvement district may take on maintenance of a particular bus stop and/or its amenities. If this will be the case, CARTA will enter into a maintenance agreement with the relevant entity.

Determine location of bus stop and any relevant additional permits/approvals needed (described in detail on Page 6-10)

- Will bus stop impact private property? If yes, seek a lease or ownership agreement with owner
 of the land that the bus stop will occupy and bring property owner on as a partner.
- Will bus stop impact public property? SCDOT maintains a "Street Finder" to help determine if a road is under municipal or SCDOT jurisdiction:
 - https://ris.scdot.org/RoadwayInformationStreetFinder.aspx. If yes, determine jurisdiction and apply for an encroachment permit from the relevant entity:
 - SCDOT: https://www.scdot.org/business/permits.aspx
 - County of Charleston: https://www.charlestoncounty.org/departments/public-works/index.php
 - City of Charleston and City of Charleston Historic District: <a href="https://www.charleston-sc.gov/DocumentCenter/View/1336/DRC-process-and-application-form?bidld="https://www.charleston-sc.gov/DocumentCenter/View/1336/DRC-process-and-application-form?bidld="https://www.charleston-sc.gov/DocumentCenter/View/1336/DRC-process-and-application-form?bidld="https://www.charleston-sc.gov/DocumentCenter/View/1336/DRC-process-and-application-form?bidld="https://www.charleston-sc.gov/DocumentCenter/View/1336/DRC-process-and-application-form?bidld="https://www.charleston-sc.gov/DocumentCenter/View/1336/DRC-process-and-application-form?bidld="https://www.charleston-sc.gov/DocumentCenter/View/1336/DRC-process-and-application-form?bidld="https://www.charleston-sc.gov/DocumentCenter/View/1336/DRC-process-and-application-form?bidld="https://www.charleston-sc.gov/DocumentCenter/View/1336/DRC-process-and-application-form?bidld="https://www.charleston-sc.gov/DocumentCenter/View/1336/DRC-process-and-application-form?bidld="https://www.charleston-sc.gov/DocumentCenter/View/1336/DRC-process-and-application-form?bidld="https://www.charleston-gov/DocumentCenter/View/1336/DRC-process-and-application-form?bidld="https://www.charleston-gov/DocumentCenter/View/1336/DRC-process-and-application-gov/DocumentCenter/View/1336/DRC-process-and-application-gov/DocumentCenter/View/1336/DRC-process-and-application-gov/DocumentCenter/View/1336/DRC-process-and-application-gov/DocumentCenter/View/1336/DRC-process-and-application-gov/DocumentCenter/View/1336/DRC-process-and-application-gov/DocumentCenter/View/1336/DRC-process-and-application-gov/DocumentCenter/View/1336/DRC-process-and-application-gov/DocumentCenter/View/1336/DRC-process-and-application-gov/DocumentCenter/View/1336/DRC-process-and-application-gov/DocumentCenter/View/1336/DRC-process-and-application-gov/DocumentCenter/View/1336/DRC-process-and-application-gov/DocumentCenter/View/Unit-process-and-application-gov/DocumentCenter/View/Unit-process-and-application-gov/DocumentC
 - Town of Mt. Pleasant: http://www.tompsc.com/1170/Development-Review-Team.
 - City of North Charleston: https://www.northcharleston.org/business/construction-and-development/permits/encroachment-permit/.
- Work together with partners and relevant entities to finalize needed permits and approvals.

Engage a private engineering firm to conduct surveys and draw up a set of bus stop plans that are in line with the identified requirements.



Coordinate with local public works agencies for utility services and pavement markings, if necessary.
Inform marketing in case customers and/or media should be notified of bus stop change.
Following construction, inspect bus stop using Bus Stop Installation Inspection Checklist (next page)
Update bus stop inventory
Notify the following CARTA departments or entities of modification completion: Marketing Finance Maintenance Transdev



Bus Stop Installation Inspection Checklist

TO: Project File

FROM:

SUBJECT: Bus shelter installation Inspection checklist

DATE:

Bus Stop Name:	ID Number:	Inspection Date:
Project Description:		
Inspection Performed By:		
Is the spatial location consistent with the design plans:	Yes □	No □
Bus stop sign installed:	Yes □	No □
Sign Orientation/Position Acceptable:	Yes □	No □
Correct Route Information/ID Number:	Yes □	No □
Sign/Post In Good Condition:	Yes □	No □
Concrete Pad poured to specification:	Yes □	No □
Concrete Expansion Joints Installed:	Yes □	No □
Any Concrete Cracking:	Yes □	No □
Curb Tie-in per Design Plans:	Yes □	No □
Sidewalk Tie-in per Design Plans:	Yes □	No □
Bench Installed:	Yes □	No □
All side panels present and fastened:	Yes □	No □
Garbage installed:	Yes □	No □
Secured:	Yes □	No □
Map Holders Installed (3):	Yes □	No □
Date Marketing Department Notified to Install map inserts:		
Date Finance Department Notified to Update Stop Database an	d GTFS:	
Drainage Sloped Away from Structure:	Yes □	No □
Sediment and Erosion Control devices:	Yes □	No □



Dimensions meet ADA Guidelines:	Yes 🗆	No □
 Landing area at least 5 feet wide and 8 feet deep 		
Wheelchair fits completely under the shelter (min. space of a com	mon mobility dev	/ice is 30 in. by 48 in.
Sod Installation	Yes □	No □
Accepted:	Yes □	No □
Comments:		
Corrective Action Requested:		

An inspection checklist, when used properly, is an assurance that a particular piece of equipment has been inspected. As each item on the checklist is ticked off, the person doing the inspection is verifying that each component of the equipment is in correct working order.

A grantee of the Federal Transit Administration (FTA) must ensure continuous management of grant projects. Capital projects, such as construction projects, rolling stock procurements, and technology projects, must have a mechanism for technical oversight of the projects.

The purpose of document is to describe the procedures and reporting requirements that the Federal Transit Administration (FTA) expects from the project manager (PM) with regard to the Sponsor's management, organization, and capability to effectively and efficiently plan, develop, manage, and complete a Federally-assisted capital project.

When projects are implemented, the PM is ultimately responsible for, and must ensure technical oversight of, the project. Monitoring mechanisms may include:

- Contracting with a consultant to provide project management oversight
- Reviewing requests for proposals and construction contracts
- Reviewing plans and drawings
- Conducting periodic site inspections
- Requiring/Completing progress reports
- Attending project review meetings
- Withholding payment of a portion of the grant until final inspection and acceptance of the facility by the PM



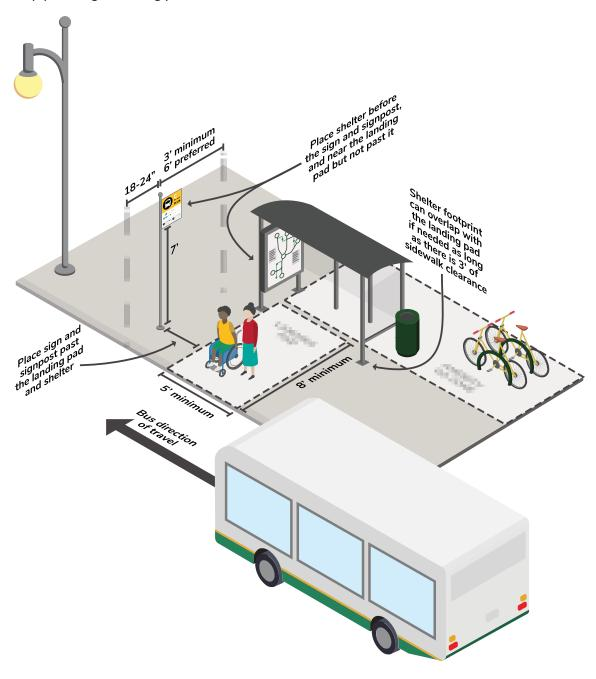
Contractors and/or subrecipients are required to prepare a variety of reports on a quarterly basis. These include a project narrative, invoices, project performance measures (number of passenger trips provided, vehicle miles traveled, unit installed, project status etc. as appropriate based on the project).

Signature:	



APPENDIX G: BUS STOP AMENITIES INSTALLATION GUIDE

The following guide is designed for use by CARTA maintenance staff to ensure optimal and ADA-compliant placement of the most vital bus stop elements, including the bus stop post, sign, landing pad, shelter, bench, bike rack, and trash can.





APPENDIX H: CARTA BUS STOP DATABASE

CARTA Bus Stop Database as of September 2021.



copID Stop Name 2517691 Casper Padgett Way / Remount Rd	GTFS Description Sidewalk	Far	Y N	Y N	N	Shelter Lighting (Street, Pole Mounted, Solar or None) N Digital Sign on bus stop sign post	Tr V
764433 Meeting St / Cool Blow St	Sidewalk: Sidewalk: Bench	Mid	Y N Y Y- Donated	i N	N	N Digital Sign on bus stop sign post N Pole Mounted	Υ
764433 Meeting St / Cool Blow St 764442 Meeting St / Romney St	Sidewalk; Bench Sidewalk	Mid Far	Y Y- Donated Y N	N Y	Y	N Pole Mounted N Pole Mounted	N
764442 Meeting St / Romney St		Far	Y N		N		N
764475 Meeting St / Mt Pleasant St	Bench; Sidewalk		Y Y	N		N None	Y
764525 Meeting Street Rd / Hackemann Ave	Shelter	Near	N Y	N	N	Y Solar in Shelter	Y
764541 Carner Ave / Clement Ave		Near	N N	N N	N	N Solar on bus stop sign post	Y
764568 Rivers Ave / Carver Ave	Sidewalk; Bus Pull-off Lane		Y N	N		N Street	Y
2320942 Rivers Ave / Success St			N			N Unknown	N
2326332 Rivers Ave / Commander Rd	Sidewalk		Y N	N		N Street	N
764612 Rivers Ave / Verde Ave	Sidewalk; Bus Pull-off Lane		Y N	N		N Street	N
843351 Corporate Rd / Bridgeview Dr	Sidewalk, bus Full-Off Laffe		N N			N None	N
764627 Rivers Ave / Helm Ave	Shelter; Sidewalk	Far	Y Y	Y Y	N	Y Street	IN V
	Shelter; Sidewalk	Far		Y Y	N	· Street	
2332214 Meeting St / Legacy Meats			N				N
764639 Rivers Ave / Macon Ave	Bus Pull-off Lane; Sidewalk		Y N	N		N Street	N
764655 Rivers Ave / Piggly Wiggly Dr	Sidewalk	Far	Y N	N N	N	N Solar on bus stop sign post	N
764662 Rivers Ave / Rich St	Sidewalk; Bus Pull-off Lane	Mid	Y N	N N	N	N Solar on bus stop sign post	Y
764712 Rivers Ave / Remount Rd	Shelter; Sidewalk, Bicycle Rack	Far	Y N	N Y	Υ	Y Solar in Shelter	Υ
764720 Rivers Ave / W. Oak Grove St	Shelter; Sidewalk	Mid	Y N	N Y	N	Y Solar in Shelter	Y
764726 Rivers Ave / Aviation Ave	Bench: Sidewalk	Near	V V	N Y	N	N Street	٧
764734 Rivers Ave / Benderson Dr	Bench	Mid	N Y- Commercial	N N	N	N Solar on bus stop sign post	v
2554980 Greenridge Rd / S Antler Dr	Sidewalk	Far	Y N	N	N N	N Street	· v
764744 Hanahan Rd / SC Works-Trident One Stop	Shelter	Tai	N N	N		Y Street	
764744 Hananan Rd / SC Works-Trident One Stop			N N				
764746 Rivers Ave / Midland Park Rd	Shelter; Sidewalk	Far	Y N	N Y	N	Y Solar in Shelter	Y
764750 College Dr / Trident Technical College	Wooden Gazebo		N N	N		N None	Y
764754 Mabeline Rd / Trident Technical College	Wooden Gazebo		N N	N		N None	N
2320941 Rivers Ave / Northwoods Blvd	Sidewalk	Near	Y N	Y N	N	N Street	N
764763 Rivers Ave / Ashley Phosphate Rd	Shelter; Sidewalk; Bus Pull-off Lane; Bicycle Rack	Far	Y N	Y Y	Υ	Y Solar in Shelter	Y
2329766 Hwy 78 / Old University Blvd	Shelter		N N	N		Y Street	N
764778 S Antler Dr / Melnick Dr	Bench		N Y	N		N None	N
764801 Meeting St / Brigade St	Shelter; Sidewalk		Y N	N		Y None	
764803 Rivers Ave / Aichele Dr SB @ Post Office	Shelter	Mid			N	Y Street	T V
		IVIIO		N .	N		Υ
764807 Rivers Ave / Meeting Street Rd	Sidewalk; Bus Pull-off Lane		Y N	N		N Street	Y
764839 Hwy 78 / Shadow Ln	Sidewalk		Y N	N		N Street	N
764915 Rivers Ave / Eagle Dr	Sidewalk		Y N	N		N Solar in Shelter	Y
767194 Hwy 78 / Fernwood Dr.	Shelter; Sidewalk; Bicycle Rack	Near	Y N	Y Y		Y Solar in Shelter	Y
789120 Rivers Ave / Dunlap St	Sidewalk	Mid	Y N	N N	N	N None	N
798116 Military Magnet Academy	Crosswalk		N N	Υ		N Street	N
2332332 Rivers Ave / Aamaco Way	Bench	Mid	N Y- Commercial	N N	N	N None	Y
808137 Rivers Ave / Taylor Street @ RR Crossing	Sidewalk; Bus Pull-off Lane	*****	Y N	N N		N Street	N
	Sidewark, bus ruin'Off Edite		Y N	19		N None	N N
819678 Meeting Street Rd / Delaware Ave			IN .				
819682 Meeting St / Little Ave						N Street	N
764793 Medcom St / Trident Medical Center	Shelter	Mid	N N	N	N	Y None	Y
764916 Transit Mall	Bench; Sidewalk	Mid	Y Y	N Y	N	N Pole Mounted	Y
764486 Meeting St / Cunnington St						N Street	N
764505 Meeting St / Four Mile Ln	Bike Lane		N N	N		N Street	N
764516 Meeting St / Pittsburgh Ave		Mid	N N	N N	N	N Solar on bus stop sign post	Y
764585 Rivers Ave / Cosgrove Ave	Shelter: Sidewalk	Near	Y N	Y	Υ	Y Street	v
798683 Meeting St / Legacy Meats SB	Sidewalk		Y N	N		N Street	N
798684 Meeting St / Greenleaf Rd	Sidewalk		Y N	N		N Street	N
764337 Meeting St / Mary St	Sidewalk		Y N			N Street	N N
				N			
764370 Meeting St / Spring St SB	Sidewalk		Y N	N		N Pole Mounted	N
764333 Mary St / Meeting St	Benches; Shelter; Sidewalk		Y Y	N		Y Pole Mounted	Y
764771 Rivers Ave / Eagle Landing Blvd	Shelter; Bus Pull-off Lane; Commercial Bench; Sidev	valk	Y Y- Commercial	N		Y Street	Υ
764697 Rivers Ave / Rebecca St	Sidewalk; Bus Pull-off Lane	Mid	Y N	N N	N	N Solar on bus stop sign post	Y
764689 Rivers Ave / Emden St SB	Bus Pull-off Lane; Sidewalk	Mid	Y N	N	N	N Solar on bus stop sign post	Y
764702 Rivers Ave / Target St	Sidewalk: Bus Pull-off Lane	Mid	Y N	N N	N	N Solar on bus stop sign post	Υ
764707 Rivers Ave / Sabal St	Sidewalk; Bus Pull-off Lane	Near	Y N	N	N	N Street	N
764353 Meeting St / Woolfe St	Sidewalk	· · · · · · · · · · · · · · · · · · ·	Y N	N N	19	N Street	N A
	Sidewalk	Far		Y N	N	N Street	N N
764376 Meeting St / Line St SB		Far	Y N		N		
764406 Meeting St / Johnson St SB	Sidewalk		Y N	N		N Pole Mounted	N
764420 Meeting St / Huger St	Shelter; Bus Pull-off Lane; Sidewalk		Y N	N		Y Pole Mounted	Y
764523 Meeting Street Rd / Delaware Ave	Commercial Bench; Sidewalk		Y Y- Commercial	N		N Street	N
764646 Rivers Ave / Durant Ave	Shelter; Sidewalk	Near	Y N	Y N	N	Y Solar on bus stop sign post	Y
764688 Rivers Ave / Emden St	Sidewalk; Bus Pull-off Lane	Mid	Y N	N N	N	N Solar on bus stop sign post	N
764698 Rivers Ave / Rebecca St	Sidewalk	Mid	Y N	N N	N N	N Solar on bus stop sign post	Y
764705 Rivers Ave / Harley St	Shelter; Sidewalk		Y N	N .		Y Street	N
764714 Rivers Ave / Baker St	Sidewalk		Y N	N N		N Street	N N
						N Street	
764731 Rivers Ave / Hawthorne Dr	Bus Pull-off Lane			N			N N
764739 Rivers Ave / Aichele Dr NB	Commercial Bench		N Y- Commercial	N		N Street	Y
764742 Rivers Ave / Eagle Dr NB	Sidewalk		Y N	N		N Street	N
764745 Rivers Ave / Tipson St	Sidewalk	Mid	Y N	N N	N	N Solar on bus stop sign post	N
764781 Medical Plaza Drive / Trident Medical Arts Center	Bench	Mid	N N	Y N	N	N Solar on bus stop sign post	Y
764796 Rivers Ave / Trident Technical College	Shelter; Sidewalk		Y N	N		Y Street	Y
764842 Meeting St / Cedar St	Sidewalk		Y N	N		N Pole Mounted	N
781902 Meeting St / Little Ave	Sidewalk		Y N	N		N None	N.
789095 Meeting St / Cool Blow St	Shelter; Sidewalk; Bus Turn-Out		Y N	N		Y Pole Mounted	
			Y N			N Pole Mounted N Pole Mounted	Y
789096 Meeting St / Romney St	Sidewalk Wooden Bench; Sidewalk		r N	N			N
789097 Meeting St / Mt Pleasant St			Y Y	N		N Street	Y
789099 Rivers Ave / Bolton St	Sidewalk	Mid	Y N	N N	N	N None	Y
789101 Meeting Street Rd / Hackemann Ave						N Street	N
789102 Carner Ave / Burton Ln	Sidewalk		Y N	N		N Street	N
789104 Rivers Ave / McMillan Ave	Shelter; Sidewalk; Bus Pull-off Lane	Far	Y N	N Y	N	Y Street	Y
789105 Rivers Ave / Verde Ave	Bench: Sidewalk		Y Y	N		N None	N
789107 Rivers Ave / Helm Ave	Bus Pull-off Lane; Sidewalk		Y N	N		N None	N N
789107 Rivers Ave / Heilit Ave 789109 Rivers Ave / Macon Ave	Bus Pull-off Lane; Sidewalk		Y N	N N		N Street	IN.
700100 Rivers Ave / Disely Wisely De	Sidewalk						N N
789110 Rivers Ave / Piggly Wiggly Dr 789115 Rivers Ave / Remount Rd NR		News	Y N	N Y		N Street	N
	Sidewalk	Near	Y N	N Y	N	N Street	Y
789115 Rivers Ave / Remount Rd NB 789117 Rivers Ave / Spaulding Dr	Sidewalk		Y N	N		N Street	N

90 789118 Rivers Ave / Hawthrone Dr N	Commercial Bench; Bus Pull-off Lane		N Y- Commercial	N		N Street	N N
91 2320934 S Antler Dr / Otranto Rd	all II		N Y N			N None	N .
92 2320938 Rivers Ave / Mabeline Rd 93 789121 Rivers Ave / Ashlev Phosphate Rd	Sidewalk	Near Near	Y N Y Y- Commercial	N N	N N	N Solar on bus stop sign post N Solar on bus stop sign post	N V
93 789121 Rivers Ave / Ashley Phosphate Rd 94 789122 Rivers Ave / Easy St	Commercial Bench; Sidewalk Commercial Bench; Sidewalk	iveal	Y Y- Commercial Y Y- Commercial	Y N	N	N Solar on bus stop sign post N None	Unkno
95 789123 Hwy 78 / Fernwood Dr @ Wannamaker Park	Commercial Bench; Sidewalk		Y Y- Commercial	N N		N Pole Mounted	Unkno N
96 789124 Meeting St / Brigade St	Bench; Sidewalk	Near	Y Y- Donated	N N	N	N None	N V
96 789124 Meeting St / Brigade St 97 798115 S Antler Dr / Melnick Dr	Sidewalk	Far	Y Y- Donated	N Y	N N	N Street	T N
		Far	Y N	N N	IN .		N V
98 798670 Meeting St / Williman St 99 798673 Meeting Street Rd / Groveland Ave	Sidewalk Sidewalk		Y N			N Pole Mounted N Street	Y
			Y N	N			N
00 798675 Military Magnet Academy	Crosswalk; Sidewalk		Y N	Y		N None	N
01 798677 Hwy 78 / Elms Center Rd	Sidewalk		Y N	N		N Pole Mounted	N
02 798679 Trident Medical Center - 9279 Medical Plaza Dr			N			N None	N
03 807759 N. Charleston SuperStop on Rivers Ave	Sidewalk, Bench, Transfer Center	Near	Y Y	Y Y	N	N Street	Y
04 819695 Rivers Ave / Success St	Sidewalk	Near	Y N	Y N	N	N Solar on bus stop sign post	N
05 789100 Meeting St / Pittsburgh Ave	Shelter; Sidewalk	Mid	Y N	N Y	N	Y Street	Υ
06 798671 Meeting St / Greenleaf Rd	Sidewalk	Mid	Y Y- Donated	N		N Street	N
07 798672 Meeting St / Four Mile Ln	Sidewalk	Mid	Y N	N	N	N Street	N
08 764772 Rivers Ave / The Promenade at Northwoods	Commercial Bench		N Y- Commercial	N		N Street	N
09 764773 Rivers Ave / Northbrook Blvd	Shelter	Mid	N N	N Y	N	Y Solar in Shelter	Υ
10 2740395 Hanahan Rd / VA Hospital	Shelter; Sidewalk	Mid	Y N	N Y	N	Y Solar in Shelter	Y
11 789114 Rivers Ave / Ranneau Ave	Sidewalk		Y N	N		N Street	N
12 789094 Meeting St / Woolfe St	Sidewalk	Near	Y N	V V	N	N Street	V
13 764381 Meeting St / Sheppard St	Shelter: Sidewalk	Near	Y N	Y Y	N N	Y Pole Mounted	· v
		Mid	Y Y	N Y	N N	Y Pole Mounted Y Pole Mounted	Y
14 764402 Meeting St / Johnson St NB	Shelter; Bench; Sidewalk; Bus Turn-Out			N Y			Y
15 764843 Meeting St / Line St NB	Shelter; Sidewalk	Near	Y N	Y Y	N	Y Solar in Shelter	Y
16 764367 Elmwood Ave / Congress St	Sidewalk		Y N	N		N Street	N
17 764372 Sumter St / President St	Sidewalk		Y N	N		N Street	N
18 764398 Moultrie St / Ashley Ave						N Street	N
19 764437 Rutledge Ave / Simons St	Sidewalk		Y N	N		N Street	N
20 764445 Rutledge Ave / Maple St	Sidewalk		Y N	N		N Street	N
21 764462 Rutledge Ave / Sans Souci St	Sidewalk		Y N	N		N Street	N
22 764500 King St / Ashepoo Ln	Sidewalk		Y N	N		N Street	N
23 798688 Rutledge Ave / Grove St	Shelter: Sidewalk	Far	Y N	Y Y	N	Y Street	Y
24 802553 Azalea Dr / Elegans Dr	Wooden Bench	Mid	N Y	N N	N N	N Solar on bus stop sign post	v
25 802554 Azalea Dr / Baker Hospital Blvd	Wooden bench	IVIIU		is is	IN	N Street	T NI
	Cidencelle	Mid	V				N
26 849851 Meeting St / Cunnington Ave	Sidewalk	Mid	Y Y- Donated	N N	N	N Solar on bus stop sign post	N N
27 2320918 Leeds Ave / Tile Dr	Bench		N Y	N		N None	N
28 819727 Rutledge Ave / Fishburne Ave			N			N Street	N
29 819728 Sumter St / Rutledge Ave	Sidewalk		Y N	N		N Street	N
30 819729 Sumter St / Ashley Ave						N Street	N
31 819730 Austin Ave / Peonie St	Sidewalk		Y N	N		N Street	N
32 819731 Austin Ave / Peace St						N Street	N
33 819821 Azalea Dr / Meridian Rd		Far	N N	N N	N	N Solar on bus stop sign post	N
34 819822 King St Ext / Lanxess Chemical Dr			N			N Street	N N
35 819823 Elmwood Ave / Moultrie St	Shelter; Sidewalk		Y N	N		Y Street	v
36 764526 Baker Hospital Blvd / Evatt Ln	Shereer, Side Walk	Mid	N N	N N	N	N Solar on bus stop sign post	N
	Sidoually Bonch, Countred Waiting Area	Off-Street	Y Y	Y Y		N Canopy	Y
37 764582 N. Charleston SuperStop	Sidewalk, Bench; Covered Waiting Area	UII-Street			N		
38 764276 Ashley Ave / Doughty St	Sidewalk		Y N	N Y N		N Street	N
39 764474 Mt Pleasant St / King St	Shelter; Sidewalk	Far	Y N	Y N	N	Y Street	Y
40 2511769 Freddie Whaley Community Center SB			N			N Unknown	Unkno
41 764273 Rutledge Ave / Vanderhorst St	Sidewalk		Y N	N		N Street	N
42 764295 Rutledge Ave / Bee St	Sidewalk		Y N	N		N Street	N
43 764322 Rutledge Ave / Spring St	Sidewalk		Y N	N		N Street	N
	Sidewalk		Y N	N		N Street	N
44 764888 Rutledge Ave / Moultrie St			Y Y	Υ		N Street	N
	Bench; Sidewalk; Crosswalk					N Street	N
45 764893 Rutledge Ave / Line St	Bench; Sidewalk; Crosswalk						
45 764893 Rutledge Ave / Line St 46 764490 King St / Heriot St	Bench; Sidewalk; Crosswalk Sidewalk	Far	Y N	N	N	N Solar on bus stop sign post	
45 764893 Rutledge Ave / Line St 46 764490 King St / Heriot St 47 805195 Cosgrove Ave / Mott Ave	Bench; Sidewalk; Crosswalk Sidewalk Sidewalk	Far Far	Y N Y N	N N N	N N	N Solar on bus stop sign post	N N
45 764893 Rutledge Ave / Line St 46 764490 King St / Heriot St 47 805195 Cosgrove Ave / Mott Ave 48 764508 Austin Ave / Peonie St	Bench; Sidewalk; Crosswalk Sidewalk	Far	Y N Y N Y N	N N N N N	N	N Solar on bus stop sign post	N N
45 764893 Rutledge Ave / Line St 46 764490 King St / Heriot St 47 805195 Cosgrove Ave / Mott Ave 48 764508 Austin Ave / Peonie St 49 764513 Austin Ave / Peace St	Bench; Sidewalk; Crosswalk Sidewalk Sidewalk Sidewalk		Y N Y N Y N Y N	N N N N N N Y N		N Solar on bus stop sign post N Solar on bus stop sign post	N N N
45 764893 Rutledge Ave / Line St 46 764490 King St / Heriot St 47 805195 Cosgrove Ave / Mott Ave 48 764508 Austin Ave / Peonie St 49 764513 Austin Ave / Peace St 50 764521 King St Ext / Lansess Chemical Dr NB	Bench; Sidewalk; Crosswalk Sidewalk Sidewalk	Far	Y N Y N Y N	N N N N N	N	N Solar on bus stop sign post N Solar on bus stop sign post N Street	N N
45 764893 Rutledge Ave / Line St 46 764490 King St / Heriot St 47 805195 Cosgrove Ave / Mott Ave 48 764508 Austin Ave / Peonie St 49 764513 Austin Ave / Peace St 50 764521 King St Ext / Lanxess Chemical Dr NB 51 764522 Acalea Dr / Baker Hospital Blvd	Bench; Sidewalk; Crosswalk Sidewalk Sidewalk Sidewalk	Far Near	Y N Y N Y N N N N N N N	N N N N N Y N N	N N	N Solar on bus stop sign post N Solar on bus stop sign post N Street N Street	N N N
45 764893 Rutledge Ave / Line St 46 764490 King St / Heriot St 47 805195 Cosgrove Ave / Mott Ave 48 764508 Austin Ave / Peonie St 49 764513 Austin Ave / Peonie St 50 764521 King St Ext / Lanxess Chemical Dr NB 51 764532 Azalea Dr / Baker Hospital Blvd 52 764535 Azalea Dr / Elegans Dr	Bench; Sidewalk; Crosswalk Sidewalk Sidewalk Sidewalk	Far Near Mid	Y N Y N Y N N N N N N N N N	N N N N Y N N N N N N N N N N N N N N N	N N	N Solar on bus stop sign post N Solar on bus stop sign post N Street N Street N Solar on bus stop sign post	N N N
45 764893 Rutledge Ave / Line St 46 764490 King St / Heriot St 47 805195 Cosgrove Ave / Mott Ave 48 764508 Austin Ave / Peonie St 49 764513 Austin Ave / Peace St 50 764521 King St Ext / Lanxess Chemical Dr NB 51 764522 Azalea Dr / Baker Hospital Blvd 52 764335 Azalea Dr / Elegans Dr 53 764400 Azalea Dr / Medridian Rd	Bench; Sidewalk; Crosswalk Sidewalk Sidewalk Sidewalk Bus Pull-off Lane	Far Near	Y N Y N Y N N N N N N N N N N N N N N N	N N N N Y N N N N N N N N N N N N N N N	N N	N Solar on bus stop sign post N Solar on bus stop sign post N Street N Street N Solar on bus stop sign post N Street	N N N N N N
45 764893 Rutledge Ave / Line St 46 764490 King St / Heriot St 47 805195 Cosgrove Ave / Mott Ave 48 764508 Austin Ave / Peonie St 49 764513 Austin Ave / Peace St 50 764521 King St Ext / Lanxess Chemical Dr NB 51 764522 Azalea Dr / Elagens Dr 52 764535 Azalea Dr / Elagens Dr 53 764540 Azalea Dr / Meridian Rd 54 794785 Freddie Whaley Community Center NB	Bench; Sidewalk; Crosswalk Sidewalk Sidewalk Sidewalk Bus Pull-off Lane Sidewalk	Far Near Mid	Y N Y N Y N N N N N N N N N N N N N N N	N N N N N Y N N N N N N N N N N N N N N	N N	N Solar on bus stop sign post N Solar on bus stop sign post N Street N Street N Solar on bus stop sign post N Street N Street	N N N
45 764893 Rutledge Ave / Line St 46 764490 King St / Heriot St 47 805195 Cosgrove Ave / Mott Ave 48 764508 Austin Ave / Peonie St 49 764513 Austin Ave / Peone St 50 764521 King St Ext / Lanxess Chemical Dr NB 51 764523 Azalea Dr / Baker Hospital Bivd 52 764335 Azalea Dr / Elegans Dr 53 764540 Azalea Dr / Merdian Rd 54 794785 Freddie Whaley Community Center NB 5 800701 King St / Ashepo In	Bench; Sidewalk; Crosswalk Sidewalk Sidewalk Sidewalk Bus Pull-off Lane	Far Near Mid	Y N Y N Y N N N N N N N N N N N N N N N	N N N N Y N N N N N N N N N N N N N N N	N N	N Solar on bus stop sign post N Solar on bus stop sign post N Street N Solar on bus stop sign post N Street N Street N Street N Street	N N N N N
Ass. 764893 Rutledge Ave / Line St	Bench; Sidewalk; Crosswalk Sidewalk Sidewalk Sidewalk Bus Pull-off Lane Sidewalk	Far Near Mid	Y N Y N Y N N N N N N N N N N N N N N N	N N N N N Y N N N N N N N N N N N N N N	N N	N Solar on bus stop sign post N Solar on bus stop sign post N Street N Solar on bus stop sign post N Street N Street N Street N Street N Street N Street	N N N N N N
45 764893 Rutledge Ave / Line St 46 764490 King St / Heriot St 47 805195 Cosgrove Ave / Mott Ave 48 764508 Austin Ave / Peonie St 49 764513 Austin Ave / Peone St 50 764521 King St Ext / Lanxess Chemical Dr NB 51 764523 Azalea Dr / Baker Hospital Bivd 52 764335 Azalea Dr / Elegans Dr 53 764540 Azalea Dr / Merdian Rd 54 794785 Freddie Whaley Community Center NB 5 800701 King St / Ashepo In	Bench; Sidewalk; Crosswalk Sidewalk Sidewalk Sidewalk Bus Pull-off Lane Sidewalk	Far Near Mid	Y N Y N Y N N N N N N N N N N N N N N N	N N N N N Y N N N N N N N N N N N N N N	N N	N Solar on bus stop sign post N Solar on bus stop sign post N Street N Solar on bus stop sign post N Street N Street N Street N Street	N N N N N N
45 764893 Rutledge Ave / Line St 46 764490 King St / Heriot St 47 805195 Cosgrove Ave / Mott Ave 48 764508 Austin Ave / Peonie St 49 764513 Austin Ave / Peonie St 50 764521 King St Ext / Lanxess Chemical Dr NB 51 764532 Azalea Dr / Baker Hospital Blvd 52 764535 Azalea Dr / Je Regans Dr 53 76450 Azalea Dr / Meridian Rd 54 794785 Freddle Whaley Community Center NB 55 800701 King St / Ashepoo Ln 56 805268 King St / Heriot St 57 819716 Sumter St / President St	Bench; Sidewalk; Crosswalk Sidewalk Sidewalk Sidewalk Bus Pull-off Lane Sidewalk	Far Near Mid	Y N Y N Y N N N N N N N N N N N N N N N	N N N N N Y N N N N N N N N N N N N N N	N N	N Solar on bus stop sign post N Solar on bus stop sign post N Street N Solar on bus stop sign post N Street N Street N Street N Street N Street N Street	N N N N N N N N
Ass. 764893 Rutledge Ave / Line St.	Bench; Sidewalk; Crosswalk Sidewalk Sidewalk Sidewalk Bus Pull-off Lane Sidewalk	Far Near Mid	Y N Y N Y N N N N N N N N N N N N N N N	N N N N N Y N N N N N N N N N N N N N N	N N	N Solar on bus stop sign post N Solar on bus stop sign post N Street N Solar on bus stop sign post N Street	N N N N N N N N N N N N N N N N N N N
45 764893 Rutledge Ave / Line St 46 764490 King St / Heriot St 47 805195 Cosgrove Ave / Mott Ave 48 764508 Austin Ave / Peonie St 49 764513 Austin Ave / Peace St 50 764521 King St Ext / Lanxess Chemical Dr NB 51 764523 Azalea Dr / Baker Hospital Bivd 52 764533 Azalea Dr / Baker Hospital Bivd 53 764540 Azalea Dr / Heridian Rd 54 794785 Freddie Whaley Community Center NB 55 80701 King St / Ashepoo Ln 56 805268 King St Heriot St 57 819716 Sumter St / President St 58 819717 Elmwood Ave / Congress St 58 19718 Elmwood Ave / Moultrie St	Bench; Sidewalk; Crosswalk Sidewalk Sidewalk Sidewalk Bus Pull-off Lane Sidewalk	Far Near Mid	Y N Y N Y N N N N N N N N N N N N N N N	N N N N N Y N N N N N N N N N N N N N N	N N	N Solar on bus stop sign post N Solar on bus stop sign post N Street	N N N N N N N N N N N N N N N N N N N
45	Bench; Sidewalk; Crosswalk Sidewalk Sidewalk Sidewalk Bus Pull-off Lane Sidewalk	Far Near Mid	Y N Y N Y N N N N N N N N N N N N N N N	N N N N N Y N N N N N N N N N N N N N N	N N	N	N N N N N N N N N N
45	Bench, Sidewalk, Crosswalk Sidewalk Sidewalk Sidewalk Bus Pull-off Lane Sidewalk Bus Pull-off Lane	Far Near Mid Far	Y N Y N Y N N N N N N N N N N N N N N N	N N N N N N N N N N N N N N N N N N N	N N N N	N Solar on bus stop sign post N Solar on bus stop sign post N Street N Solar on bus stop sign post N Street N Street	N N N N N N N N N N N N N N N N N N N
45	Bench; Sidewalk; Crosswalk Sidewalk Sidewalk Sidewalk Bus Pull-off Lane Sidewalk	Far Near Mid	Y N Y N Y N N N N N N N N N N N N N N N	N N N N N Y N N N N N N N N N N N N N N	N N	N	N N N N N N N N N N N
45	Bench, Sidewalk, Crosswalk Sidewalk Sidewalk Sidewalk Bus Pull-off Lane Sidewalk Bus Pull-off Lane Sidewalk Sidewalk	Far Near Mid Far	Y N Y N Y N N N N N N N N N N N N N N N	N N N N N N N N N N N N N N N N N N N	N N N N	N	N N N N N N N N N N N N N N N N N N N
45	Bench, Sidewalk, Crosswalk Sidewalk Sidewalk Sidewalk Bus Pull-off Lane Sidewalk Bus Pull-off Lane	Far Near Mid Far	Y N Y N Y N N N N N N N N N N N N N N N	N N N N N N N N N N N N N N N N N N N	N N N N	N	N N N N N N N N N N N N N N N N N N N
45	Bench, Sidewalk, Crosswalk Sidewalk Sidewalk Sidewalk Bus Pull-off Lane Sidewalk Bus Pull-off Lane Sidewalk Sidewalk	Far Near Mid Far	Y N Y N Y N N N N N N N N N N N N N N N	N N N N N N N N N N N N N N N N N N N	N N N N	N	N N N N N N N N N N N N N N N N N N N
45	Bench; Sidewalk; Sidewalk Sidewalk Sidewalk Bus Pull-off Lane Sidewalk Bus Pull-off Lane Sidewalk Bus Sidewalk Bus Sidewalk Sidewalk Sidewalk	Far Near Mid Far	Y N Y N Y N N N N N N N N N N N N N N N	N N N N N N N N N N N N N N N N N N N	N N N N	N	N N N N N N N N N N N N N N N N N N N
45	Bench, Sidewalk, Sidewalk Sidewalk Sidewalk Sidewalk Bus Pull-off Lane Sidewalk Bus Pull-off Lane Sidewalk Sidewalk Sidewalk Sidewalk Sidewalk Sidewalk	Far Near Mid Far	Y N Y N Y N N N N N N N N N N N N N N N	N N N N N N N N N N N N N N N N N N N	N N N N	N	N N N N N N N N N N N N N N N N N N N
45	Bench; Sidewalk; Sidewalk Sidewalk Sidewalk Bus Pull-off Lane Sidewalk Bus Pull-off Lane Sidewalk Bus Sidewalk Bus Sidewalk Sidewalk	Far Near Mid Far	Y N Y N Y N N N N N N N N N N N N N N N	N N N N N N N N N N N N N N N N N N N	N N N N	N	N N N N N N N N N N N N N N N N N N N
45	Bench, Sidewalk, Sidewalk Sidewalk Sidewalk Sidewalk Bus Pull-off Lane Sidewalk Bus Pull-off Lane Sidewalk Sidewalk Sidewalk Sidewalk Sidewalk Sidewalk	Far Near Mid Far	Y N Y N Y N N N N N N N N N N N N N N N	N N N N N N N N N N N N N N N N N N N	N N N N	N	N N N N N N N N N N N N N N N N N N N
45	Bench, Sidewalk, Sidewalk Sidewalk Sidewalk Sidewalk Bus Pull-off Lane Sidewalk Bus Pull-off Lane Sidewalk Bus Pull-off Lane	Far Near Mid Far	Y N Y N Y N N N N N N N N N N N N N N N	N N N N N N N N N N N N N N N N N N N	N N N N	N	N N N N N N N N N N N N N N N N N N N
45	Bench; Sidewalk; Sidewalk Sidewalk Sidewalk Sidewalk Bus Pull-off Lane Sidewalk Bus Pull-off Lane Sidewalk Sidewalk Sidewalk Sidewalk Sidewalk Sidewalk Sidewalk Sidewalk Sidewalk	Far Near Mid Far	Y N Y N Y N N N N N N N N N N N N N N N	N N N N N N N N N N N N N N N N N N N	N N N N	N	N N N N N N N N N N N N N N N N N N N
45	Bench, Sidewalk Sidewalk Sidewalk Sidewalk Bus Pull-off Lane Sidewalk Bus Pull-off Lane Sidewalk Bus Pull-off Lane	Far Near Mid Far	Y N Y N Y N N N N N N N N N N N N N N N	N N N N N N N N N N N N N N N N N N N	N N N N N	N	N N N N N N N N N N N N N N N N N N N
45 764893 Rutledge Ave / Line St 46 76490 King St / Heriot St 47 805195 Cosgrove Ave / Mott Ave 48 764508 Austin Ave / Peonie St 48 764508 Austin Ave / Peonie St 50 764512 King St Ext / Lanxess Chemical Dr NB 51 764522 Azalea Dr / Baker Hospital Bivd 52 764533 Azalea Dr / Elegans Dr 53 764540 Azalea Dr / Baker Hospital Bivd 54 794785 Freddie Whaley Community Center NB 58 807012 King St / Ashepoo Ln 56 805268 King St / Heriot St 58 819715 Elmwood Ave / Congress St 58 819715 Elmwood Ave / Congress St 58 819719 Elmwood Ave / Congress St 59 819719 Elmwood Ave / Chongress St 50 819719 Moultrie St / Ashley Ave 519712 Rutledge Ave / Grove St 51 819723 Rutledge Ave / Grove St 51 819723 Rutledge Ave / Simons St 64 819723 Rutledge Ave / Simons St 65 819725 King St / Melseant St 66 819725 King St / Melseant St 67 764903 Ashley Ave / Bee St 67 764903 Ashley Ave / Bee St 67 764905 Sumter St / Ashley Ave 67 764905 Ashley Ave / Spring St 67 794860 Ashley Ave / Spring St	Bench, Sidewalk Sidewalk Sidewalk Sidewalk Sidewalk Bus Pull-off Lane Sidewalk Bus Pull-off Lane Sidewalk Bus Pull-off Lane	Far Near Mid Far	Y N Y N Y N N N N N N N N N N N N N N N	N N N N N N N N N N N N N N N N N N N	N N N N	N	N N N N N N N N N N N N N N N N N N N
45	Bench, Sidewalk Sidewalk Sidewalk Sidewalk Bus Pull-off Lane Sidewalk Bus Pull-off Lane Sidewalk Bus Pull-off Lane Sidewalk	Far Near Mid Far	Y N Y N Y N N N N N N N N N N N N N N N	N N N N N N N N N N N N N N N N N N N	N N N N N	N	N N N N N N N N N N N N N N N N N N N
45	Bench, Sidewalk Sidewalk Sidewalk Sidewalk Bus Pull-off Lane Sidewalk Bus Pull-off Lane Sidewalk	Far Near Mid Far Near	Y N Y N Y N N N N N N N N N N N N N N N	N N N N N N N N N N N N N N N N N N N	N N N N	N	N N N N N N N N N N N N N N N N N N N
45	Bench, Sidewalk Sidewalk Sidewalk Sidewalk Bus Pull-off Lane Sidewalk Bus Pull-off Lane Sidewalk Bus Pull-off Lane Sidewalk	Far Near Mid Far	Y N Y N Y N N N N N N N N N N N N N N N	N N N N N N N N N N N N N N N N N N N	N N N N N	N	N N N N N N N N N N N N N N N N N N N
45	Bench, Sidewalk Sidewalk Sidewalk Sidewalk Bus Pull-off Lane Sidewalk Bus Pull-off Lane Sidewalk	Far Near Mid Far Near	Y N Y N Y N N N N N N N N N N N N N N N	N N N N N N N N N N N N N N N N N N N	N N N N	N	N N N N N N N N N N N N N N N N N N N
45	Bench, Sidewalk Sidewalk Sidewalk Sidewalk Sidewalk Bus Pull-off Lane Sidewalk Bus Pull-off Lane Sidewalk	Far Near Mid Far Near	Y N Y N Y N N N N N N N N N N N N N N N	N N N N N N N N N N N N N N N N N N N	N N N N	N	N N N N N N N N N N N N N N N N N N N
45	Bench, Sidewalk Sidewalk Sidewalk Sidewalk Bus Pull-off Lane Sidewalk Bus Pull-off Lane Sidewalk	Far Near Mid Far Near	Y N Y N Y N N N N N N N N N N N N N N N	N N N N N N N N N N N N N N N N N N N	N N N N	N	N N N N N N N N N N N N N N N N N N N

182										N
	764613 Martha Dr / Ranger Dr							N	None	
								N	Street	N
183	2455713 Martha Dr / Budds Ave							N	Street	N
184	2554989 Greenridge Rd / S Antler Dr		Near	N N		N	N	N	None	Υ
185	2536279 Ashley River Rd / Plainview Rd WB		Near	N N		N	N		Street	
	2536280 Ashley River Rd / Plainview Rd EB		Near	N N		N	N	N	None	
	819833 Dorchester Rd / Pinehaven Dr	Sidewalk		Y N		N		N	Street	N
188		Bench: Sidewalk	Mid	V V		Y Y	N	N	Street	N
189	764574 Dorchester Rd / Paramount Dr	Shelter; Sidewalk	IVIIG	Y N		N		V	Street	V
190		Sidewalk				N		- !	Street	N N
				Y N				N		
191		Sidewalk		Y N		N		N	Street	N
192		Sidewalk		Y N		N		N	Street	N
193	764560 Dorchester Rd / Stark Ln	Sidewalk		Y N		N		N	Street	Y
194	764563 Dorchester Rd / W Surrey Dr	Sidewalk		Y N		N		N	Street	N
195	794790 Leeds Ave / County Detention Center	Bench		N Y		N		N	None	N
196	794803 Constitution Ave / Ranger Dr							N	None	N
197	794807 Leeds Ave / Spur St							N	Street	N
198	2320901 Lawrence St. / Constitution Ave.							N	Street	Υ
199								N	Street	N
200		Sidewalk		Y N		N		N	Street	N
201	794820 Martha Dr / Louise Dr	Sidewalk		1 14		.,		N	Unknown	Unknown
202								N	Street	N
202		Sidewalk		Y N				N		N N
		Sidewalk		Y N		N			Street	
204	807164 Leeds Ave / Dorchester Rd (CARTA)	at he attended to the						N	None	N
205		Shelter; Sidewalk; Bicycle Rack	Far	Y N		N Y	Y	N	Solar in Shelter	Y
206								N	None	N
207	819826 Faber PI / Boeing							N	None	N
208	819827 Faber Place Dr / Paramount Dr	Sidewalk	Mid	Y N		N N	N	N	None	Y
209	764580 Dorchester Rd / Pinehaven Dr	Sidewalk	Mid	Y N		N N	N	N	Solar on bus stop sign post	N
210	764557 Dorchester Rd / Allen (Greyhound Station)	Commercial Bench; Sidewalk	Mid	Υ Υ-	- Commercial	N N	N	N	Solar on bus stop sign post	Υ
	789044 Dorchester Rd / Meeting Street Rd	Sidewalk	-	Y N		N		N	Street	Y
212	789046 Dorchester Rd / Constitution Ave	Sidewalk		Y N		N		N	Street	N N
212		Sidewalk		Y N				N N	Street	N V
		Sidewalk				N				
	764622 McMillan Ave / Hobson Ave			N				N	Street	N
215	764631 Turnbull Ave / Manley Ave	Shelter	Mid	N N		N N	N	Υ	Solar on bus stop sign post	Y
216		Sidewalk, Covered boarding area, Amtrak Station		Y Y		N Y		N	Street	N
217		Sidewalk		Y N		N		N	Street	N
218	764678 Montague Ave / O'Hear Ave	Sidewalk		Y N		N		N	Pole Mounted	N
219				N N		N		N	Street	N
220	764806 McMillan Ave / Old Pine Circle E							N	Street	N
221		Sidewalk, Wooden Shelter		Y N		N		N	Street	N
		Sidewalk		Y N		N		N	Street	N N
223			Far			N		IN .		IN .
		Shelter; Sidewalk	Far	Y N		N		Y	Street	Y
	819886 Montague Ave / Spruill Ave							N	Street	N
225	819892 Montague Ave / Jenkins Ave	Sidewalk		Y N		N		N	Pole Mounted	N
226	766429 E Montague Ave / Parkside Dr	Sidewalk		Y N		N		N	Street	N
227		Sidewalk		Y N		N		N	Street	Y
228	2332230 Lawrence St / Ranger Dr							N	Unknown	Unknown
229	2574553 Dorchester Rd / Bennett Yard Rd	Sidewalk	Near	Y N		N	N	N	None	N
	764596 Rivers Ave / Shipwatch Square	Sidewalk; Bus Pull-off Lane	Near	Y N		Y N	N	N	Street	Υ
231			Far			N Y	N	Υ	Solar on bus stop sign post	Υ
232	764674 Rivers Ave / Mall Dr									•
		Shelter: Bus Pull-off Lane; Sidewalk	Mid	Y N			V	v		
	819874 Montague Ave / Jenkins Ave	Shelter; Sidewalk; Bicycle Rack	Mid	Y N		Y Y	Y	Y	Solar in Shelter	Y Y
233	819874 Montague Ave / Jenkins Ave 764851 Centre Pointe Dr / Tanger Outlet Blvd (Northside)	Shelter; Sidewalk; Bicycle Rack Shelter; Commercial Bench; Sidewalk	Mid Far	Y N	- Commercial	Y Y	Y N	Y	Street	Y
234	819874 Montague Ave / Jenkins Ave 764851 Centre Pointe Dr / Tanger Outlet Blvd (Northside) 764864 Centre Pointe Dr / Golden Corral	Shelter; Sidewalk; Bicycle Rack Shelter; Commercial Bench; Sidewalk Sidewalk		Y N Y Y- Y N	- Commercial			Y Y N	Street Street	Y Y N
234 235	819874 Montague Ave / Jenkins Ave 764851 Centre Pointe Dr / Tanger Outlet Blvd (Northside) 764864 Centre Pointe Dr / Golden Corral 819880 Centre Pointe Dr / Wetland Crossing	Shelter; Sidewalk; Bicycle Rack Shelter; Commercial Bench; Sidewalk Sidewalk Bench	Far	Y N Y Y- Y N Y-	- Commercial	Y Y	N	Y Y N	Street Street Street	Y Y N Y
234 235 236	819974 Montague Ave / Jenkins Ave 764851 Centre Pointe Dr / Tanger Outlet Blvd (Northside) 764864 Centre Pointe Dr / Golden Corral 819980 Centre Pointe Dr / Wetland Crossing 764659 Mall Dr / City Hall Un	Shelter; Sidewalk; Bicycle Rack Shelter; Commercial Bench; Sidewalk Sidewalk Bench Shelter; Sidewalk		Y N Y Y- Y N Y- Y N Y- Y- Y Y-	- Commercial - Commercial - Commercial	Y Y Y Y		N Y	Street Street Street Solar in Shelter	Y Y N Y
234 235 236 237	819874 Montague Ave / Jenkins Ave 764851 Centre Pointe Dr / Tanger Outlet Blvd (Northside) 764864 Centre Pointe Dr / Golden Corral 819880 Centre Pointe Dr / Wetland Crossing 764659 Mall Dr / City Hall Ln 764665 Mall Dr / Lacross Rd	Shelter; Sidewalk; Bicycle Rack Shelter; Commercial Bench; Sidewalk Sidewalk Bench Shelter; Sidewalk Bench; Sidewalk	Far Far	Y N Y Y- Y N Y- Y N Y- Y Y- Y Y- Y Y-	Commercial Commercial Commercial Commercial	Y Y Y N Y N	N N	N Y N	Street Street Street Street Street Street Solar in Shelter Street	Y Y N Y Y
234 235 236	819874 Montague Ave / Jenkins Ave 764851 Centre Pointe Dr / Tanger Outlet Blvd (Northside) 764864 Centre Pointe Dr / Golden Corral 819880 Centre Pointe Dr / Wetland Crossing 764659 Mall Dr / City Hall Ln 764665 Mall Dr / Lacross Rd	Shelter; Sidewalk; Bicycle Rack Shelter; Commercial Bench; Sidewalk Sidewalk Bench Shelter; Sidewalk	Far	Y N Y Y- Y N Y- Y N Y- Y Y- Y Y- Y Y-	- Commercial - Commercial - Commercial	Y Y Y Y	N	N Y	Street Street Street Solar in Shelter	Y Y N Y Y
234 235 236 237	819874 Montague Ave / Jenkins Ave 764851 Centre Pointe Dr / Tanger Outlet Blvd (Northside) 764864 Centre Pointe Dr / Argaer Outlet Blvd (Northside) 819880 Centre Pointe Dr / Wetland Crossing 764659 Mail Dr / City Hall I	Shelter; Sidewalk; Bicycle Rack Shelter; Commercial Bench; Sidewalk Sidewalk Bench Shelter; Sidewalk Bench; Sidewalk	Far Far	Y N Y Y- Y N Y- Y N Y- Y Y- Y Y- Y Y-	Commercial Commercial Commercial Commercial Commercial	Y Y Y N Y N	N N	N Y N	Street Street Street Street Street Street Solar in Shelter Street	Y Y N Y Y Y N
234 235 236 237 238	819974 Montague Ave /Jenkins Ave 764815 Centre Pointe Dr / Tanger Outlet Blvd (Northside) 764864 Centre Pointe Dr / Golden Corral 819880 Centre Pointe Dr / Wetland Crossing 764659 Mall Dr / City Hall Lu 764665 Mall Dr / Lacross Rd 764671 Park Circle / S Rhett Ave 764679 Park Circle / F Park Pl	Shelter; Sidewalk; Bicycle Rack Shelter; Commercial Bench; Sidewalk Sidewalk Bench Shelter; Sidewalk Bench; Sidewalk Sidewalk; Commercial Bench	Far Far	Y N Y Y- Y N Y- Y Y Y- Y Y- Y Y- Y Y- Y	Commercial - Commercial - Commercial - Commercial - Commercial	Y Y Y N Y N Y N N	N N	N Y N	Street Street Street Solar in Shelter Street Street	Υ
234 235 236 237 238 239	819874 Montague Awe / Jenkins Awe 764851 Centre Pointe Dr / Tanger Outlet Blvd (Northside) 764864 Centre Pointe Dr / Golden Corral 819880 Centre Pointe Dr / Golden Crossing 764659 Mail Dr / City Hall In 764655 Mail Dr / Lorcoss Rd 764671 Park Circle / S Rehtt Awe 764679 Park Circle / E Park Pl 819881 W. Montague Awe / Banco Rd	Shelter: Sidewalk; Bicycle Rack Shelter: Commercial Bench; Sidewalk Sidewalk Bench Shelter: Sidewalk Bench; Sidewalk Bench; Sidewalk Sidewalk Sidewalk Sidewalk Sidewalk	Far Far	Y N Y Y- Y N Y- Y- Y Y- Y Y- Y Y- Y Y- Y	- Commercial - Commercial - Commercial - Commercial - Commercial	Y Y Y N Y N Y N N	N N	N Y N N	Street Street Street Solar in Shelter Street Street	Υ
234 235 236 237 238 239 240 241	819974 Montague Ave / Jenkins Ave 764851 Centre Pointe Dr / Tanger Outlet Blvd (Northside) 764864 Centre Pointe Dr / Golden Corral 819880 Centre Pointe Dr / Wetland Crossing 764659 Mall Dr / City Hall II 764665 Mall Dr / Larcoss Rd 764671 Park Circle / S Rhett Ave 764679 Park Circle / E Park Pl 819881 W. Montague Ave / Banco Rd 819885 V. Ment Ave / Braddock Ave	Shelter; Sidewalk; Bicycle Rack Shelter; Commercial Bench; Sidewalk Sidewalk Bench Shelter; Sidewalk Bench; Sidewalk Sidewalk; Commercial Bench	Far Far	Y N Y Y- Y N Y Y- Y Y Y Y- Y Y- Y Y- Y Y	- Commercial - Commercial - Commercial - Commercial - Commercial	Y Y Y N N N N	N N	N Y N N N	Street Street Street Solar in Shelter Street Street Street Street Street	Y N Y
234 235 236 237 238 239 240	818974 Montague Awe / Jenkins Awe 764851 Centre Pointe Dr / Tanger Outlet Blvd (Northside) 764864 Centre Pointe Dr / Golden Corral 819880 Centre Pointe Dr / Wotland Crossing 764659 Mall Dr / Lorcoss Rd 764659 Mall Dr / Lorcoss Rd 764671 Park Circle / S Rhett Ave 764679 Park Circle / E Park Pl 819881 W. Montague Awe / Banco Rd 819885 N. Rhett Awe / Braddock Ave 764627 Misson Ave / E Montague Awe	Shelter: Sidewalk; Bicycle Rack Shelter: Commercial Bench; Sidewalk Sidewalk Bench Shelter: Sidewalk Bench; Sidewalk Bench; Sidewalk Sidewalk Sidewalk Sidewalk Sidewalk	Far Far Mid	Y N Y Y Y N	- Commercial - Commercial - Commercial - Commercial - Commercial	Y Y Y N Y N N N N N N	N N	N Y N N N	Street Street Solar in Shelter Street Street Street Street Street Street	Y N Y N
234 235 236 237 238 239 240 241 242	819874 Montague Ave / Jenkins Ave 764851 Centre Pointe Dr / Tanger Outlet Blvd (Northside) 764864 Centre Pointe Dr / Golden Corral 819880 Centre Pointe Dr / Wetland Crossing 764659 Mail Dr / Clity Hall LI 764656 Mail Dr / Lity Hall LI 764659 Park Circle / S Rhett Ave 764679 Park Circle / F S Park Pl 819881 W. Montague Ave / Banco Rd 819885 N. Rhett Ave / Braddock Ave 764623 Misson Ave / E Montague Ave 764669 Darnt Ave / Bixby Ln	Shelter; Sidewalk; Bicycle Rack Shelter; Commercial Bench; Sidewalk Sidewalk Bench Shelter; Sidewalk Bench; Sidewalk Sidewalk Sidewalk Sidewalk Sidewalk Sidewalk Sidewalk	Far Far Mid	Y N Y Y- Y N Y- Y N Y- Y Y- Y Y- Y Y- Y	Commercial - Commercial - Commercial - Commercial - Commercial - Commercial	Y Y Y N Y N N N N N N N N N N N N N N N	N N	N Y N N N N N	Street	Y N Y N N
234 235 236 237 238 239 240 241 242 243	818974 Montague Awe / Jenkins Awe 764851 Centre Pointe Dr / Tanger Outlet Blvd (Northside) 764864 Centre Pointe Dr / Golden Corral 819880 Centre Pointe Dr / Wetland Crossing 764659 Mall Dr / Lorcoss Rd 764659 Mall Dr / Lorcoss Rd 764671 Park Circle / F Shett Ave 784679 Park Circle / F Park Pl 819881 W. Montague Awe / Banco Rd 819885 N. Rhett Awe / Braddock Ave 764669 Durant Awe / Bikby Ln 7646823 Miscon Ave / E Montague Ave 764669 Durant Ave / Bikby Ln 794808 Lawnence St / Constitution Ave	Shelter, Sidewalk, Bicycle Rack Shelter, Commercial Bench; Sidewalk Sidewalk Bench Shelter, Sidewalk Bench; Sidewalk Bench; Sidewalk Sidewalk Sidewalk Sidewalk Sidewalk	Far Far Mid	Y N Y Y Y N Y Y N Y Y N Y Y Y Y Y Y Y Y	Commercial - Commercial - Commercial - Commercial - Commercial - Commercial	Y Y Y N N N N N N Y N Y N N Y N N Y Y N N Y Y N N Y Y N N Y Y N N N Y Y N N Y Y N N Y Y N N Y Y N N Y Y N Y Y N Y Y N Y Y N Y Y N Y Y N Y Y Y N Y Y Y N Y Y Y N Y Y Y Y N Y Y Y Y Y N Y Y Y Y N Y Y Y Y Y Y Y Y Y Y Y Y Y Y Y Y Y Y Y Y	N N	N Y N N N N N N	Street Street Street Solar in Shelter Street	Y N Y N N N
234 235 236 237 238 239 240 241 242 243 244	818974 Montague Ave / Jenkins Ave 764851 Centre Pointe Dr / Tanger Outlet Blvd (Northside) 764864 Centre Pointe Dr / Mortand 818980 Centre Pointe Dr / Wetland Crossing 764659 Mail Dr / City Hall II II 764656 Mail Dr / City Hall II II 764656 Mail Dr / Larcoss Rd 764671 Park Circle / S Rhett Ave 764679 Park Circle / F Park Pl 819881 W. Montague Ave / Banco Rd 819885 N. Rhett Ave / Braddock Ave 764622 Misson Ave / E Montague Ave 764659 Unart Ave / Bixty II 794808 Lawrence St / Constitution Ave 794827 Mail Dr / City Hall II II 794808 Lawrence St / Constitution Ave	Shelter; Sidewalk; Bicycle Rack Shelter; Commercial Bench; Sidewalk Sidewalk Bench Shelter; Sidewalk Bench; Sidewalk Sidewalk Sidewalk Sidewalk Sidewalk Sidewalk Sidewalk	Far Far Mid Near	Y N N Y Y	- Commercial - Commercial - Commercial - Commercial - Commercial	Y Y Y N Y Y N N N N N N N N N N N N N N	N N N	N Y N N N N N N N	Street Street Street Solar in Shelter Street	Y N Y N N N N N
234 235 236 237 238 239 240 241 242 243 244 245	819974 Montague Ave / Jenkins Ave 764851 Centre Pointe Dr / Tanger Outlet Blvd (Northside) 764864 Centre Pointe Dr / Golden Corral 819880 Centre Pointe Dr / Wetland Crossing 764659 Mall Dr / Clary Hall 764665 Mall Dr / Larcoss Rd 764679 Park Circle / S Rhett Ave 764679 Park Circle / F Park Pl 819881 W. Montague Ave / Banco Rd 819885 N. Rhett Ave / Braddock Ave 764623 Misson Ave / E Montague Ave 764629 Darnat Ave / Bibxly Ln 794808 Lawrence St / Constitution Ave 794827 Mall Dr / City Hall Ln 7946672 Durant Ave / Bokyt	Shelter; Sidewalk; Bicycle Rack Shelter; Commercial Bench; Sidewalk Sidewalk Bench Shelter; Sidewalk Bench; Sidewalk	Far Far Mid	Y N Y Y - Y N Y Y - Y N Y Y - Y N Y Y - Y Y Y - Y Y Y Y	- Commercial - Commercial - Commercial - Commercial - Commercial	Y Y Y N Y N N N N N N N N N N N N N N N	N N	N Y N N N N N N N N	Street Street Street Solar in Shelter Street	Y N Y N N N N
234 235 236 237 238 239 240 241 242 243 244 245 246 247	818974 Montague Ave / Jenkins Ave 764851 Centre Pointe Dr / Anger Outlet Blvd (Northside) 764864 Centre Pointe Dr / Golden Corral 818980 Centre Pointe Dr / Wetland Crossing 764659 Mail Dr / City Hall II 764665 Mail Dr / City Hall II 764665 Mail Dr / Loross Rd 764671 Park Circle / F Shett Ave 764679 Park Circle / F Park Pl 819881 W. Montague Ave / Banco Rd 819885 N. Rhett Ave / Braddock Ave 764629 Misson Ave / E Montague Ave 764669 Durant Ave / Bisby Ln 794808 Lawrence Sr / Constitution Ave 794827 Miss Dr / City Hall II 764672 Durant Ave / Beadey St 8198487 W. Millian Ave / Old Pine Circle	Shelter; Sidewalk; Bicycle Rack Shelter; Commercial Bench; Sidewalk Sidewalk Bench Shelter; Sidewalk Bench; Sidewalk Sidewalk Sidewalk Sidewalk Sidewalk Sidewalk Sidewalk	Far Far Mid Near	Y N N Y Y-1 Y Y-1 Y Y-1 Y Y-1 Y Y-1 Y Y-1 Y Y Y-1 Y N N N N N N N N N N N N N N N N N N	- Commercial - Commercial - Commercial - Commercial - Commercial	Y Y Y N Y Y N N N N N N N N N N N N N N	N N N	N Y N N N N N N N N N	Street Street Solar in Shelter Street Street Street Street Street Street Street Street None Street None Street Street	Y
234 235 236 237 238 249 241 242 243 244 245 246 247 248	819974 Montague Ave / Jenkins Ave 764851 Centre Pointe Dr / Tanger Outlet Blvd (Northside) 764864 Centre Pointe Dr / Golden Corral 819880 Centre Pointe Dr / Wetland Crossing 764659 Mall Dr / City Hall II 764665 Mall Dr / Lorcoss Rd 764679 Park Circle / S Phett Ave 764679 Park Circle / S Phett Ave 764679 Park Circle / E Park Pl 819881 W. Montague Ave / Banco Rd 819885 N. Rhett Ave / Braddock Ave 764623 Misson Ave / E Montague Ave 764690 Darnat Ave / Bixby Ln 794808 Lawrence St / Constitution Ave 794827 Mall Dr / City Hall II 764672 Durant Ave / Bexby St 819847 McMillan Ave / Dekdey St 819847 McMillan Ave / Old Pine Circle 819848 McMillian Ave / Hobson Ave	Shelter; Sidewalk; Bicycle Rack Shelter; Commercial Bench; Sidewalk Sidewalk Bench Shelter; Sidewalk Bench; Sidewalk	Far Far Mid Near	Y N Y Y	- Commercial - Commercial - Commercial - Commercial - Commercial	Y Y Y N N N N N N N N N N N N N N N N N	N N N	N Y N N N N N N N N N N N N N N N N N N	Street Street Street Solar in Shelter Street	Y N Y N N N N N N N N N N N N N N N N N
234 235 236 237 238 239 240 241 242 243 244 245 246 247 248	8189874 Montague Awe / Jenkins Awe 764851 Centre Pointe Dr / Anger Outlet Blvd (Northside) 764864 Centre Pointe Dr / Golden Corral 818880 Centre Pointe Dr / Wetland Crossing 764659 Mail Dr / City Hall II 764665 Mail Dr / Lacross Rd 764671 Park Circle / S Rhett Awe 764679 Park Circle / F Bark Pl 818981 W. Montague Awe / Banco Rd 818988 N. Rhett Awe / Braddock Awe 764696 Durant Awe / Bish Charlague Awe 764696 Durant Awe / Bish Un 794808 Lawrence St / Constitution Awe 794827 Mission Awe / E Montague Awe 794827 Mail Dr / City Hall II 764672 Durant Awe / Beedey St 8189847 W. Millian Awe / Old Pine Circle 818948 M. Millian Awe / Hobson Awe 818984 M. Wellian Awe / Hobson Awe 8189849 M. Wellian Awe / Hobson Awe 8189849 T. Wellian Awe / Hobson Awe 8189849 T. Wellian Awe / Hobson Awe	Shelter; Sidewalk; Bicycle Rack Shelter; Commercial Bench; Sidewalk Sidewalk Bench Shelter; Sidewalk Bench; Sidewalk	Far Far Mid Near	Y N N Y Y Y Y N N Y Y Y Y Y Y Y Y Y Y Y	Commercial Commercial Commercial Commercial Commercial	Y Y Y N Y N N N N N N N N N N N N N N N	N N N	N Y N N N N N N N N N N N N N N N N N N	Street Street Solar in Shelter Street	Y N Y N N N N N N N N N N N N N N N N N
234 235 236 237 238 239 240 241 242 243 244 245 246 247 248 249 250	818974 Montague Ave / Jenkins Ave 764851 Centre Pointe Dr / Tanger Outlet Blvd (Northside) 764854 Centre Pointe Dr / Golden Corral 818980 Centre Pointe Dr / Wetland Crossing 764659 Mail Dr / Clary Hall 764656 Mail Dr / Clary Hall 764657 Park Circle / S Rhett Ave 764679 Park Circle / F Park Pl 819881 W. Montague Ave / Banco Rd 819881 W. Montague Ave / Banco Rd 819883 N. Rhett Ave / Braddock Ave 764623 Misson Ave / E Montague Ave 764659 Darnt Ave / Bixby Lu 7946669 Durant Ave / Bixby Lu 7948287 Mail Dr / City Hall Lu 764672 Durant Ave / Bexby Lu 764672 Durant Ave / Bexby Lu 764672 Durant Ave / Boxby Lu 764674 McMillan Ave / Old Pine Circle 819848 McMillan Ave / Old Pine Circle 819848 Turnbuill Ave / Manley Ave 818949 Turnbuil Ave / Manley Ave 819944 Prombuil Ave / Manley Ave 819944 Noisette Blvd / Cnd St N	Shelter; Sidewalk; Bicycle Rack Shelter; Commercial Bench; Sidewalk Sidewalk Bench Shelter; Sidewalk Bench; Sidewalk	Far Far Mid Near	Y N N Y Y	- Commercial - Commercial - Commercial - Commercial - Commercial - Commercial	Y Y Y N N N N N N N N N N N N N N N N N	N N N	N Y N N N N N N N N N N N N N N N N N N	Street Street Street Solar in Shelter Street	Y N Y N N N N N N N N N N N N N N N N N
234 235 236 237 238 239 240 241 242 243 244 245 246 247 248 249 250	818974 Montague Ave / Jenkins Ave 764851 Centre Pointe Dr / Tanger Outlet Blvd (Northside) 764854 Centre Pointe Dr / Golden Corral 818980 Centre Pointe Dr / Wetland Crossing 764659 Mail Dr / Clary Hall 764656 Mail Dr / Clary Hall 764657 Park Circle / S Rhett Ave 764679 Park Circle / F Park Pl 819881 W. Montague Ave / Banco Rd 819881 W. Montague Ave / Banco Rd 819883 N. Rhett Ave / Braddock Ave 764623 Misson Ave / E Montague Ave 764659 Darnt Ave / Bixby Lu 7946669 Durant Ave / Bixby Lu 7948287 Mail Dr / City Hall Lu 764672 Durant Ave / Bexby Lu 764672 Durant Ave / Bexby Lu 764672 Durant Ave / Boxby Lu 764674 McMillan Ave / Old Pine Circle 819848 McMillan Ave / Old Pine Circle 819848 Turnbuill Ave / Manley Ave 818949 Turnbuil Ave / Manley Ave 819944 Prombuil Ave / Manley Ave 819944 Noisette Blvd / Cnd St N	Shelter; Sidewalk; Bicycle Rack Shelter; Commercial Bench; Sidewalk Sidewalk Bench Shelter; Sidewalk Bench; Sidewalk	Far Far Mid Near	Y N N Y Y Y Y N N Y Y Y Y Y Y Y Y Y Y Y	- Commercial - Commercial - Commercial - Commercial - Commercial - Commercial	Y Y Y N N N N N N N N N N N N N N N N N	N N N	N Y N N N N N N N N N N N N N N N N N N	Street Street Solar in Shelter Street	Y N Y N N N N N N N N N N N N N N N N N
234 235 236 237 238 239 240 241 242 243 244 245 246 247 248 249 250	319874 Montague Awe / Jenkins Awe 768951 Centre Pointe Dr / Tanger Outlet Blvd (Northside) 768964 Centre Pointe Dr / Stage Outlet Blvd (Northside) 768964 Centre Pointe Dr / Golden Corral 819880 Centre Pointe Dr / Wetland Crossing 764059 Mail Dr / Lorcoss Rd 7640579 Park Circle / S Rehtt Awe 764079 Park Circle / E Park Pl 319881 W. Montague Awe / Banco Rd 319885 N. Rhett Awe / Braddock Awe 764656 Durant Awe / Bishot Nature Awe 764656 Durant Awe / Bishot Nature 764823 Misson Awe / E Montague Awe 764826 Durant Awe / Beskey Is 319480 S Lowence St / Constitution Awe 794827 Mail Dr / City Hall In 764672 Durant Awe / Beskey St 319847 Missilian Awe / Idb Pine Circle 319484 McMillian Awe / Idb Pine Circle 319484 McMillian Awe / Idb Pine Circle 31944 Noisette Blvd / Jand St N	Shelter; Sidewalk; Bicycle Rack Shelter; Commercial Bench; Sidewalk Sidewalk Bench Shelter; Sidewalk Bench; Sidewalk	Far Far Mid Near	Y N N Y Y	Commercial Commercial Commercial Commercial Commercial	Y Y Y N N N N N N N N N N N N N N N N N	N N N	N Y N N N N N N N N N N N N N N N N N N	Street Street Street Solar in Shelter Street	Y N Y N N N N N N N N N N N N N N N N N
234 235 236 237 238 239 240 241 242 243 244 245 246 247 248 249 250 251	818974 Montague Ave / Jenkins Ave 764851 Centre Pointe Dr / Targer Outlet Blvd (Northside) 764861 Centre Pointe Dr / Golden Corral 818980 Centre Pointe Dr / Wetland Crossing 764659 Mall Dr / City Hall II II 764665 Mall Dr / Lorcoss Rd 764679 Park Circle / S Rhett Ave 764679 Park Circle / F Park Pl 819881 W. Montague Ave / Banco Rd 819885 N. Rhett Ave / Braddock Ave 764623 Misson Ave / E Montague Ave 764623 Misson Ave / E Montague Ave 764625 Durant Ave / Bibxy II 794808 Lawrence St / Constitution Ave 794827 Mall Dr / City Hall II II 764672 Durant Ave / Besky II 819847 McMillian Ave / Old Pine Circle 819848 McMillian Ave / Hobson Ave 819849 Turnbuil Ave / Manley Ave 819944 Noisette Blvd / Jand St N 819943 Noisette Blvd / Jand St N 819943 Noisette Blvd / Jand St N 819943 Noisette Blvd / Jand St N	Shelter; Sidewalk; Bicycle Rack Shelter; Commercial Bench; Sidewalk Sidewalk Bench Shelter; Sidewalk Bench; Sidewalk	Far Far Mid Near	Y N N Y Y Y Y N N Y Y Y Y N N N N N N N	Commercial Commercial Commercial Commercial Commercial	Y Y Y N N N N N N N N N N N N N N N N N	N N N	N Y N N N N N N N N N N N N N N N N N N	Street Street Street Solar in Shelter Street	Y N Y N N N N N N N N N N N N N N N N N
234 235 236 237 238 239 240 241 242 243 244 245 246 247 248 249 250 251	319874 Montague Awe / Jenkins Awe 764851 Centre Pointe Dr / Tanger Outlet Blvd (Northside) 764864 Centre Pointe Dr / Golden Corral 819880 Centre Pointe Dr / Golden Corral 819880 Centre Pointe Dr / Wetland Crossing 764659 Mall Dr / Lorcoss Rd 764679 Park Circle / F. Berkt Awe 764679 Park Circle / F. Berkt Awe 784679 Park Circle / F. Berkt Awe 784679 Park Circle / F. Berk Pl 319881 W. Montague Awe / Banco Rd 319885 N. Rhett Awe / Braddock Awe 7646829 Misson Awe / E Montague Awe 764689 Durant Awe / Bischy Ln 974880 Lawrence St / Constitution Awe 9748827 Mall Dr / City Hall Ln 764672 Durant Awe / Bedye St 819847 McMillan Awe / Old Pine Circle 818848 McMillan Awe / Hobson Awe 819944 Noisette Blvd / Znd St N 819943 Noisette Blvd / Znd St N 764664 Virginia Awe / Bethamy St 818964 Virginia Awe / Bethamy St 818964 Virginia Awe / Bethamy St 818965 Virginia Awe / Bethamy St 8188652 Leeks Awe / Leeks Pl W	Shelter; Sidewalk; Bicycle Rack Shelter; Commercial Bench; Sidewalk Sidewalk Bench Shelter; Sidewalk Bench; Sidewalk	Far Far Mid Near	Y N N Y Y Y Y N N Y Y Y Y N N N N N N N	Commercial Commercial Commercial Commercial Commercial	Y Y Y N N N N N N N N N N N N N N N N N	N N N	N Y Y N N N N N N N N N N N N N N N N N	Street Street Solar in Shelter Street	Y N Y N N N N N N N N N N N N N N N N N
234 235 236 237 238 239 240 241 242 243 244 245 246 247 288 299 250 251 252	818974 Montague Ave / Jenkins Ave 764851 Centre Pointe Dr / Argar Outlet Blvd (Northside) 764864 Centre Pointe Dr / Golden Corral 818980 Centre Pointe Dr / Wetland Crossing 764659 Mail Dr / City Hall II. 764665 Mail Dr / City Hall II. 764665 Mail Dr / Loross Rd 764671 Park Circle / F Brett Ave 764679 Park Circle / F Park Pl 818981 W. Montague Ave / Banco Rd 818988 N. Rhett Ave / Braddock Ave 764823 Mixson Ave / E Montague Ave 764823 Mixson Ave / E Montague Ave 764820 Mixson Ave / E Montague Ave 819988 T. Rhett Ave / Broth Constitution Ave 9784827 Mail Dr / City Hall II. 764672 Durant Ave / Beadey St 818984 McMillian Ave / IOD Fine Circle 818988 McMillian Ave / IOD Fine Circle 818984 McMillian Ave / Old Pine Circle 818984 McMillian Ave / St Ave 819944 Noisette Blvd / 2nd St N 818943 Noisette Blvd / 2nd St N	Shelter; Sidewalk; Bicycle Rack Shelter; Commercial Bench; Sidewalk Sidewalk Bench Shelter; Sidewalk Bench; Sidewalk	Far Far Mid Near	Y N N Y Y	- Commercial - Commercial - Commercial - Commercial - Commercial - Commercial	Y Y Y N N N N N N N N N N N N N N N N N	N N N	N Y N N N N N N N N N N N N N N N N N N	Street Street Solar in Shelter Street None Street	Y N Y N N N N N N N N N N N N N N N N N
234 235 236 237 238 239 240 241 242 243 244 245 246 247 248 250 251 252 253	319874 Montague Awe / Jenkins Awe 764851 Centre Pointe Dr / Tanger Outlet Blvd (Northside) 764864 Centre Pointe Dr / Golden Corral 819880 Centre Pointe Dr / Golden Corral 819880 Centre Pointe Dr / Wetland Crossing 764659 Mall Dr / Lorcoss Rd 764659 Mall Dr / Lorcoss Rd 764671 Park Circle / F. Berkt Awe 764679 Park Circle / F. Park Pl 319881 W. Montague Awe / Banco Rd 319885 N. Rhett Awe / Braddock Awe 764696 Durant Awe / Bisch Corral Russel 7646829 Misson Awe / E Montague Awe 764696 Durant Awe / Bisch Un 794808 Lawrence St / Constitution Awe 794807 Mall Dr / City Hall Ln 764672 Durant Awe / Beyley St 819947 McMillian Awe / Old Pine Circle 819484 McMillian Awe / Hobson Awe 819944 Noisette Blvd / Jand St N 764664 Virginia Awe / Bethamy St 2388625 Leeks Bw/ Leeds Pl W 819873 Montague Awe / O'Hear Awe 818974 Montague Awe / O'Hear Awe 8189743 Montague Awe / O'Hear Awe 8189743 Montague Awe / O'Hear Awe 8189745 Montague Awe / O'Hear Awe	Shelter; Sidewalk; Bicycle Rack Shelter; Commercial Bench; Sidewalk Sidewalk Bench Shelter; Sidewalk Bench; Sidewalk	Far Far Mid Near	Y N N Y Y Y Y N N Y Y Y Y N N N N N N N	- Commercial - Commercial - Commercial - Commercial - Commercial - Commercial	Y Y Y N N N N N N N N N N N N N N N N N	N N N	N Y N N N N N N N N N N N N N N N N N N	Street	Y N Y N N N N N N N N N N N N N N N N N
234 235 236 237 238 239 240 241 242 243 244 245 246 247 248 250 250 251 252 253 254	818974 Montague Awe / Jenkins Awe 764851 Centre Pointe Dr / Anger Outlet Blvd (Northside) 764864 Centre Pointe Dr / Golden Corral 818980 Centre Pointe Dr / Wetland Crossing 764659 Mail Dr / City Hall II 764665 Mail Dr / City Hall II 764665 Mail Dr / Loross Rd 764679 Park Circle / F Shett Awe 764679 Park Circle / F Park Pl 818981 W. Montague Awe / Banco Rd 818988 N. Rhett Awe / Braddock Awe 764629 Misson Awe / E Montague Awe 764639 Durant Awe / Bishot Lin 794808 Lawrence Sr / Constitution Ave 794827 Missi Dr / City Hall II 764672 Durant Awe / Beadey St 818984 McMillian Awe / Old Pine Circle 818984 McMillian Awe / Old Pine Circle 818984 McMillian Awe / Old Pine Circle 818984 McMillian Awe / Both Pine Awe 818994 Noisette Blvd / 2nd St N 764664 Virginia Awe / Bethamy St 2888625 Leeds Awe / Leeds Pl W 818973 Noisette Blvd / 2nd St N 764664 Virginia Ave / Bethamy St 818973 F Montague Awe / O'Hear Ave 818975 E Montague Awe / O'Hear Ave	Shelter; Sidewalk; Bicycle Rack Shelter; Commercial Bench; Sidewalk Sidewalk Bench Shelter; Sidewalk Bench; Sidewalk	Far Far Mid Near	Y N N Y Y-1 Y Y Y-1 Y N N N N N N N N N Y N N N N Y N N N N N N N N N N N N N N N N N N N N	- Commercial - Commercial - Commercial - Commercial - Commercial - Commercial	Y Y Y N N N N N N N N N N N N N N N N N	N N N	N Y N N N N N N N N N N N N N N N N N N	Street	Y N Y N N N N N N N N N N N N N N N N N
234 235 236 237 238 239 240 241 242 243 244 245 246 247 248 255 251 252 253 255 255 258	319874 Montague Awe / Jenkins Awe 764851 Centre Pointe Dr / Tanger Outlet Blvd (Northside) 764864 Centre Pointe Dr / Golden Corral 819880 Centre Pointe Dr / Wetland Crossing 764659 Mall Dr / Lorcoss Rd 764659 Mall Dr / Lorcoss Rd 764679 Park Circle / F Shett Awe 784679 Park Circle / F Shett Awe 784679 Park Circle / F Bark Pl 819881 W. Montague Awe / Banco Rd 819885 N. Rhett Awe / Braddock Awe 764669 Durant Awe / Bikby Ln 794822 Misson Awe / E Montague Awe 764669 Durant Awe / Rosting Wetland Russel 7948821 Mall Dr / City Hall Ln 794872 Mall Dr / City Hall Ln 764672 Durant Awe / Bedey St 819847 McMillan Awe / Jolde Pine Circle 819848 McMillian Awe / Jolde Pine Circle 819948 Noisette Blvd / Znd St N 819943 Noisette Blvd / Znd St N 819943 Noisette Blvd / Znd St N 819943 Noisette Blvd / Znd St N 818987 McMntague Awe / Cete Br W 818973 Montague Awe / O'Hear Awe 818973 Montague Awe / O'Hear Awe 818974 Noisette Blvd / Znd St N 8189875 E Montague Awe / O'Hear Awe 818975 E Montague Awe / O'Hear Awe 818975 E Montague Awe / O'Hear Awe 8189785 Montague Awe / O'Hear Awe 81997880800 Montague Awe / O'Hear Awe 81997880800 Montague Awe / O'Hear Awe 819978800 Montague Awe / O'Hear Awe 819978800 Montague Awe / O'Hear Awe 819978800 Montague Awe / Upolpon Rd	Shelter, Sidewalk, Birycle Rack Shelter, Commercial Bench; Sidewalk Sidewalk Bench Shelter; Sidewalk Bench; Sidewalk	Far Far Mid Near	Y N N Y Y	- Commercial - Commercial - Commercial - Commercial - Commercial - Commercial	Y Y Y N N N N N N N N N N N N N N N N N	N N N	N Y N N N N N N N N N N N N N N N N N N	Street	Y N Y N N N N N N N N N N N N N N N N N
234 235 236 237 238 239 240 241 242 243 244 245 266 27 28 29 250 251 252 253 254 255 257 258	818987 Montague Awe / Jenkins Awe 764851 Centre Pointe Dr / Anger Outlet Blvd (Northside) 764864 Centre Pointe Dr / Golden Corral 818880 Centre Pointe Dr / Golden Corral 818880 Centre Pointe Dr / Wetland Crossing 764659 Mail Dr / Clary Hall 764665 Mail Dr / Clary Hall 764667 Park Circle / F Shett Ave 764679 Park Circle / F Park Pl 818981 W. Montague Awe / Banco Rd 818985 N. Rhett Ave / Braddock Ave 764629 Misson Awe / E Montague Ave 764659 Durant Ave / Bloth Clary Law 764669 Durant Ave / Bloth Lin 764672 Durant Ave / Beddey St 818984 McMillan Ave / Old Pine Circle 818984 Noisette Blvd / Znd St N 764664 Virginia Ave / Bethany St 819934 Noisette Blvd / Znd St N 764664 Virginia Ave / Bethany St 8189873 Montague Ave / O'Hear Ave 8189873 Montague Ave / O'Hear Ave 8189875 E Montague Ave / O'Hear Ave 818981 K Rivers Ave / Morningide Dr 7988181 K Rivers Ave / Morningide Dr	Shelter; Sidewalk; Bicycle Rack Shelter; Commercial Bench; Sidewalk Bench Shelter; Sidewalk Bench; Sidewalk Bench; Sidewalk	Far Far Mid Near	Y N N Y Y-V-V-Y Y N-V-V-V-Y N N N N N N N N N N N N N N N N N N N	- Commercial	Y Y Y N N N N N N N N N N N N N N N N N	N N N	N Y N N N N N N N N N N N N N N N N N N	Street None Street Street	Y N Y N N N N N N N N N N N N N N N N N
234 235 236 237 238 239 240 241 242 243 244 245 246 247 248 250 251 252 253 255 257 258 258	319874 Montague Awe / Jenkins Awe 764851 Centre Pointe Dr / Tanger Outlet Blvd (Northside) 764864 Centre Pointe Dr / Golden Corral 819880 Centre Pointe Dr / Wetland Crossing 764659 Mall Dr / Lorcoss Rd 764659 Mall Dr / Lorcoss Rd 764679 Park Circle / F Bent Awe 784679 Park Circle / F Bent Awe 784680 Montague Awe 784680 Montague Awe 784682 Misson Awe / E Montague Awe 7846826 Misson Awe / E Montague Awe 7846827 Mall Dr / City Hall Ln 7948827 Mall Dr / City Hall Ln 794887 Mall Dr / City Hall Ln 784672 Durant Awe / Bedye St 319947 McMillan Awe / Old Pine Circle 319948 Noisette Bivd / Znd St N 319949 Turnbull Ave / Manley Awe 319949 Turnbull Ave / Manley Awe 319949 Turnbull Ave / Manley Awe 319949 Turnbull Ave / Bethamy St 3288625 Leeds Awe / Leeds Fi W 319873 Montague Awe / O'Hear Awe 319875 E Montague Awe / O'Hear Awe 319943 Montague Awe / Upjohn Rd 789111 Rivers Awe / Morningside Dr	Shelter, Sidewalk, Birycle Rack Shelter, Commercial Bench; Sidewalk Sidewalk Bench Shelter, Sidewalk Bench; Sidewalk	Far Far Mid Near	Y N Y Y Y Y Y Y Y Y Y Y Y Y Y Y Y Y Y Y	Commercial Commercial Commercial Commercial Commercial	Y Y Y N N N N N N N N N N N N N N N N N	N N N	N Y Y N N N N N N N N N N N N N N N N N	Street	Y N N Y N N N N N N N N N N N N N N N N
234 235 236 237 238 239 240 241 242 243 244 245 250 251 252 253 254 255 257 258 259 260 261	818987 Montague Awe / Jenkins Awe 764851 Centre Pointe Dr / Anger Outlet Blvd (Northside) 764864 Centre Pointe Dr / Golden Corral 818880 Centre Pointe Dr / Wetland Crossing 764659 Mail Dr / Loross Rd 764679 Park Circle / S Rhett Awe 764679 Park Circle / S Rhett Awe 764679 Park Circle / F Bark Pl 818981 W. Montague Awe / Banco Rd 819885 N. Rhett Awe / Braddock Awe 764682 Misson Awe / E Montague Awe 764686 Durant Awe / Bibdy Ln 794808 Lawrence St / Constitution Awe 794807 Lawrence St / Constitution Awe 198827 Misslin Awe / Job Pine Circle 819848 McMillian Awe / Jol Pine Circle 819848 McMillian Awe / Jol Pine Circle 819848 McMillian Awe / Jol Pine Circle 819849 Tor Misslin Awe / Spanill Awe 819944 Noisette Blvd / Jand St N 764664 Virginia Awe / Bethamy St 2388652 Leeds Awe / Leeds P IW 819873 Montague Awe / O'Hear Awe 818987 Montague Awe / O'Hear Awe 818981 Tor Montague Awe / O'Hear Awe 818981 Rivers Awe / Morningside Dr 794826 Tanger Outlet Blvd / International Blvd 794826 Tanger Outlet Blvd / International Blvd 794826 Tanger Outlet Blvd / International Blvd	Shelter; Sidewalk; Bicycle Rack Shelter; Commercial Bench; Sidewalk Sidewalk Bench Shelter; Sidewalk Bench; Sidewalk	Far Far Mid Near	Y N N Y Y Y Y Y N N Y Y N N N Y N N N N	Commercial Commercial Commercial Commercial Commercial Commercial	Y Y Y N N N N N N N N N N N N N N N N N	N N N	N Y Y N N N N N N N N N N N N N N N N N	Street None Street	Y N Y N N N N N N N N N N N N N N N N N
234 235 236 236 237 238 239 240 241 242 243 245 246 247 248 259 255 257 258 259 260	818987 Montague Awe / Jenkins Awe 764851 Centre Pointe Dr / Anger Outlet Blvd (Northside) 764864 Centre Pointe Dr / Golden Corral 818880 Centre Pointe Dr / Wetland Crossing 764659 Mail Dr / Loross Rd 764679 Park Circle / S Rhett Awe 764679 Park Circle / S Rhett Awe 764679 Park Circle / F Bark Pl 818981 W. Montague Awe / Banco Rd 819885 N. Rhett Awe / Braddock Awe 764682 Misson Awe / E Montague Awe 764686 Durant Awe / Bibdy Ln 794808 Lawrence St / Constitution Awe 794807 Lawrence St / Constitution Awe 198827 Misslin Awe / Job Pine Circle 819848 McMillian Awe / Jol Pine Circle 819848 McMillian Awe / Jol Pine Circle 819848 McMillian Awe / Jol Pine Circle 819849 Tor Misslin Awe / Spanill Awe 819944 Noisette Blvd / Jand St N 764664 Virginia Awe / Bethamy St 2388652 Leeds Awe / Leeds P IW 819873 Montague Awe / O'Hear Awe 818987 Montague Awe / O'Hear Awe 818981 Tor Montague Awe / O'Hear Awe 818981 Rivers Awe / Morningside Dr 794826 Tanger Outlet Blvd / International Blvd 794826 Tanger Outlet Blvd / International Blvd 794826 Tanger Outlet Blvd / International Blvd	Shelter, Sidewalk, Birycle Rack Shelter, Commercial Bench; Sidewalk Sidewalk Bench Shelter, Sidewalk Bench; Sidewalk	Far Far Mid Near	Y N Y Y Y Y Y Y Y Y Y Y Y Y Y Y Y Y Y Y	Commercial Commercial Commercial Commercial Commercial Commercial	Y Y Y N N N N N N N N N N N N N N N N N	N N N	N Y Y N N N N N N N N N N N N N N N N N	Street	Y N N Y N N N N N N N N N N N N N N N N
234 235 246 237 238 239 240 241 242 243 245 246 247 248 250 251 252 253 254 255 257 258 259 260	818974 Montague Ave / Jenkins Ave 764851 Centre Pointe Dr / Tanger Outlet Blvd (Northside) 764864 Centre Pointe Dr / Brager Outlet Blvd (Northside) 764866 Centre Pointe Dr / Golden Corral 818980 Centre Pointe Dr / Wetland Crossing 764659 Mail Dr / City Hall III 764665 Mail Dr / City Hall III 764665 Mail Dr / Larcoss Rd 764671 Park Circle / F Brett Ave 764679 Park Circle / F Park Pl 8139881 W. Montague Ave / Banco Rd 819885 N. Rhett Ave / Braddock Ave 764823 Misson Ave / E Montague Ave 764623 Misson Ave / E Montague Ave 764623 Misson Ave / Constitution Ave 794828 Mail Dr / City Hall III 764672 Durant Ave / Boxpt III 764673 Durant Ave / Boxpt III 764673 Durant Ave / Boxpt III 818984 McMillian Ave / I Old Pine Circle 818984 McMillian Ave / I Old Pine Circle 818984 McMillian Ave / I Old Pine Circle 818984 McMillian Ave / Gethany St 818994 Noisette Bivd / 2nd St N 8189943 Noisette Bivd / 2nd St N 8189943 Noisette Bivd / 2nd St N 8189743 Noisette Bivd / 2nd St N 8189743 Noisette Bivd / 2nd St N 818975 E Montague Ave / O'Hear Ave 818975 E Montague Ave / O'Hear Ave 818975 E Montague Ave / O'Hear Ave 818975 T Montague Ave / Upjohn Rd 789111 Rivers Ave / Morningside Dr 794828 Mail Dr / Larcos Rd	Shelter; Sidewalk; Bicycle Rack Shelter; Commercial Bench; Sidewalk Sidewalk Bench Shelter; Sidewalk Bench; Sidewalk	Far Far Mid Near	Y N N Y Y Y Y Y N N Y Y N N N Y N N N N	Commercial Commercial Commercial Commercial Commercial Commercial Commercial	Y Y Y N N N N N N N N N N N N N N N N N	N N N	N Y Y N N N N N N N N N N N N N N N N N	Street None Street	Y N Y N N N N N N N N N N N N N N N N N
234 235 236 237 238 239 240 241 242 243 245 247 248 249 250 251 252 253 257 258 259 260 261	819874 Montague Awe / Jenkins Awe 764851 Centre Pointe Dr / Tanger Outlet Blvd (Northside) 764864 Centre Pointe Dr / Golden Corral 819880 Centre Pointe Dr / Golden Corral 819880 Centre Pointe Dr / Golden Crossing 764659 Mail Dr / Lorcoss Rd 764679 Park Circle / S Rehtt Awe 764679 Park Circle / S Rehtt Awe 764679 Park Circle / E Park Pl 819881 W. Montague Awe / Banco Rd 819885 N. Rhett Awe / Braddock Awe 764659 Durant Awe / Braddock Awe 764656 Durant Awe / Bishby Ln 794808 Lawrence St / Constitution Awe 794827 Mail Dr / City Hall Ln 764672 Durant Awe / Beedey St 819847 Memillan Awe / I Old Pine Circle 819848 McMillian Awe / I Old Pine Circle 819848 McMillian Awe / Old Pine Circle 819849 Turnbull Awe / Manley Awe 819944 Noisette Blvd / Znd St N 764664 Virginia Awe / Bethamy St 8288625 Leeds Awe / Leeds Pl W 818973 Montague Awe / O'Hear Awe 819914 Noisette Blvd / Johd St N 794830 Montague Awe / O'Hear Awe 819375 E Montague Awe / O'Hear Awe 819311 Rivers Awe / Morningside Dr 794821 Tanger Outlet Blvd / International Blvd 794828 Mall Dr / Locross Rd 794838 Let Montague Awe / Spruill Awe 8194831 Bill Rows Awe / Morningside Dr 794828 Mall Dr / Locross Rd 794838 Let Montague Awe / Spruil Red 8794828 Mall Dr / Locross Rd 794838 Mall Dr / Locross Rd 794838 Let Montague Awe / Park Pl E	Shelter; Sidewalk; Bicycle Rack Shelter; Commercial Bench; Sidewalk Bench Shelter; Sidewalk Bench; Sidewalk Bench; Sidewalk	Far Far Mid Near	Y N N Y Y	Commercial Commercial Commercial Commercial Commercial Commercial Commercial	Y Y Y N N N N N N N N N N N N N N N N N	N N N	N Y Y N N N N N N N N N N N N N N N N N	Street	Y N N Y N N N N N N N N N N N N N N N N
234 235 236 237 238 239 240 241 242 243 244 245 246 247 248 249 250 251 252 253 254 255 255 257 258 259 260 261 262	818974 Montague Awe / Jenkins Awe 764851 Centre Pointe Dr / Argar Outlet Blvd (Northside) 764864 Centre Pointe Dr / Golden Corral 818980 Centre Pointe Dr / Welfand Crossing 764659 Mail Dr / City Hall III 764665 Mail Dr / City Hall III 764665 Mail Dr / Larcoss Rd 764679 Park Circle / F Brett Ave 764679 Park Circle / F Brett Ave 764679 Park Circle / F Park Pl 818981 W. Montague Awe / Banco Rd 818985 N. Rhett Awe / Braddock Awe 764823 Mixson Awe / E Montague Ave 764629 Durant Ave / Bixby In 794808 Lawrence Sr / Constitution Ave 794827 Mail Dr / City Hall III 764672 Durant Ave / Bexdey St 818948 McMillian Ave / Jold Pine Circle 818948 McMillian Ave / Stray Ne 818944 Noisette Bivd / 2nd St N 818943 Noisette Bivd / 2nd St N 818943 Noisette Bivd / 2nd St N 818943 Noisette Bivd / 2nd St N 8189473 Montague Ave / O'Hear Ave 8189575 E Montague Ave / O'Hear Ave 8189575 E Montague Ave / O'Hear Ave 8189575 E Montague Ave / O'Hear Ave 8189511 Rivers Ave / Morningue Or / Park Pl E 794828 Mail Dr / Larcoss Rd 794821 Tanger Outlet Bivd / Hotel Rd 794821 Tanger Outlet Bivd / Hotel Rd 794831 E Montague Ave / Park Pl E 798111 Rivers Ave / Park Pl E	Shelter; Sidewalk; Bicycle Rack Shelter; Commercial Bench; Sidewalk Bench Shelter; Sidewalk Bench; Sidewalk Bench; Sidewalk	Far Far Mid Near	Y N N Y Y	Commercial Commercial Commercial Commercial Commercial Commercial Commercial	Y Y Y N N N N N N N N N N N N N N N N N	N N N	N Y Y N N N N N N N N N N N N N N N N N	Street	Y N Y N N N N N N N N N N N N N N N N N
234 235 236 237 237 238 239 240 241 242 243 244 245 245 255 257 258 259 260 260 261 262 263	319874 Montague Awe / Jenkins Awe 764851 Centre Pointe Dr / Tanger Outlet Blvd (Northside) 764864 Centre Pointe Dr / Golden Corral 819880 Centre Pointe Dr / Golden Corral 764659 Mail Dr / Lorcoss Rd 764659 Mail Dr / Lorcoss Rd 764679 Park Circle / F Shett Awe 764679 Park Circle / F Shett Awe 764679 Park Circle / F Bark Pl 319881 W. Montague Awe / Banco Rd 319885 N. Rhett Awe / Braddock Awe 764669 Durant Awe / Bishoy Ln 764823 Misson Awe / E Montague Awe 764669 Durant Awe / Bishoy Ln 794808 Lawrence St / Constitution Awe 794827 Mail Dr / City Hall Ln 764672 Durant Awe / Beeley St 319847 McMillian Ave / Old Pine Circle 319848 McMillian Ave / Old Pine Circle 319848 McMillian Ave / Old Pine Circle 319849 Turbulli Ave / Manley Awe 319944 Noisette Blvd / Znd St N 764664 Virginia Awe / Bethamy St 2386625 Leeks Awe / Leeds Pl W 318973 Montague Awe / O'Hear Awe 3189875 E Montague Awe / O'Hear Awe 3189875 E Montague Awe / O'Hear Awe 3189875 E Montague Awe / O'Hear Awe 3189875 I Romtague Awe / O'Hear Awe 3189875 I Romtague Awe / O'Hear Awe 3189875 I Romtague Awe / O'Hear Awe 3189875 I Montague Awe / O'Hear Awe 3189875 I Romtague Awe / O'Hear Awe 3198111 Rivers Awe / Morningside Dr 794826 Tanger Outlet Blvd / International Blvd 794826 Tanger Outlet Blvd / International Blvd 794828 Mail Dr / Lacross Rd 794831 I Montague Awe / Park Pl E 798110 W. Montague Awe / Park Pl E 798110 W. Montague Awe / Park Pl E 798110 W. Montague Rawe / Park Pl E 798110 W. Montague Rawe / Ar Arco Ln (McDonald's) 318967 N. Rhett Awe and Marquis Rd	Shelter; Sidewalk, Bicycle Rack Shelter; Commercial Bench; Sidewalk Bench Shelter; Sidewalk Bench; Sidewalk Bench; Sidewalk	Far Mid Near Far	Y N Y Y Y Y Y N Y Y N N N Y N N Y N N Y N N Y N N Y N N Y N N Y N N N N Y N N N N N N N N N N N N N N N N N N N N	Commercial Commercial Commercial Commercial Commercial Commercial	Y Y Y N N N N N N N N N N N N N N N N N	N N N	N Y Y N N N N N N N N N N N N N N N N N	Street	Y N N Y N N N N N N N N N N N N N N N N
234 235 236 237 238 239 240 241 242 243 244 245 246 247 248 250 251 252 253 254 255 252 253 254 255 252 253 254 255 256 257 258 259 260 261 261 262 263 264 265 265 265 265 265 265 265 265 265 265	818987 Montague Awe / Jenkins Awe 764851 Centre Pointe Dr / Anger Outlet Blvd (Northside) 764864 Centre Pointe Dr / Golden Corral 818980 Centre Pointe Dr / Golden Corral 818980 Centre Pointe Dr / Wetland Crossing 764659 Mail Dr / City Hall II 764665 Mail Dr / City Hall II 764665 Mail Dr / Loross Rd 764679 Park Circle / F Brett Awe 764679 Park Circle / F Park Pl 818981 W. Montague Awe / Banco Rd 818988 N. Rhett Awe / Braddock Awe 764629 Misson Awe / E Montague Awe 764669 Durant Awe / Bishot Lin 794808 Lawrence Sr / Constitution Ave 794827 Misson Awe / E Montague Awe 764669 Durant Awe / Bishot Lin 764672 Durant Awe / Beadey St 818948 McMillian Awe / Old Pine Circle 818948 McMillian Awe / Old Pine Circle 818948 McMillian Awe / Hobson Awe 818944 Noisette Blwd / Jand St N 764664 Virginia Awe / Bethamy St 288652 Leeds Awe / Leeds Rf W 818973 Noisette Blwd / Jand St N 764664 Virginia Awe / Bethamy St 288652 Leeds Awe / Leeds Rf W 818973 Montague Awe / O'Hear Awe 818973 F Montague Awe / O'Hear Awe 818973 F Montague Awe / O'Hear Awe 818911 Rivers Awe / Morningside Dr 9794824 Tanger Outlet Blwd / International Blwd 9794826 Mail Dr / Lacross Rd 9794831 E Montague Awe / Park Pl E 9798110 W. Montague Awe / Park Pl E 9798110 N. Montague Awe / Park Pl E	Shelter; Sidewalk; Bicycle Rack Shelter; Commercial Bench; Sidewalk Bench Shelter; Sidewalk Bench; Sidewalk Bench; Sidewalk	Far Far Mid Near	Y N N Y Y	Commercial Commercial Commercial Commercial Commercial Commercial Commercial Commercial	Y Y Y N N N N N N N N N N N N N N N N N	N N N	N Y Y Y N N N N N N N N N N N N N N N N	Street	Y N Y N N N N N N N N N N N N N N N N N
234 235 236 237 238 239 240 241 242 243 244 245 246 247 248 255 257 258 259 259 260 261 262 263 264 265	818987 Montague Awe / Jenkins Awe 764851 Centre Pointe Dr / Tanger Outlet Blvd (Northside) 764864 Centre Pointe Dr / Golden Corral 819880 Centre Pointe Dr / Golden Corral 819880 Centre Pointe Dr / Golden Corral 764659 Mall Dr / Lorcoss Rd 764659 Mall Dr / Lorcoss Rd 764671 Park Circle / F. Berkt Ave 764679 Park Circle / F. Berkt Ave 764679 Park Circle / F. Berkt Ave 764679 Park Circle / F. Berkt Ave 764669 Burant Ave / Banco Rd 819885 N. Rhett Ave / Braddock Ave 7646829 Misson Ave / E Montague Ave 7646869 Durant Ave / Beldey St 819847 Mall Dr / City Hall Ln 764672 Durant Ave / Beldey St 819847 McMillan Ave / Old Pine Circle 819848 McMillan Ave / Old Pine Circle 819848 McMillan Ave / Hobson Ave 819944 Noisette Blvd / Jrad St N 764664 Virginia Ave / Berthamy St 819943 Noisette Blvd / Jrad St N 764664 Virginia Ave / Berthamy St 819867 Serbeste Blvd / Jrad St N 819943 Noisette Blvd / Jrad St N 819873 Montague Ave / O'Hear Ave 819943 Montague Ave / O'Hear Ave 819943 Noisette Blvd / Jrad St N 819875 E Montague Ave / O'Hear Ave 819948 Tanger Outlet Blvd / International Blvd 794826 Tanger Outlet Blvd / International Blvd 794826 Tanger Outlet Blvd / Horten Rd 794827 Mall Dr / Lorcoss Rd 794830 Montague Ave / Park Pt E 798110 W. Montague Rve / N Arco Ln (McDonald's) 813967 N. Rhett Ave and Marquis Rd 764450 Morrison Dr / Komens	Shelter, Sidewalk, Bicycle Rack Shelter, Commercial Bench; Sidewalk Sidewalk Bench Shelter, Sidewalk Bench; Sidewalk	Far Mid Near Far	Y N Y Y Y Y Y Y Y Y Y Y Y N N Y Y N N Y Y N N Y Y N N Y Y N N Y Y N N Y Y N N Y Y N N Y N N Y N N Y N N Y N N Y N N Y N N Y N N Y N N Y N N Y N N Y N N Y N N Y N N Y N N Y N N Y N N Y N N Y N N Y N N Y N N Y N N Y N N Y N N Y N N Y N N Y N N Y N N Y N N Y Y N N Y Y N N Y Y N N Y Y N N Y Y N N Y Y N N Y Y N N Y Y N N Y Y N N Y Y N N Y Y N N Y Y N N Y Y N Y Y N Y N Y Y N Y Y N Y Y N Y Y N Y Y N Y Y N Y Y N Y Y N Y Y N Y Y N Y Y N Y Y N Y Y N Y Y N Y Y N Y Y N Y Y N Y Y N Y Y N Y Y N Y Y N Y Y N Y Y N Y Y N Y Y N Y Y N Y Y N Y Y N Y Y N Y Y N Y Y N Y Y N Y Y N Y Y N Y Y N Y Y N Y Y N Y Y N Y Y N Y Y N Y Y N Y Y N Y Y N Y Y N Y Y N Y Y N Y Y N Y Y N Y Y N Y Y N Y Y N Y Y N Y Y N Y Y N Y Y N Y Y N Y Y N Y Y N Y Y N Y Y N Y Y N Y Y N Y Y N Y Y N Y Y N Y Y N Y Y N Y Y N Y Y N Y Y N Y Y N Y Y N Y Y N Y Y N Y Y N Y Y N Y Y N Y Y N Y Y N Y Y N Y Y N Y Y N Y Y N Y Y N Y Y N Y Y N Y Y N Y Y N Y Y N Y Y N Y Y N Y Y N Y Y N Y Y N Y Y N Y Y N Y Y N Y Y N Y Y N Y Y N Y Y N Y Y N Y Y N Y Y N Y Y N Y Y N Y Y N Y Y N Y Y N Y Y N Y Y N Y Y N Y Y N Y Y N Y Y N Y Y N Y Y N Y Y N Y Y N Y Y N Y Y N Y Y N Y Y N Y Y N Y Y N Y Y N Y Y N Y Y N Y Y N Y Y N Y Y N Y Y N Y Y N Y Y N Y Y N Y Y N Y Y N Y Y N Y Y N Y Y N Y Y N Y N Y Y N Y Y N Y Y N Y Y N Y Y N Y Y N Y Y N Y Y N Y Y N Y Y N Y N Y Y N Y Y N Y Y N Y Y N Y Y N Y Y N Y Y N Y Y N Y Y N Y Y N Y N Y Y N Y Y N Y Y N Y Y N Y Y N Y Y N Y Y N Y Y N Y Y N Y Y N Y Y N Y Y N Y Y N Y Y N Y Y N Y Y N Y Y N Y Y N Y Y N Y Y N Y Y N Y Y N Y Y N Y Y N Y Y N Y Y N Y Y N Y Y N Y Y N Y Y N Y Y N Y Y N Y Y N Y Y N Y N Y Y N Y Y N Y Y N Y Y N Y Y N Y Y N Y Y N Y Y N Y Y N Y Y N Y Y N Y Y N Y Y N Y Y N Y Y N Y Y N Y Y N Y Y N Y N Y Y N Y Y N Y Y N Y Y N Y Y N Y Y N Y Y N Y Y N Y Y N Y Y N Y N Y Y N Y Y N Y Y N Y Y N Y Y N Y Y N Y Y N Y Y N Y Y N Y Y N Y N Y Y N Y Y N Y Y N Y Y N Y Y N Y Y N Y Y N Y Y N Y Y N Y Y N Y Y N Y Y N Y Y N Y Y N Y Y N Y Y N Y Y N Y Y N Y Y N Y Y N Y Y N Y Y N Y Y N Y Y N Y Y N Y Y Y N Y Y N Y Y N Y Y N Y Y Y Y N Y Y N Y Y Y N Y Y Y Y Y Y Y Y Y Y Y Y Y Y Y Y Y Y Y Y	Commercial Commercial Commercial Commercial Commercial Commercial	Y Y Y N N N N N N N N N N N N N N N N N	N N N	N Y Y N N N N N N N N N N N N N N N N N	Street	Y N N Y N N N N N N N N N N N N N N N N
234 235 236 237 238 239 240 241 242 243 244 245 246 247 248 249 250 251 252 253 254 255 257 258 260 261 262 263 264 265 266 267 266	818987 Montague Awe / Jenkins Awe 764851 Centre Pointe Dr / Anger Outlet Blvd (Northside) 764864 Centre Pointe Dr / Golden Corral 818980 Centre Pointe Dr / Golden Corral 818980 Centre Pointe Dr / Wetland Crossing 764659 Mail Dr / Clary Hall 764656 Mail Dr / Clary Hall 764656 Mail Dr / Loross Rd 764671 Park Circle / F Shett Awe 764679 Park Circle / F Park Pl 818981 W. Montague Awe / Banco Rd 818985 N. Rhett Awe / Braddock Awe 764629 Durant Awe / Braddock Awe 764629 Durant Awe / Braddock Awe 764629 Durant Awe / Bisch Lawrence St / Constitution Ave 794827 Millson Awe / E Montague Awe 764669 Durant Awe / Beddey St 818940 Lawrence St / Constitution Ave 794827 Mail Dr / City Hall In 764672 Durant Awe / Beddey St 818944 Molifian Awe / Old Pine Circle 818948 McMillian Awe / Old Pine Circle 818948 McMillian Awe / Hobson Awe 818944 Noisette Blvd / 2nd St N 764664 Virginia Awe / Bethany St 2388625 Leeds Ave / Leeds Pl W 818973 Noisette Blvd / 2nd St N 764664 Virginia Ave / Bethany St 2388625 Leeds Ave / Olyohn Rd 818973 Montague Ave / O'Hear Ave 818973 F Montague Ave / O'Hear Ave 818973 F Montague Ave / Uplohn Rd 794826 Tanger Outlet Blvd / International Blvd 794826 Mail Dr / Lacross Rd 794831 E Montague Ave / Park Pl E 794828 Mail Dr / Lacross Rd 794831 E Montague Ave / Park Pl E 794828 Mail Dr / Lacross Rd 794831 E Montague Ave / Park Pl E 794826 Mail Dr / Lacross Rd 794831 E Montague Ave / Park Pl E 794826 Mail Dr / Lacross Rd 794831 E Montague Ave / Park Pl E 794831 E Montague Ave / Park Pl E 794831 E Montague Ave / Park Pl E 794831 F Montague Ave / Park Pl E 794831 Montague Ave / Park Pl E 794831 Montague Ave / Park Pl E 794831 E Montague Ave / Park Pl E 794831 Montague Ave / Park Pl E 794831 E Montague Ave / Park Pl E 794831 Montague Ave / Park Pl E	Shelter; Sidewalk; Bicycle Rack Shelter; Commercial Bench; Sidewalk Sidewalk Bench Shelter; Sidewalk Bench; Sidewalk	Far Mid Near Far	Y N N Y Y	Commercial Commercial Commercial Commercial Commercial Commercial Commercial	Y Y Y N N N N N N N N N N N N N N N N N	N N N	N Y Y Y N N N N N N N N N N N N N N N N	Street	Y N Y N N N N N N N N N N N N N N N N N
234 235 236 237 238 239 240 241 242 243 244 245 247 248 249 250 251 252 253 254 265 266 266 267 268	818987 Montague Awe / Jenkins Awe 764851 Centre Pointe Dr / Anger Outlet Blvd (Northside) 764864 Centre Pointe Dr / Golden Corral 819880 Centre Pointe Dr / Golden Corral 819880 Centre Pointe Dr / Wetland Crossing 764659 Mall Dr / Loross Rd 764659 Mall Dr / Loross Rd 764679 Park Circle / F. Berkt Awe 764679 Park Circle / F. Berkt Awe 764679 Park Circle / F. Berkt Awe 764679 Park Circle / F. Berk Pl 8139881 W. Rhontague Awe / Banco Rd 8139885 N. Rhett Awe / Braddock Awe 7646829 Misson Awe / E Montague Awe 764689 Durant Awe / Bekby Ln 9748822 Mall Dr / City Hall Ln 764672 Durant Awe / Bekley St 813947 McMillian Awe / Old Pine Circle 813948 McMillian Awe / Old Pine Circle 813948 McMillian Awe / Hobson Awe 813944 Noisette Blwd / Ind St N 764664 Virginia Awe / Bethamy St 813947 Noisette Blwd / Jand St N 764664 Virginia Awe / Menley Awe 8139943 Noisette Blwd / Jand St N 764664 Virginia Awe / Bethamy St 813987 S Montague Awe / Old Piner Awe 813974 Montague Awe / Old Piner Awe 813974 Montague Awe / Old Piner Awe 813975 Montague Awe / Old Piner Awe 813975 E Montague Awe / Old Piner Awe 813975 E Montague Awe / Old Piner Awe 813975 E Montague Awe / Poliplon Rd 794821 Mall Dr / Lacross Rd 974828 Mall Dr / Lacross Rd 974828 Mall Dr / Lacross Rd 764450 Morrison Dr / Romeny St 764461 Morrison Dr / Brigade St 7644520 Spruil Awe	Shelter, Sidewalk, Birycle Rack Shelter, Commercial Bench; Sidewalk Sidewalk Bench Shelter, Sidewalk Bench; Sidewalk	Far Mid Near Far	Y N N Y Y Y N N N Y N N Y N N Y N N Y N N Y N N Y N N Y N N N Y N N N Y N N N Y N N N Y N N N Y N N N Y N N N N Y N N N N N N N N N N N N N N N N N N N N	Commercial Commercial Commercial Commercial Commercial Commercial Commercial	Y Y Y N N N N N N N N N N N N N N N N N	N N N	N Y Y N N N N N N N N N N N N N N N N N	Street	Y N N Y N N N N N N N N N N N N N N N N
234 235 236 237 238 239 240 241 242 243 244 245 247 248 249 250 251 252 253 254 265 266 266 267 268	818987 Montague Awe / Jenkins Awe 764851 Centre Pointe Dr / Anger Outlet Blvd (Northside) 764864 Centre Pointe Dr / Golden Corral 818880 Centre Pointe Dr / Golden Corral 818800 Centre Pointe Dr / Wetland Crossing 764659 Mail Dr / Lorcoss Rd 764679 Park Circle / S Rhett Awe 764679 Park Circle / F Brett Awe 764823 Mixson Awe / E Montague Awe 764682 Mixson Awe / E Montague Awe 764689 Durant Awe / Bisbty Ln 764682 Durant Awe / Beddey St 819842 Mail Dr / City Hall Ln 764672 Durant Awe / Beddey St 819847 Millian Awe / Old Pine Circle 819848 McMillian Awe / Old Pine Circle 819848 McMillian Awe / Old Pine Circle 819849 Turbull Awe / Manley Awe 819944 Noisette Blvd / Znd St N 764664 Virginia Awe / Bethany St 2388625 Leefa Swe / Leeds P IW 819873 Montague Awe / O'Hear Awe 818975 E Montague Awe / O'Hear Awe 818975 E Montague Awe / O'Hear Awe 818971 Rivers Awe / Montague Ave / Upjohn Rd 794826 Tanger Outlet Blvd / International Blvd 794828 Mall Dr / Lorcoss Rd 794830 Montague Awe / Park PI E 798110 W. Montague Awe / Park PI E 798110 W. Montague Awe / Park PI E 798131 Nerves Awe / Morningde Dr 794828 Tanger Outlet Blvd / International Blvd 794828 Tanger Outlet Blvd / International Blvd 794828 Mall Dr / Lorcoss Rd 794830 Montague Awe / Park PI E 7981310 W. Montague Save / Park PI E 7981310 W. Montague Save / Park PI E 7981311 River Soveeband Awe 81966525 Sprulli Awe / Little Awe 764525 Sprulli Awe / Little Awe 764525 Sprulli Awe / Little Awe	Shelter; Sidewalk; Bicycle Rack Shelter; Commercial Bench; Sidewalk Sidewalk Bench Shelter; Sidewalk Bench; Sidewalk	Far Mid Near Far	Y N N Y Y	Commercial Commercial Commercial Commercial Commercial Commercial Commercial	Y Y Y N N N N N N N N N N N N N N N N N	N N N	N Y Y N N N N N N N N N N N N N N N N N	Street	Y N Y N N N N N N N N N N N N N N N N N

764539 Spruill Ave / Stromboli Ave	Bike Lane; Sidewalk		Y N	N			N Stre		N
764544 Spruill Ave / Burton Ln	Bike Lane; Sidewalk		Y N	N			N Stre		Y
764551 Spruill Ave / English St	Shelter; Stone Bench; Bike Lane; Sidewalk	Mid	Y Y- Donated	N		N	Y Sola	ar on bus stop sign post	Y
75 764555 Spruill Ave / Baxter St	Bike Lane; Sidewalk		Y N	N			N Stre		Y
76 764578 North Carolina Ave / Calvert St	Gazebo; Wooden Bench; Sidewalk		Y Y	N			N Stre	eet	N
7 764589 North Carolina Ave / Success St	Sidewalk		Y N	N			N Stre		N
78 764605 North Carolina Ave / Reynolds Ave	Bench; Sidewalk	Near	Y Y	N	Υ	N	N Stre	eet	N
9 764618 Montague Ave / Fargo St	Sidewalk		Y N	N			N Stre	eet	N
764862 Morrison Dr / Meeting St	Bike Lane: Sidewalk		Y N	N			N Stre		N
794825 International Blvd / I-526E Entrance (Southside)	Commercial Bench; Sidewalk		Y Y- Commerc				N Nor		V
794822 International Blvd / Boeing	Shelter: Sidewalk		Y N	N N					, , , , , , , , , , , , , , , , , , ,
							Y Stre		T
794833 International Blvd / I-526 EB (Northside)	Commercial Bench; Sidewalk		Y Y- Commerc				N Nor		N
800689 Montague Ave / Dorchester Rd	Sidewalk, Bench	Mid	Y Y- Commerc	ıl N	N	N	N Nor		Y
5 2394992 McMillan Ave / St John St			N				N Stre		Unknov
86 800846 Spruill Ave / Echo Ave	Bike Lane; Sidewalk		Y N	N			N Stre	eet	N
87 807731 Reynolds Ave / N Atlantic Ave	Wooden Bench; Sidewalk	Mid	Y Y- Donated	Y	N	N	N Stre	eet	Y
88 807732 Reynolds Ave / Spruill Ave	Sidewalk		Y N	N			N Stre	eet	N
89 819924 International Blvd / Darius Rucker Blvd							N Nor		N
819925 Emmett I. Davis Jr. Ave / Firestone Rd	Sidewalk		Y N	N			N Stre	eet	٧
11 819926 W. Montague Ave / Calvin St	Sidework						N Nor		N N
764691 Charleston International Airport	Shelter, Sidewalk		Y N	N				e Mounted	N N
764566 Dorchester Rd / Lexington Ave SB	Sidewalk		Y N	N N			N Stre		N
764572 Dorchester Rd / Leeds Ave	Sidewalk		Y N	N			N Stre		N
789047 Dorchester Rd / Bonds Ave SB	Sidewalk		Y N	N			N Stre		N
798145 Dorchester Rd / Leeds Ave SB (at Shelter)	Shelter; Sidewalk		Y N	N			Y Stre		Υ
7 2501527 Dorchester Rd / Veneer Ave			N				N Stre		Unkno
8 819869 Dorchester Rd / Transfer St			N				N Stre	eet	N
9 764377 Columbus St / America St	Shelter; Sidewalk		Y N	N			Y Nor	ne	N
764802 Morrison Dr / Stuart St	Shelter; Sidewalk		Y N	N			Y Nor		Y
11 764863 Columbus St / Drake St	Sidewalk		Y N	N N			N Stre		N N
12 764865 Morrison Dr / Jackson St (Sanders-Clyde Elementary)	Sidewalk		Y N	N N				e Mounted	V V
764583 Reynolds Ave / Ottawa Ave	Sidewalk		Y N	N N			N Stre		N N
	SideWdlK		r N	IN					
									N
764861 Morrison Dr / Stuart St	Sidewalk	Mid	Y N	N		N	N Nor		N
794782 Morrison Dr / Charleston County Magistrate Courts	Sidewalk		Y N	N			N Stre		N
794783 Morrison Dr / Romney St	Sidewalk		Y N	N			N Stre		N
National Properties of the National Properties o	Bike Lane; Sidewalk		Y N	N			N Nor		N
9 794786 Spruill Ave / Little Ave	Bike Lane		N N	N			N Stre	eet	N
0 794787 Spruill Ave / Groveland Ave	Bike Lane	Mid	N N	N	N	N		ar on bus stop sign post	N
1 794788 Spruill Ave / Echo Ave	Bike Lane		N N	N			N Nor		N
2 794789 Spruill Ave / Riverview Ave	Sidewalk: Bike Lane		Y N	N N			N Nor		N
13 794791 Spruiii Ave / Stromboli Ave			Y N	N N					N N
	Bike Lane; Sidewalk	F	r N						N
4 794792 Spruill Ave / Burton Ln	Bench; Sidewalk; Bike Lane	Far	Y Y	N	N	N		ar on bus stop sign post	N
5 794798 Spruill Ave / English St	Sidewalk; Bike Lane		Y N	N			N Stre		N
6 794800 Spruill Ave / Baxter St	Bike Lane	Mid	N N	N	N	N	N Sola	ar on bus stop sign post	Υ
7 794804 North Carolina Ave / Calvert St	Sidewalk		Y N	N			N Stre	eet	N
8 794809 North Carolina Ave / Success St	Sidewalk		Y N	N			N Stre		N
9 794817 North Carolina Ave / Reynolds Ave	Bench; Sidewalk	Far	Y Y	N	Υ	N	N Sola	ar on bus stop sign post	N
794823 Montague Ave / Fargo St	Sidewalk		Y N	N			N Nor		N
1 794834 Morrison Dr / Meeting St	Sidewalk		Y N	N			N Stre		N
22 819922 W. Montague Ave / Calvin St	Sidewalk		Y N	N N			N Nor		N
8 19923 Emmett I. Davis Jr. Ave / Firestone Rd	Sidewalk		Y N	N N			N Stre		N
3 819923 Emmett I. Davis Jr. Ave / Firestone Rd 4 764570 Dorchester Rd / SC Vocational Rehab Center	Sidewalk Shelter: Sidewalk	Mid			V				N
		Mid	Y Y	N	Υ			ar in Shelter	Y
789049 Dorchester Rd / Oscar Johnson Dr	Sidewalk		Y N	N			N Stre		Y
789052 Dorchester Rd / Montague Ave (before intersection)	Sidewalk	Near	Y N	N		N		ar on bus stop sign post	Y
798142 Dorchester Rd / Ranger Dr NB	Sidewalk		Y N	N			N Stre		N
18 764346 Mary St / America St	Sidewalk		Y N	N			N Stre	eet	Y
9 798915 America St / Columbus St	Sidewalk		Y N	N			N Nor		Υ
764858 America St / Reid St	Sidewalk		Y N	N			N Stre		N
764859 Columbus St / Drake St	Sidewalk		Y N	N N			N Nor		N
12 764581 Dorchester Rd / Larchmont Dr	Sidewalk	Mid	Y N	N N	N	N		ar on bus stop sign post	N
764587 Dorchester Rd / Bon Aire Blvd	Sidewalk	Near	Y N	IN V	N N	N N			N N
764587 Dorchester Rd / Bon Aire Bivd 764591 Dorchester Rd / Oak Ridge Plaza	Sidewalk Bench: Sidewalk	wear	r N	Y N	N	N	N Sola	ar on bus stop sign post	N N
			T Y				14 1401		
764594 Dorchester Rd / Montague Ave	Sidewalk		Y N	N Y			N Nor		N
764600 Dorchester Rd / Evanston Blvd	Bench; Sidewalk	Far	Y Y	Υ	Υ	N	N Sola	ar on bus stop sign post	Y
764611 Dorchester Rd / Trailwood Dr	Shelter; Commercial Bench; Sidewalk	Near	Y Y- Commerc		Υ	N		ar on bus stop sign post	Υ
88 764621 Dorchester Rd / Gwinnett St	Bench; Sidewalk	Mid	Y Y	N	Υ	N		ar on bus stop sign post	Υ
9 764628 Dorchester Rd / Leslie St	Bench, Sidewalk	Far	Y Y	N	Υ	N	N Sola	ar on bus stop sign post	Υ
10 764640 Dorchester Rd / Michaux Pkwy	Sidewalk	Near	Y N	N	N	N	N Sola	ar on bus stop sign post	N
11 764652 Dorchester Rd / Great Oak Dr	Shelter: Sidewalk	Mid	Y N	N	Υ	N	Y Sola	ar in Shelter	Υ
12 764666 Dorchester Rd / Hanniford Dr	Sidewalk	Mid	Y N	N	N N	N		ar on bus stop sign post	N N
3 764685 Dorchester Rd / Lake Ashley Park	Sidewalk	Mid	Y N	N N	N	N		ar on bus stop sign post	N
14 764692 Dorchester Rd / Apartment Blvd	Shelter: Sidewalk	Far	Y N	V	N N	N N		ar in Shelter	v
15 764696 Dorchester Rd / Apartment Bivd	Shelter; Sidewalk Shelter; Sidewalk	Mid	ı IN	N N	Y	N N		ar in Shelter	ı V
16 764706 Dorchester Rd / Lambs Rd	Commercial Bench: Sidewalk	iviiu	1 N		ı	IN			
	Commercial Bench; SideWalk		Y Y- Commerc	il N					N
764713 Dorchester Rd / Cross County Rd	er 1						N Nor		N
18 764724 Dorchester Rd / Lowell Dr	Shelter	Mid	Y N	N	Υ	N		ar in Shelter	Y
19 764727 Dorchester Rd / Foxwood Dr	Shelter	Near	Y N	N	Υ	N		ar in Shelter	Υ
60 764728 Dorchester Rd / Parkgate Dr	Sidewalk; Bench; Bicycle Rack; Bus Pull-off Lane	Mid	Y Y	N	Υ	Υ	N Nor		N
1 764733 Dorchester Rd / Archdale Blvd	Commercial Bench	Near	N Y- Commerc	il N	N	N	N Sola	ar on bus stop sign post	Υ
2 764741 Ashley Phosphate Rd / Dorchester Rd	Sidewalk	Near	Y N	N	N	N	N Sola	ar on bus stop sign post	Y
3 764743 Ashley Phosphate Rd / Patriot Blvd	Commercial Bench; Sidewalk; Crosswalk	Near	Y Y- Commerc		N	N	N Sola	ar on bus stop sign post	Υ
4 764747 Ashley Phosphate Rd / Dorchester Manor Blvd	Sidewalk	Mid	Y N	N	N N	N	N Sole	ar on bus stop sign post	N
55 764748 Ashlev Phosphate Rd / Windsor Hill Dr	Shelter: Bench: Crosswalk: Sidewalk	Far	Y Y	Y	Y	N N		ar in Shelter	v
		Far Near		Y Y					Y V
	Shelter; Sidewalk; Crosswalk				Y	N		ar in Shelter	Y
764752 Ashley Phosphate Rd / Plantation Rd	Commercial Bench; Sidewalk	Mid	Y Y- Commerc		N	N	N Stre		N
764756 Ashley Phosphate Rd / Brandywine Rd	Shelter; Sidewalk	Near	Y N	N	Υ	N	Y Sola	ar in Shelter	Υ
9 764758 Ashley Phosphate Rd / N Spartan Blvd	Commercial Bench; Sidewalk		Y Y- Commerc	il N			N Stre	eet	N
				I N			N Stre		N
764759 Ashley Phosphate Rd / Stall Rd	Commercial Bench; Sidewalk		Y Y- Commerc	II N			IN SLIE	eet	

362										
	764762 Northwoods Blvd / Ashley Phosphate Rd							N	Street	N
363	764764 Northwoods Blvd / Lowes	Commercial Benches			Y- Commercial	N		N	Street	N
	764767 Northwoods Blvd / Carolina Ice Palace				N	N	N	N N	Solar on bus stop sign post	N
365	764769 Rivers Ave @ BB&T		Mid	N	N	N	Υ	N N	Street	Υ
366	764770 Northwoods Mall							N	Street	N
367	764774 Greenridge Rd / Rivers Ave	Shelter; Sidewalk, Bicycle Rack	Near	Υ	Y- Commercial	N	Υ	Y Y	Solar in Shelter	Υ
368	800693 Dorchester Rd / Park Forest Pkwy	Sidewalk			N	N	N	N N	Solar on bus stop sign post	N
369	764777 S Antler Dr / Otranto Rd	Shelter; Sidewalk	Mid		N	N	Υ	N Y	Solar on bus stop sign post	Υ
370	807758 N. Charleston SuperStop on Cosgrove Ave	Sidewalk			N	N		N	Street	Υ
371	799178 Dorchester Rd / Patriot Blvd SB		Far	N	N	Υ	N	N N	Solar on bus stop sign post	N
372	799179 Dorchester Rd / Air Force Base Gate	Commercial Bench; Sidewalk		Υ	Y- Commercial	N		N	None	Υ
373	764595 Dorchester Rd / Olivia Dr	Bench		N	Υ	Υ	Υ	N N	Solar on bus stop sign post	Υ
374	764619 Dorchester Rd / Gwinnett St NB	Sidewalk	Mid	Υ	N	N	N	N N	Solar on bus stop sign post	N
375	764670 Dorchester Rd / El Cheapo	Bench		N	Υ	N		N	None	N
376	764717 Dorchester Rd / Cross County Rd	Commercial Bench	Near	N	Y- Commercial	N	N	N N	Solar on bus stop sign post	N
377	764730 Dorchester Rd / Ruff Rd		Mid	N	N	N	N	N N	Solar on bus stop sign post	Υ
378	764740 Dorchester Rd / Park Forest Pkwy	Shelter		N	N	N		ν	None	v
379	764751 Ashley Phosphate Rd / Peppermill Pkwy	Sidewalk, Bench		v	v	N		N	Street	N N
	764755 Ashley Phosphate Rd / Cross County Rd	Commercial Bench: Sidewalk		v	Y- Commercial	N		N N	Street	N
381	764766 Northwoods Blvd / Holiday Inn Express	Commercial Bench			Y- Commercial	N		N N	None	N
382	764766 Northwoods Bivd / Holiday IIIII Express 764875 Otranto Rd / Rivers Ave	Sidewalk; Bus Pull-off Lane; Commercial Bench		V	Y- Commercial	N		N N	None	V
	789050 Dorchester Rd / Larchmont Dr	Sidewark, bus rainon tane, commercial bench			Commercial			N N	None	N N
	789051 Dorchester Rd / Scarsdale Ave	Commercial Bench: Sidewalk		v	Y- Commercial			N N	None	N N
384					Y- Commercial Y- Commercial	N	N			N
385	789053 Dorchester Rd / Trailwood Dr	Commercial Bench; Sidewalk	Near		Y- Commercial Y- Commercial	N N	N	N N	Solar on bus stop sign post	T V
	789055 Dorchester Rd / Michaux Pkwy	Commercial Bench						N	None	Y
387	789054 Dorchester Rd / Leslie St	Sidewalk			N	N		N N	Street	N
	789056 Dorchester Rd / Great Oak Dr	Bench	Mid	N	Y	N	Υ	N N	Solar on bus stop sign post	N
389	789057 Dorchester Rd / Reserve at Ashley River	Bench; Sidewalk		Y	Υ	N		N	None	N
390	789058 Dorchester Rd / Lambs Elementary School	Shelter		N	N	N		Y	Solar in Shelter	Y
	789059 Dorchester Rd / Hunley Park							N	None	N
	789061 Dorchester Rd / Lowell Dr	Bench		N	Y	N	Υ	N N	Solar on bus stop sign post	Υ
393	789062 Dorchester Rd / Purcell St	Shelter; Sidewalk	Near		N	Υ	N	N Y	Solar in Shelter	Υ
	789063 Dorchester Rd / Franchise St				N	N	N	N N	Solar on bus stop sign post	Υ
395	789064 Burger King @ Ashley Phosphate Rd / Dorchester Rd	Commercial Bench; Sidewalk	Mid	Υ	Y- Commercial	N	N	N N	Solar on bus stop sign post	Υ
396	789065 Ashley Phosphate Rd / Lincoln Patriot Blvd	Bench, Sidewalk	Near	Υ	Υ	Υ	Υ	N N	Solar on bus stop sign post	Y
397	789066 Ashley Phosphate Rd / University Dr	Sidewalk	Mid	Υ	N	N	N	N N	Solar on bus stop sign post	N
398	789067 Ashley Phosphate Rd / Windsor Hill Dr	Sidewalk: Crosswalk	Near	Υ	N	Υ	N	N N	Solar on bus stop sign post	N
399	789068 Ashley Phosphate Rd / Pepperidge Dr	Sidewalk: Crosswalk		Y	N	Y		N N	None	N
400	789070 Ashley Phosphate Rd / E Spartan Blvd	Commercial Bench; Sidewalk		Y	Y- Commercial	N		N	None	N
401	789071 Ashley Phosphate Rd / Stall Rd	Commercial Bench; Sidewalk; Crosswalk			Y- Commercial	V		N N	Street	N
402	789072 Northwoods Blvd / Ashley Phosphate Rd	commercial benefit statewark, crosswark			Commercial			N N	Street	N
	789073 Northwoods Blvd / Home Depot	Commercial Bench: Sidewalk		Y	Y- Commercial	N		N N	Street	N
404	789074 Northwoods Blvd @ BB&T Bank	Commercial bench, Sidewalk			N .	14		N N	Street	N
	789075 Northwoods Mall				IN			N N	None	N
405	764703 Dorchester Rd / W Hill Blvd NB	Commercial Bench	Near	N	Y- Commercial	N	N			
	764735 Dorchester Rd / Patriot Blvd NB	Commercial Bench	Near	N	Y- Commercial	N	N	N N	Solar on bus stop sign post	N Unknown
		ALL								
	764632 Tanger Outlet Blvd / International Blvd	Sidewalk	Mid		N	N	N	N N	Solar on bus stop sign post	N
409	764644 Tanger Outlet Blvd / Hotel Rd	Sidewalk			N	N		N	Street	N
410	764684 Park Circle / E Montague Ave	Commercial Bench; Sidewalk		Υ	Y- Commercial	N		N	Street	N
411						N	N	N N		
411	764715 Remount Rd / Attaway St	Sidewalk	Far	Υ	N	14			Solar on bus stop sign post	N
412	2320183 Ashley Phosphate Rd / Pepperdam Ave		Far	Υ	IN			N	None	N N
412	2320183 Ashley Phosphate Rd / Pepperdam Ave 764822 Remount Rd / Flanders Ave	Sidewalk		Y	N	N				
412 413	2320183 Ashley Phosphate Rd / Pepperdam Ave		Far	Υ	N N			N	None	N
412 413 414	2320183 Ashley Phosphate Rd / Pepperdam Ave 764822 Remount Rd / Flanders Ave	Sidewalk		Y Y	N	N	N	N N	None Street	N N
412 413 414 415 416	2320183 Ashley Phosphate Rd / Pepperdam Ave 764822 Remount Rd / Flanders Ave 2382745 King St / Poplar St 798685 Remount Rd / Leiderman St 819898 N. Rhett Ave / Sunner Ave	Sidewalk Sidewalk	Far	Y Y Y	N N	N N		N N N N N N N N N N	None Street Street Solar on bus stop sign post Street	N N
412 413 414 415 416 417	2320183 Ashley Phosphate Rd / Pepperdam Ave 764822 Remount Rd / Flanders Ave 2382745 King St / Poplar St 798655 Remount Rd / Leiderman St 819898 N. Rhett Ave / Sumner Ave 819900 Spruill Ave / Bedey	Sidewalk Sidewalk	Far	Y Y Y	N N N	N N		N N N N N N	None Street Street Solar on bus stop sign post	N N N Y
412 413 414 415 416 417	2320183 Ashley Phosphate Rd / Pepperdam Ave 764822 Remount Rd / Flanders Ave 2382745 King St / Poplar St 798685 Remount Rd / Leiderman St 819898 N. Rhett Ave / Sunner Ave	Sidewalk Sidewalk	Far	Y Y Y	N N N	N N		N N N N N N N N N N	None Street Street Solar on bus stop sign post Street	N N N Y
412 413 414 415 416 417 418	2320183 Ashley Phosphate Rd / Pepperdam Ave 764822 Remount Rd / Flanders Ave 2382745 King St / Poplar St 798685 Remount Rd / Leiderman St 819898 N. Rhett Ave / Sumner Ave 819900 Spruill Ave / Bexley 819901 Spruill Ave / Guillah Ave 819902 Spruill Ave / McMillian Ave	Sidewalk Sidewalk	Far Mid	Y Y Y	N N N N	N N N		N N N N N N N N N N N N N N N N N N N	None Street Street Solar on bus stop sign post Street Street	N N N Y N
412 413 414 415 416 417 418	2320183 Ashley Phosphate Rd / Pepperdam Ave 764822 Remount Rd / Flanders Ave 2382745 King St / Poplar St 798685 Remount Rd / Leiderman St 819898 N. Rhett Ave / Sumner Ave 819900 Spruill Ave / Bexley 819901 Spruill Ave / Guillah Ave 819902 Spruill Ave / McMillian Ave	Sidewalk Sidewalk Sidewalk	Far Mid	Y Y Y	N N N N N Y- Donated	N N		N N N N N N N N N N N N N N N N N N N	None Street Street Solar on bus stop sign post Street Street	N N N N Y N N
412 413 414 415 416 417 418 419	2320183 Ashley Phosphate Rd / Pepperdam Ave 754822 Remount Rd / Flanders Ave 2382745 King St / Poplar St 798655 Remount Rd / Leiderman St 819989 N. Rhett Ave / Sumner Ave 819908 O Spruill Ave / Beeley 819901 Spruill Ave / Gullah Ave 819902 Spruill Ave / Gullah Ave 819902 Spruill Ave / McMillan Ave	Sidewalk Sidewalk Sidewalk	Far Mid	Y Y Y	N N N N N Y- Donated	N N N		N N N N N N N N N N N N N N N N N N N	None Street Street Solar on bus stop sign post Street Street Street Street Street Street	N N N N Y N N N
412 413 414 415 416 417 418 419 420	2320183 Ashley Phosphate Rd / Pepperdam Ave 764822 Remount Rd / Flanders Ave 2382745 King St / Poplar St 798685 Remount Rd / Leiderman St 819989 N. Rhett Awe / Sunner Ave 819990 Spruill Ave / Boeley 819901 Spruill Ave / Gullah Ave 819902 Spruill Ave / McMillan Ave 819903 Spruill Ave / McMillan Ave 819903 Spruill Ave / Cogrove Ave 819905 Remount Rd / Corner Ave	Sidewalk Sidewalk Sidewalk Sidewalk	Far Mid	Y Y Y	N N N N N Y- Donated	N N N	N	N N N N N N N N N N	None Street Street Solar on bus stop sign post Street Street Street Street	N N N N Y N N N N N N N N N N
412 413 414 415 416 417 418 419 420 421	2320183 Ashley Phosphate Rd / Pepperdam Ave 764822 Remount Rd / Flanders Ave 2382745 King St / Poplar St 798658 Remount Rd / Leiderman St 819985 N. Rhett Ave / Sumner Ave 819903 Spruill Ave / Besley 819901 Spruill Ave / Busley 819901 Spruill Ave / Gulfah Ave 819902 Spruill Ave / McMillan Ave 819905 Spruill Ave / Corgrove Ave 819905 Remount Rd / Corner Ave	Sidewalk Sidewalk Sidewalk Sidewalk Sidewalk Sidewalk	Far Mid	Y Y Y	N N N N N Y- Donated N	N N N	N	N N N N N N N N N N	None Street Street Solar on bus stop sign post Street	N N N N Y Y N N N N N N N N N N N N N N
412 413 414 415 416 417 418 419 420 421 422 423	2320183 Ashley Phosphate Rd / Pepperdam Ave 764822 Remount Rd / Flanders Ave 2382745 King St / Poplar St 7988685 Remount Rd / Leiderman St 819989 N. Rhett Awe / Sunner Ave 819900 Spruill Ave / Gwell Ave 819900 Spruill Ave / Gwell Ave 819900 Spruill Ave / McMillan Ave 819900 Spruill Ave / Coogrove Ave 819900 Spruill Ave / Coogrove Ave 819900 Semount Rd / Corner Ave 819900 Remount Rd / Corner Ave 819900 Remount Rd / Corner Ave	Sidewalk Sidewalk Sidewalk Sidewalk Sidewalk	Far Mid	Y Y Y	N N N N N N Y- Donated N	N N N	N	N N N N N N N N N N	None Street Street Solar on bus stop sign post Street	N N N Y Y N N N N N N N N N N N N N N N
412 413 414 415 416 417 418 419 420 421 422 423 423	2320183 Ashley Phosphate Rd / Pepperdam Ave 764822 Remount Rd / Flanders Ave 2382745 King St / Poplar St 798685 Remount Rd / Leiderman St 819985 N. Rhett Ave / Sumner Ave 819990 Spruill Ave / Bexley 819901 Spruill Ave / Buskey 819901 Spruill Ave / Gulfah Ave 819902 Spruill Ave / Coulfah Ave 819903 Spruill Ave / Corner Ave 819905 Remount Rd / Corner Ave 819908 Remount Rd / Veamans Hall Rd 819911 Spruill Ave / Busit Ave 819912 Mall Dr / Rivers Ave	Sidewalk Sidewalk Sidewalk Sidewalk Sidewalk Sidewalk Sidewalk Sidewalk Sidewalk	Far Mid	Y Y Y Y Y Y Y	N N N N N N N N N N N N N N N N N N N	N N N N	N	N N N N N N N N N N	None Street Street Solar on bus stop sign post Street	N N N N Y Y N N N N N N N N N N N N N N
412 413 414 415 416 417 418 419 420 421 422 423 424 425		Sidewalk	Far Mid Mid	Y Y Y Y Y Y Y Y Y Y Y Y Y Y Y Y Y Y Y	N N N N N Y- Donated N	N N N	N N	N	None Street Street Solar on bus stop sign post Street	N N N Y Y N N N N N N N N N N N N N N N
412 413 414 415 416 417 418 419 420 421 422 423 424 425 425	2320183 Ashley Phosphate Rd / Pepperdam Ave 764822 Remount Rd / Flanders Ave 2382745 King St / Poplar St 798685 Remount Rd / Leiderman St 8199868 Sin Rhett Ave / Sumner Ave 819900 Spruill Ave / Bedley 819900 Spruill Ave / Gullah Ave 819900 Spruill Ave / McMillian Ave 819902 Spruill Ave / McMillian Ave 819903 Spruill Ave / Cosgrove Ave 819903 Spruill Ave / Cosgrove Ave 819905 Remount Rd / Corner Ave 819907 Remount Rd / Famans Hall Rd 819911 Spruill Ave / Bulst Ave 819912 Mall Dr / Rivers Ave 764658 Centre Pointe Dr / Tanger Outlet Blvd (Southside) 7646469 Spruill Ave / Boulder St	Sidewalk	Far Mid Mid	Y Y Y Y Y Y Y Y Y Y Y Y Y Y Y Y Y Y Y	N N N N N N N N N N N N N N N N N N N	N N N N	N	N	None Street Street Solar on bus stop sign post Street	N N N Y N N N N N N N N Unknown Y Y
412 413 414 415 416 417 418 419 420 421 422 423 424 425 426 427	2320183 Ashley Phosphate Rd / Pepperdam Ave 764822 Remount Rd / Flanders Ave 2382745 King St / Poplar St 798655 Remount Rd / Leiderman St 819980 N. Rhett Ave / Summer Ave 819900 Spruill Ave / Beeley 819901 Spruill Ave / Gullah Ave 819902 Spruill Ave / Gullah Ave 819903 Spruill Ave / Gwillah Ave 819903 Spruill Ave / Corgrove Ave 819905 Remount Rd / Corner Ave 819905 Remount Rd / Famans Hall Rd 819901 Spruill Ave / Bulst Ave	Sidewalk	Far Mid Mid Mid	Y Y Y Y Y Y Y Y Y Y Y Y Y Y Y Y Y Y Y	N N N N N N N Y-Donated N N N N N N N N N N N N N N N N N N N	N N N N N N N	N N	N	None Street Street Solar on bus stop sign post Street Solar on bus stop sign post Street	N N N Y N N N N N N N Unknown Y Y Y N
412 413 414 415 416 417 418 419 420 421 422 423 424 425 426 427 427 428	2320183 Ashley Phosphate Rd / Pepperdam Ave 764822 Remount Rd / Flanders Ave 2382745 King St / Poplar St 798685 Remount Rd / Leiderman St 8198085 N. Rhett Ave / Sumner Ave 819900 Spruill Ave / Bedley 819901 Spruill Ave / Gullah Ave 819901 Spruill Ave / McMillian Ave 819902 Spruill Ave / McMillian Ave 819903 Spruill Ave / Cosgrove Ave 819903 Spruill Ave / Cosgrove Ave 819905 Remount Rd / Comer Ave 819905 Remount Rd / Fomans Hall Rd 819911 Spruill Ave / Bulst Ave 819912 Mall Dr / Rivers Ave 764695 Centre Pointe Dr / Tanger Outlet Blvd (Southside) 7646495 Spruill Ave / Bulst Ave 81964695 Spruill Ave / Budsey St 7646653 Centre Pointe Dr / Wetland Crossing	Sidewalk Bike Lane; Sidewalk Bike Lane; Sidewalk	Far Mid Mid Mid Near	Y Y Y Y Y Y Y Y Y Y Y Y Y Y N N Y Y N N N N N N N N N N N N N N N N N N N N	N N N N N N N N N N N N N N N N N N N	N N N N N N N N N N N N N N N N N N N	N N N N	N	None Street Street Solar on bus stop sign post Street	N N N Y Y N N N N N N N N N N N N N N N
412 413 414 415 416 417 418 419 420 421 422 423 424 425 426 427 427 428 429 429	2320183 Ashley Phosphate Rd / Pepperdam Ave 764822 Remount Rd / Flanders Ave 2382745 King St / Poplar St 798658 Remount Rd / Leiderman St 819980 N. Rhett Ave / Sumner Ave 819900 Spruill Ave / Besley 819901 Spruill Ave / Guslin Ave 819901 Spruill Ave / Guslin Ave 819902 Spruill Ave / McMillan Ave 819903 Spruill Ave / Cosgrove Ave 819903 Spruill Ave / Cosgrove Ave 819905 Remount Rd / Corner Ave 819909 Remount Rd / Famans Hall Rd 819901 Spruill Pr Rivers Ave 764656 Centre Pointe Dr / Tanger Outlet Bivd (Southside) 764656 Centre Pointe Dr / Wetland Crossing 764663 Spruill Ave / Busit Ave 8764721 Remount Rd / Wetland Crossing 764721 Remount Rd / Memans Rd / Memans Rd / Pr Avera Ave	Sidewalk Bite Lane; Sidewalk Bite Lane; Sidewalk Bite Lane Bench, Sidewalk	Far Mid Mid Mid Near Near	Y Y Y Y Y Y Y Y Y Y Y Y Y Y Y Y Y Y Y	N N N N N N N Y- Donated N N N N N N N N N N N N N N N N N N N	N N N N N N N N N N N N N N N N N N N	N N N N	N	None Street Street Solar on bus stop sign post Street Solar on bus stop sign post Street	N N N Y N N N N N N N Unknown Y Y N N N N N N N N N N N N N N N N N
412 413 414 415 416 417 418 419 420 421 422 423 424 425 426 427 428 429 430		Sidewalk Bike Lane; Sidewalk Bike Lane; Sidewalk Sidewalk Sidewalk Sidewalk Sidewalk Sidewalk Sidewalk Sidewalk Sidewalk	Far Mid Mid Mid Mear Near	Y Y Y Y Y Y Y Y Y Y Y Y Y Y Y Y Y Y Y	N N N N N N N N N N N N N N N N N N N	N N N N N N N N N N N N N N N N N N N	N N N N	N	None Street Street Solar on bus stop sign post Street Solar on bus stop sign post Street Street Solar on bus stop sign post Street Street Street Street Street Street Street Street Solar on bus stop sign post	N N N Y Y N N N N N N N N N N N N N N N
412 413 414 415 416 417 418 419 420 421 422 423 424 425 426 427 428 429 430 431	2320183 Ashley Phosphate Rd / Pepperdam Ave 764822 Remount Rd / Flanders Ave 2382745 King St / Poplar St 798655 Remount Rd / Leiderman St 819908 N. Rhett Ave / Sumner Ave 819908 Spruill Ave / Bealey 819901 Spruill Ave / Gustlan Ave 819901 Spruill Ave / Gustlan Ave 819903 Spruill Ave / Cosgrove Ave 819903 Spruill Ave / Cosgrove Ave 819903 Spruill Ave / Cosgrove Ave 819905 Remount Rd / Corner Ave 819909 Remount Rd / Forman Hall Rd 819911 Spruill Ave / Busit Ave 819912 Mall Dr / Rivers Ave 764652 Centre Pointe Dr / Tanger Outlet Bivd (Southside) 764664 Spruill Ave / Busit Ave 819654 Centre Pointe Dr / Wetland Crossing 764665 Spruill Ave / Busit Ave 764721 Remount Rd / Murray Ave 764721 Remount Rd / Murray Ave 764721 Remount Rd / Murray Ave 764748 International Bivd / Centre Pointe Dr	Sidewalk	Far Mid Mid Mid Near Near	Y Y Y Y Y Y Y Y Y Y Y Y Y Y Y Y Y Y Y	N N N N N N N Y- Donated N N N N N N N N N N N N N N N N N N N	N N N N N N N N N N N N N N N N N N N	N N N N	N	None Street Street Solar on bus stop sign post Street Solar on bus stop sign post Street Solar on bus stop sign post Solar on bus stop sign post Solar in bus stop sign post Solar in Shelter	N N N Y N N N N N N N Unknown Y Y Y Y V N N N N N N N N N N N N N N N
412 413 414 415 416 417 418 419 420 421 422 423 424 425 426 427 428 429 430 431 431		Sidewalk Bike Lane; Sidewalk Bike Lane; Sidewalk Sidewalk Sidewalk Sidewalk Sidewalk Sidewalk Sidewalk Sidewalk Sidewalk	Far Mid Mid Mid Near Near	Y Y Y Y Y Y Y Y Y Y Y Y Y Y Y Y Y Y Y	N N N N N N N N N N N N N N N N N N N	N N N N N N N N N N N N N N N N N N N	N N N N	N	None Street Street Solar on bus stop sign post Street Solar on bus stop sign post Street Solar on bus stop sign post Solar in Shelter Street	N N N Y Y Unknown N N N N N N N N N N N N N N N N N N N
412 413 414 415 416 417 418 419 420 421 422 423 424 425 425 426 427 428 429 430 431	2320183 Ashley Phosphate Rd / Pepperdam Ave 764822 Remount Rd / Flanders Ave 2382745 King St / Poplar St 798655 Remount Rd / Leiderman St 819985 N. Rhett Ave / Sumner Ave 819900 Spruill Ave / Gullah Ave 819901 Spruill Ave / Gullah Ave 819901 Spruill Ave / Gullah Ave 819902 Spruill Ave / Confer Ave 819903 Spruill Ave / Confer Ave 819905 Remount Rd / Corner Ave 819905 Remount Rd / Corner Ave 819906 Remount Rd / Formans Hall Rd 819911 Spruill Ave / Bulst Ave 819910 Ave / Bulst Ave 819912 Mall Dr / Rivers Ave 764639 Spruill Ave / Bedley St 764634 Spruill Ave / Bulst Ave 916463 Spruil Ave / Bulst Ave	Sidewalk	Far Mid Mid Mid Near Near	Y Y Y Y Y Y Y Y Y Y Y Y Y Y Y Y Y Y Y	N N N N N N N N N N N N N N N N N N N	N N N N N N N N N N N N N N N N N N N	N N N N	N	None Street Street Solar on bus stop sign post Street Solar on bus stop sign post Street Solar on bus stop sign post Solar in Shelter Street Street Street	N N N Y Y N N N N N N N N N N N N N N N
412 413 414 415 416 417 418 419 420 421 422 423 424 425 426 427 428 429 430 431 432		Sidewalk	Far Mid Mid Mid Near Near	Y Y Y Y Y Y Y Y Y Y Y Y Y Y Y Y Y Y Y	N N N N N N N N N N N N N N N N N N N	N N N N N N N N N N N N N N N N N N N	N N N N	N	None Street Street Solar on bus stop sign post Street Street Street Street Street Street Street Street Street Solar on bus stop sign post Street Solar on bus stop sign post Street Solar on bus stop sign post Solar on Step stop sign post	N N N Y N N N N N N N N N N N N N N N N
412 413 414 415 416 417 418 419 420 421 422 423 424 425 425 426 427 428 429 430 431 432 433	2320183 Ashley Phosphate Rd / Pepperdam Ave 764822 Remount Rd / Flanders Ave 2382745 King St / Poplar St 798685 Remount Rd / Leiderman St 819898 N. Rhett Ave / Sumner Ave 819900 Spruill Ave / Bexley 819901 Spruill Ave / Gulfah Ave 819902 Spruill Ave / Cougrove Ave 819903 Spruill Ave / Cougrove Ave 819903 Spruill Ave / Corner Ave 819905 Remount Rd / Corner Ave 819906 Remount Rd / Veamans Hall Rd 819911 Spruill Ave / Bulst Ave 819907 Remount Rd / Famans Hall Rd 819911 Spruill Ave / Bulst Ave 819912 Mall Dr / Rivers Ave 764695 Spruill Ave / Bulst Ave 819912 Mall Dr / Rivers Ave 764695 Spruill Ave / Bulst Ave 9764695 Spruill Ave / Bulst Ave 8764695 Spruill Ave / Bulst Ave 9764721 Remount Rd / Murray Ave 764721 Remount Rd / Murray Ave 764721 Remount Rd / Murray Ave 8704681 Spruill Ave / Bulst Ave 8704681 Spruill Ave / Spruill Ave 8709895 N. Rinkt Ave and Randdock	Sidewalk	Far Mid Mid Mid Mear Near	Y Y Y Y Y Y Y Y Y Y Y Y Y Y N N Y Y Y Y	N N N N N N N N N N N N N N N N N N N	N N N N N N N N N N N N N N N N N N N	N N N N N N	N	None Street Street Solar on bus stop sign post Street Solar on bus stop sign post Street Solar on bus stop sign post Solar on bus stop sign post Solar on bus stop sign post Solar on Street Street Street Street Street	N N N Y Y N N N N N N N N N N N N N N N
412 413 414 415 416 417 418 419 420 421 422 423 424 425 426 427 428 429 430 431 431 432 433 434	3230183 Ashley Phosphate Rd / Pepperdam Ave 764822 Remount Rd / Flanders Ave 2382745 King St / Poplar St 798655 Remount Rd / Leiderman St 819980 N. Rhett Ave / Sumner Ave 819900 Spruill Ave / Guellan Ave 819901 Spruill Ave / Guellan Ave 819902 Spruill Ave / Guellan Ave 819903 Spruill Ave / Congrow Ave 819903 Spruill Ave / Congrow Ave 819903 Spruill Ave / Congrow Ave 819903 Semount Rd / Forman Hall Rd 819901 Spruill Ave / Sust Ave 819903 Remount Rd / Forman Hall Rd 819911 Spruill Ave / Bulst Ave 819903 Formill Ave / Bulst Ave 819903 Formill Ave / Bulst Ave 819903 Formill Ave / Bulst Ave 819913 Spruill Ave / Sustin Ave 819914 Mall Dr / Rivers Ave 9764564 Centre Pointe Dr / Wetland Crossing 764656 Spruill Ave / Bulst Ave 764721 Remount Rd / M Murray Ave 764212 Mall Dr / Rivers Ave 8074681 Metargational Blvd / Centre Pointe Dr 808175 Centre Pointe Dr @ Fashion Dr. 819939 Spruill Ave / Spruill Ave 819994 Gullah Ave / Spruill Ave 819995 N. Rhett Ave Ave Morlillan Ave 819995 N. Rhett Ave / Sumner Ave	Sidewalk	Far Mid Mid Mid Near Near	Y Y Y Y Y Y Y Y Y Y Y Y Y Y N N Y Y Y Y	N N N N N N N N N N N N N N N N N N N	N N N N N N N N N N N N N N N N N N N	N N N N	N	None Street Street Street Solar on bus stop sign post Street Street Street Street Street Street Street Street Street Solar on bus stop sign post Street Solar on bus stop sign post Solar on Stop Stop sign Solar Solar Stop Stop Stop Sign Solar Street Street Street Street Street Street Street Street Street	N N N Y N N N N N N N N N N N N N N N N
412 413 414 415 416 417 418 419 420 421 422 423 424 425 425 426 427 428 429 430 431 432 433 434 435	2320183 Ashley Phosphate Rd / Pepperdam Ave 764822 Remount Rd / Flanders Ave 2382745 King St / Poplar St 798685 Remount Rd / Flanderman St 8198985 N. Rhett Ave / Sumner Ave 819900 Spruill Ave / Bodely 819901 Spruill Ave / Bodely 819901 Spruill Ave / Bodely 819901 Spruill Ave / McMillan Ave 819902 Spruill Ave / Congrove Ave 819903 Spruill Ave / Congrove Ave 819903 Spruill Ave / Congrove Ave 819903 Remount Rd / Conner Ave 819909 Remount Rd / Conner Ave 819909 Remount Rd / Forman Hall Rd 819911 Spruill Ave / Bulst Ave 819912 Mall Dr / Rivers Ave 764695 Spruill Ave / Bulst Ave 819912 Mall Dr / Rivers Ave 764619 Spruill Ave / Bulst Ave 80746495 Spruill Ave / Bulst Ave 8074649 Spruill Ave / Bulst Ave 8074663 Spruill Ave / Bulst Ave 8074661 Spruill Ave / Bulst Ave 807468 International Bivd / Centre Pointe Dr 808175 Centre Pointe Dr @ Fashion Dr. 819993 Spruill Ave / McMillan Ave 819995 N. Rhett Ave and Braddock 819995 N. Rhett Ave and Braddock 819995 N. Rhett Ave and Braddock 819995 N. Rhett Ave (McMillan Ave) 819997 Remount Rd / N. Rhett Ave	Sidewalk	Far Mid Mid Mid Mear Near	Y Y Y Y Y Y Y Y Y Y Y Y Y Y N N Y Y Y Y	N N N N N N N N N N N N N N N N N N N	N N N N N N N N N N N N N N N N N N N	N N N N N N	N	None Street Street Street Solar on bus stop sign post Street Street Street Street Street Street Street Solar on bus stop sign post Solar on bus stop sign post Street	N N N N Y N N N N N N N N N N N N N N N
412 413 414 415 416 417 418 419 420 421 422 423 424 425 426 427 428 429 430 431 432 433 434 435 436		Sidewalk	Far Mid Mid Mid Near Near Far	Y Y Y Y Y Y Y Y Y Y Y Y Y Y N N Y Y Y Y	N N N N N N N N N N N N N N N N N N N	N N N N N N N N N N N N N N N N N N N	N N N N N Y	N	None Street Street Street Solar on bus stop sign post Street Street Street Street Street Street Street Street Solar on bus stop sign post Street Solar on bus stop sign post Solar on bus stop sign post Solar on bus stop sign post Solar in Shelter Street	N N N Y N N N N N N N N N N N N N N N N
412 413 414 415 416 417 418 419 420 421 422 423 424 425 425 426 427 428 429 430 431 432 433 434 435		Sidewalk	Far Mid Mid Mid Mear Near Far	Y Y Y Y Y Y Y Y Y Y Y Y Y Y Y Y Y Y Y	N N N N N N N N N N N N N N N N N N N	N N N N N N N N N N N N N N N N N N N	N N N N N N	N	None Street Street Street Solar on bus stop sign post Street Street Street Street Street Street Street Street Street Solar on bus stop sign post Street Solar on bus stop sign post Solar Solar on bus stop sign post Solar Sola	N N N N Y N N N N N N N N N N N N N N N
412 413 414 415 416 417 418 419 420 421 422 423 424 425 426 427 428 429 430 431 432 433 434 435 436 437		Sidewalk	Far Mid Mid Mid Near Near Far	Y Y Y Y Y Y Y Y Y Y Y Y Y Y Y Y Y Y Y	N N N N N N N N N N N N N N N N N N N	N N N N N N N N N N N N N N N N N N N	N N N N N Y	N	None Street Street Street Solar on bus stop sign post Street Street Street Street Street Street Street Street Solar on bus stop sign post Street Solar on bus stop sign post Solar on bus stop sign post Solar on bus stop sign post Solar in Shelter Street	N N N N Y N N N N N N N N N N N N N N N
412 413 414 415 416 417 418 419 420 421 422 423 424 425 426 427 428 429 430 431 432 433 434 435 436 437		Sidewalk	Far Mid Mid Mid Mear Near Mear Near Near Near	Y Y Y Y Y Y Y Y Y Y Y Y Y Y Y Y Y Y Y	N N N N N N N N N N N N N N N N N N N	N N N N N N N N N N N N N N N N N N N	N N N N N Y	N	None Street Street Street Solar on bus stop sign post Street Street Street Street Street Street Street Street Street Solar on bus stop sign post Street Solar on bus stop sign post Solar Solar on bus stop sign post Solar Sola	N N N N Y N N N N N N N N N N N N N N N
412 413 414 415 416 417 418 419 420 421 422 423 424 425 426 427 427 428 429 430 431 431 432 433 434 434 435 436 437		Sidewalk	Far Mid Mid Mid Mear Near Mear Near Near Near Near Near Near Near N	Y Y Y Y Y Y Y Y Y Y Y Y Y Y Y Y Y Y Y	N N N N N N N N N N N N N N N N N N N	N N N N N N N N N N N N N N N N N N N	N N N N N Y	N	None Street Street Solar on bus stop sign post Street Street Street Street Street Street Street Street Street Solar on bus stop sign post Street Solar on bus stop sign post Solar on bus stop sign post Solar on bus stop sign post Solar in Shelter Street	N N N N Y Y N N N N N N N N N N N N N N
412 413 414 415 416 417 418 419 420 421 422 423 424 425 426 427 428 429 430 431 432 434 435 436 437 438 439 440 441		Sidewalk	Far Mid Mid Mid Mid Near Near Far Mid Near	Y Y Y Y Y Y Y Y Y Y Y Y Y Y Y Y Y Y Y	N N N N N N N N Y Y P Donated N N N N N N N N N N N N N N N N N N N	N N N N N N N N N N N N N N N N N N N	N N N N N Y	N	None Street Street Solar on bus stop sign post Street Street Street Street Street Street Street Street Street Solar on bus stop sign post Street Solar on bus stop sign post Solar on Sun Street Solar on bus stop sign post	N N N N Y Y Unknown N N N N N N N N N N N N N N N N N N N
412 413 414 415 416 417 418 419 420 421 422 423 424 425 426 427 427 428 429 430 431 431 432 433 434 434 435 436 437		Sidewalk	Far Mild Mild Mild Mid Near Near Near Near	Y Y Y Y Y Y Y Y Y Y Y Y Y Y Y Y Y Y Y	N N N N N N N N N N N N N N N N N N N	N N N N N N N N N N N N N N N N N N N	N N N N N Y	N	None Street Solar on bus stop sign post Street Solar on bus stop sign post Solar in Shelter Street None Pole Mounted	N N N N Y Y Y Y Y Y N N N N N N N N N N
412 413 414 415 416 417 418 419 420 421 422 423 424 425 427 428 429 430 431 432 434 443 434 444	2320183 Ashley Phosphate Rd / Pepperdam Ave 764822 Remount Rd / Flanders Ave 2382745 King St / Poplar St 738655 Remount Rd / Leiderman St 819985 N. Rhett Ave / Sumner Ave 819901 Spruill Ave / Gullah Ave 819901 Spruill Ave / Gullah Ave 819902 Spruill Ave / McMillah Ave 819903 Spruill Ave / Congrove Ave 819905 Remount Rd / Corner Ave 819905 Remount Rd / Corner Ave 819906 Remount Rd / Formans Hall Rd 819911 Spruill Ave / Bulst Ave 819907 Remount Rd / Veramans Hall Rd 819911 Spruill Ave / Bulst Ave 819912 Mall Dr / Rivers Ave 764635 Centre Pointe Dr / Tanger Outlet Blvd (Southside) 764643 Spruill Ave / Bulst Ave 819908 Remount Rd / Veramans Hall Rd 819911 Ave / Bulst Ave 8196463 Spruill Ave / Bedley St 764635 Centre Pointe Dr / Wetland Crossing 764635 Spruill Ave / Bulst Ave 976421 Remount Rd / N Murray Ave 9764221 Remount Rd / N Murray Ave 9764221 Remount Rd / N Murray Ave 976425 Spruill Ave / Bulst Ave 819993 Spruill Ave / McMillan Ave 819993 Spruill Ave / McMillan Ave 819993 Spruill Ave / McMillan Ave 8199989 N Rhett Ave and Braddock 8199895 N Rhett Ave and Braddock 819998 Remount Rd / A Rison Ave 819990 Remount Rd / Corner Avenue 819990 Remount Rd / Corner Avenue 819907 Remount Rd / Corner Avenue 819907 Remount Rd / Corner Avenue 819907 Remount Rd / Corner Avenue 819908 Remount Rd / Corner Avenue 819907 Remount Rd / Corner Avenue 819907 Remount Rd / Corner Avenue 819908 Remount Rd / Corner Avenue 819907 Remount Rd / Corner Avenue 819907 Remount Rd / Corner Avenue 819908 Remount Rd / Corner Avenue 819907 Remount Rd / Corner Avenue 819908 Remount Rd / Corner Avenue 819908 Remount Rd / Corner Avenue	Sidewalk	Far Mid Mid Mid Mid Near Near Far Mid Near	Y Y Y Y Y Y Y Y Y Y Y Y Y Y Y Y Y Y Y	N N N N N N N N N N N N N N N N N N N	N N N N N N N N N N N N N N N N N N N	N N N N N Y	N	None Street Street Solar on bus stop sign post Street Street Street Street Street Street Street Street Street Solar on bus stop sign post Street Solar on bus stop sign post Solar on Sun Street Solar on bus stop sign post	N N N N Y Y Y Y Y Y N N N N N N N N N N
412 413 414 415 416 417 418 419 420 421 422 423 424 425 426 427 428 429 430 431 431 432 433 434 444 444		Sidewalk	Far Mild Mild Mild Mid Near Near Near Near	Y Y Y Y Y Y Y Y Y Y Y Y Y Y Y Y Y Y Y	N N N N N N N N N N N N N N N N N N N	N N N N N N N N N N N N N N N N N N N	N N N N N Y	N	None Street Solar on bus stop sign post Street None Pole Mounted	N N N N Y Y Unknown N N N N N N N N N N N N N N N N N N N
412 413 414 415 416 417 418 419 420 421 422 423 424 425 426 427 428 428 429 430 431 432 434 444 445 444	2320183 Ashley Phosphate Rd / Pepperdam Ave 764822 Remount Rd / Flanders Ave 2382745 King St / Poplar St 738685 Remount Rd / Leiderman St 819898 N. Rhett Ave / Sumner Ave 819901 Spruill Ave / Boxley 819901 Spruill Ave / Boxley 819901 Spruill Ave / Gulfah Ave 819902 Spruill Ave / Couflow Ave 819903 Spruill Ave / Couflow Ave 819903 Spruill Ave / Corner Ave 819903 Spruill Ave / Corner Ave 819909 Remount Rd / Corner Ave 819909 Remount Rd / Veamans Hall Rd 819911 Spruill Ave / Bulst Ave 819912 Mall Dr / Rivers Ave 764695 Spruill Ave / Bulst Ave 819912 Mall Dr / Rivers Ave 764695 Spruill Ave / Bulst Ave 819912 Mall Dr / Rivers Ave 764693 Spruill Ave / Bulst Ave 819912 Mall Dr / Rivers Ave 764693 Spruill Ave / Bulst Ave 81964693 Spruill Ave / Bulst Ave 81964693 Spruill Ave / Bulst Ave 81964693 Spruill Ave / Bulst Ave 819693 Spruill Ave / Bulst Ave 819993 Spruill Ave / Spruill Ave 819993 Spruill Ave / McMillan Ave 819995 N. Rhett Ave and Braddock 819895 N. Rhett Ave and Braddock 819896 Remount Rd / A Gorner Avenue 819997 Remount Rd / Newner Ave 819997 Remount Rd / Newner Ave 819997 Remount Rd / Newner Ave 819990 Remount Rd / Scikon Ave 819990 Kenteing St / Cumberland St 764225 Meeting St / Cumberland St 764236 Meeting St / Cinboun St 7643656 Collebous St / King St	Sidewalk	Far Mild Mild Mild Mid Near Near Near Near	Y Y Y Y Y Y Y Y Y Y Y Y Y Y Y Y Y Y Y	N N N N N N N N N N N N N N N N N N N	N N N N N N N N N N N N N N N N N N N	N N N N N Y	N	None Street Street Street Solar on bus stop sign post Street Street Street Street Street Street Street Street Street Solar on bus stop sign post Street Solar on bus stop sign post Street Solar in Shelter Pole Mounted Pole Mounted	N N N N Y Y Y Y N N N N N N N N N N N N
412 413 414 415 416 417 418 419 420 421 422 423 424 425 426 427 428 430 431 431 432 433 434 444 445 446 447		Sidewalk	Far Mild Mild Mild Mid Near Near Near Near	Y Y Y Y Y Y Y Y Y Y Y Y Y Y Y Y Y Y Y	N N N N N N N N N N N N N N N N N N N	N N N N N N N N N N N N N N N N N N N	N N N N N Y	N	None Street Street Street Solar on bus stop sign post Street Solar on bus stop sign post Street Street Street Street Street Street Street Street Street Solar on bus stop sign post Solar on Solar on bus stop sign post Street Solar in Shelter Pole Mounted Pole Mounted Solar in Shelter Pole Mounted Street Street	N N N N Y Y Y N N N N N N N N N N N N N
412 413 414 415 416 417 418 419 420 421 422 423 424 425 426 427 428 429 430 431 431 434 435 436 437 438 439 440 441 441 445 446 447	2320183 Ashley Phosphate Rd / Pepperdam Ave 764822 Remount Rd / Flanders Ave 2382745 King St / Poplar St 738685 Remount Rd / Leiderman St 8198985 N. Rhett Ave / Sumner Ave 819901 Spruill Ave / Budley 819901 Spruill Ave / Budley 819901 Spruill Ave / Budley 819901 Spruill Ave / Sumner Ave 819902 Spruill Ave / Cougrove Ave 819903 Spruill Ave / Cougrove Ave 819903 Spruill Ave / Cougrove Ave 819903 Remount Rd / Corner Ave 819909 Remount Rd / Formans Hall Rd 819911 Spruill Ave / Bulst Ave 819912 Mall Dr / Rivers Ave 764695 Scentre Pointe Dr / Tanger Outlet Blvd (Southside) 764695 Scentre Pointe Dr / Wetland Crossing 764695 Spruill Ave / Bulst Ave 819912 Mall Dr / Rivers Ave 8764635 Spruill Ave / Bulst Ave 8764635 Spruill Ave / Bulst Ave 8764635 Spruill Ave / Bulst Ave 8764636 Spruill Ave / Spruill Ave 8764636 Spruill Ave / Mortillan Ave 876468 India Ave / Spruill Ave 876468 India Ave / Spruill Ave 876468 India Ave / Spruill Ave 876468 Spruill Ave / Mortillan Ave 876478 Ave / Mortillan Ave 87	Sidewalk	Far Mild Mild Mild Mid Near Near Near Near	Y Y Y Y Y Y Y Y Y Y Y Y Y Y Y Y Y Y Y	N N N N N N N N N N N N N N N N N N N	N N N N N N N N N N N N N N N N N N N	N N N N N Y	N	None Street Street Street Solar on bus stop sign post Street Street Street Street Street Street Street Solar on bus stop sign post Street Solar on bus stop sign post Solar in Shelter Street	N N N N N N N N N N N N N N N N N N N
412 413 414 415 415 416 417 418 419 420 421 422 423 424 425 426 427 428 433 434 444 445 445 446 447		Sidewalk	Far Mild Mild Mild Mid Near Near Near Near	Y Y Y Y Y Y Y Y Y Y Y Y Y Y Y Y Y Y Y	N N N N N N N N N N N N N N N N N N N	N N N N N N N N N N N N N N N N N N N	N N N N N Y	N	None Street Street Street Solar on bus stop sign post Street Street Street Street Street Street Street Street Street Solar on bus stop sign post Street Street Street Street Street Street Street Street Street Solar on bus stop sign post Street	N N N N Y Y Y N N N N N N N N N N N N N
412 413 414 415 416 417 418 419 420 421 422 423 424 425 426 427 427 428 429 430 431 432 434 443 444 445 446 447 448		Sidewalk	Far Mild Mild Mild Mid Near Near Near Near	Y Y Y Y Y Y Y Y Y Y Y Y Y Y Y Y Y Y Y	N N N N N N N N N N N N N N N N N N N	N N N N N N N N N N N N N N N N N N N	N N N N N Y	N	None Street	N N N N N N N N N N N N N N N N N N N
412 413 414 415 416 417 418 419 420 421 422 423 424 425 426 427 427 428 429 430 431 432 434 443 444 445 446 447 448		Sidewalk	Far Mild Mild Mild Mid Near Near Near Near	Y Y Y Y Y Y Y Y Y Y Y Y Y Y Y Y Y Y Y	N N N N N N N N N N N N N N N N N N N	N N N N N N N N N N N N N N N N N N N	N N N N N Y	N	None Street Street Street Solar on bus stop sign post Street Street Street Street Street Street Street Street Street Solar on bus stop sign post Street Street Street Street Street Street Street Street Street Solar on bus stop sign post Street	N N N N Y Y N N N N N N N N N N N N N N

453 454	764869 Meeting St / Wentworth St	Sidewalk								
453 454				Υ	N	N		N	Pole Mounted	N
454	819714 King St / Cleveland St	Sidewalk		٧	N	N		N	Street	N
			Near		N	Y	V			N
	764844 Broad St / Meeting St	Sidewalk Sidewalk	Mid	Y			Ť		Street	IN .
	819715 King St / Broad St		Mid	Y	N	N	Y	Y-City N	Pole Mounted	Y
456	764438 King St / Romney St	Sidewalk		Υ	N	N		N	Street	N
457	764443 King St / Poplar St	Sidewalk		Υ	N	N		N	Street	N
	764900 King St / Cypress St	Sidewalk		Υ	N	N		N	Street	N
	007020 King St / Cypross St		Mid			Y	V		Street	
	807626 King St / Grove St	Shelter; Sidewalk	IVIIG	Y	N		Υ	N Y		т т
460	764913 Rutledge Ave / Courtland Ave	Sidewalk		Υ	N	N		N	Street	N
461	764315 Visitors Center / Charleston Museum	Shelter; Sidewalk; Bus Pull-off Lane	Near	Υ	N	Υ	Υ	N Y	Pole Mounted	Y
462	764383 King St / Carolina St	Bench, Sidewalk		٧	٧	N		N	Pole Mounted	N
	764400 King St / Carolina St			· ·						N
463	764409 King St / Huger St	Sidewalk		Y	N	N		N	Street	N
464	764421 King St / Cleveland St	Sidewalk		Υ	N	N		N	Street	N
465	764429 King St / Poinsett St	Shelter: Sidewalk		Υ	N	N		Y	Street	Y
	764440 King St / Simons St	Sidewalk		v	N	N		N N	Street	Y
	764459 King St / Peachtree St	Sidewalk		Y	N	N		N	Street	N
468	764868 Meeting St / S Market St	Sidewalk		Υ	N	N		N	Pole Mounted	Y
469	794755 Meeting St / Cumberland St	Sidewalk	Near	Υ	N	Υ	٧	N N	Pole Mounted	Υ
			INCOI		N		•			N
	794760 Columbus St / King St	Sidewalk		Y		N		N	Street	
471	794761 King St / Line St	Sidewalk		Υ	N	N		N	Pole Mounted	N
472	794763 King St / Congress St	Sidewalk		Υ	N	N		N	Street	N
473	764256 Meeting St / Wentworth St	Shelter; Sidewalk		٧	N	N		Y	Street	V
		Bench: Sidewalk	Mid	v	14	N	Υ	N N		V
	794756 Meeting St / George St		Mid	Y	Y		Y		Street	
475	794757 Meeting St / Calhoun St	Sidewalk		Υ	N	N		N	Street	N
	764871 Charleston Museum / Visitors Center	Sidewalk		Y	N	N		N	Pole Mounted	N
	2335615 King St / Cannon St	Sidewalk		v	N	N		N	Pole Mounted	Unknown
										Ulkilowii
	764258 Harborview Tower	Shelter		N	N	N		Y	Street	Y
479	764263 Courtenay Dr / Charleston Center Dr	Sidewalk	Near	Υ	N	N	Υ	N N	Street	N
480	764281 President St / Bee St	Sidewalk	Far	Y	N	Υ	Υ	N N	Street	N
481	764317 Horizon St / Medical Park & Ride	Shelter; Bus Pull-off Lane; Sidewalk	Mid	v	N	N	V	Y-City Y	Street	V V
			IVIIQ	f			ī			Y
	764321 Fishburne St / Horizon St Park & Ride	Shelter		N	N	N		Y	Street	Y
	2394991 McMillan Ave / St John St							N	Street	
404	2332206 King St / Mt. Pleasant St	Sidewalk	Near	v	Y- Donated	v	V	N N	None	NI NI
484	ZOSZZOO KING ST / IVIL. FIEdSdift St			1		T	1			IN
485	764268 Jonathan Lucas St / MUSC Quad	Sidewalk	Mid	Υ	N	Υ	Υ	N N	Street	N
486	764291 Spring St / Hagood Ave	Shelter; Sidewalk	Mid	Υ	N	N	Υ	N Y	Pole Mounted	Y
	764309 Lockwood Dr / Brittlebank Park	Shelter; Sidewalk	Mid	v	N	N	Y	N Y	Street	V
			IVIIU				1			
	764328 Fishburne St / Horizon St	Sidewalk		Υ	N	N		N	Street	N
497	764306 Calhoun St / East Bay St	Sidewalk	Mid	Υ	N	Υ	Υ	N N	Street	N
498	770038 Calhoun St / Elizabeth St	Sidewalk	Near	Υ	N	Υ	Υ	N N	Street	N
			ricui				•			N
499 .	2506687 Dorchester Rd / Forest Hills Dr	Bench, Sidewalk		Υ	Υ	N		N	Street	
	764264 Calhoun St / Smith St	Sidewalk	Near	Y	N	Υ	Υ	N N	Street	N
501	2730166 Huger St / Meeting St							N	Street	N
	764252 Calhoun St / Jonathan Lucas St (near side)	Two Shelters; Sidewalk	Near	Υ	N	N	N	N Y	Street	ν
503	800547 Calhoun St / Ashley Ave (farside)	Sidewalk	Far	Υ	N	N	N	N N	Street	N
504	764799 Courtenay Dr / Bee St	Bench; Sidewalk		Υ	Y	N		N	None	N
505	2320925 N. Rhett Ave / Marquis Rd	Sidewalk		Υ	N	N		N	Street	N
	2326331 King St / Huger St.	Sidewalk						N N	Street	
										N
507	2332207 Austin Ave / Birdie Garrett St							N	Street	N
508	2332189 King St / Moultrie St	Sidewalk		Υ	N	N		N	Street	Y
	2429161 Conroy St / Morrison Dr	Park-N-Ride	Near	N	N	N	N	N N	Street	N
	2536278 Meeting St / Burns Ln		Mid				IN			
		Sidewalk								
		Sidewalk	IVIIU	Υ	N	N	1		Street	N
		Sidewalk	IVIIU	Υ	N	N	r	N N	Unknown	N Unknown
511	2429163 Meeting St / Broad St	Juewaik	IVIIU	Υ	N	N	1	N	Unknown	Unknown
511 : 512 :	2429163 Meeting St / Broad St 2429164 East Bay St / Vendue Range	Jucwaik	iviid	Υ	N	N	1	N N	Unknown Unknown	Unknown Unknown
511 512 513	2429163 Meeting St / Broad St 2429164 East Bay St / Vendue Range 2429165 East Bay St / S. Market St		IVIIU				1	N N N	Unknown Unknown Unknown	Unknown Unknown Unknown
511 : 512 : 513 : 514 :	2429163 Meeting St / Broad St 2429164 East Bay St / Vendue Range 2429165 East Bay St / S. Market St 2382425 East Cooper Medical Center	Sidewalk	IVIIU		N	N	'	N N	Unknown Unknown	Unknown Unknown
511 : 512 : 513 : 514 :	2429163 Meeting St / Broad St 2429164 East Bay St / Vendue Range 2429165 East Bay St / S. Market St		MILL				T	N N N	Unknown Unknown Unknown	Unknown Unknown Unknown
511 512 513 514 515	2429163 Meeting St, Broad St 2429164 East Bay St, I Vendue Range 2429165 East Bay St, S. Market St 2382425 East Cooper Medical Center 2455618 East Bay St, I Callhoun St		Min				1	N N N N	Unknown Unknown Unknown Unknown Pole Mounted	Unknown Unknown Unknown Unknown Unknown Unknown
511 : 512 : 513 : 514 : 515 : 516 : 516 : 516	2429163 Meeting St, / Broad St 2429164 East Bay St, / Vendue Range 2429165 East Bay St, / S. Market St 2382425 East Cooper Medical Center 2455618 East Bay St, / Calhoun St 2483565 Morrison Dr / NoMo Apartment Complex				N	N		N N N N N	Unknown Unknown Unknown Unknown Pole Mounted Pole Mounted	Unknown Unknown Unknown Unknown
511 512 513 514 515 516 517	2429163 Meeting St, Broad St 2429164 East Bay St, V Jenduc Range 2429165 East Bay St, V S. Market St 2382425 East Cooper Medical Center 24855618 East Bay St, C Zalhoun St 2483565 Morrison Dr / NoMo Apartment Complex 2555983 Reynolds Awe / Florida Awe	Sidewalk	Near	Y	N N		Y	N N N N N	Unknown Unknown Unknown Unknown Pole Mounted Pole Mounted Street	Unknown Unknown Unknown Unknown Unknown N
511 512 513 514 515 516 517	2429163 Meeting St, / Broad St 2429164 East Bay St, / Vendue Range 2429165 East Bay St, / S. Market St 2382425 East Cooper Medical Center 2455618 East Bay St, / Calhoun St 2483565 Morrison Dr / NoMo Apartment Complex			Y	N	N	Y	N N N N N	Unknown Unknown Unknown Unknown Pole Mounted Pole Mounted	Unknown Unknown Unknown Unknown Unknown Unknown
511 512 513 514 515 516 517 518	2429163 Meeting St / Broad St 2429164 East Bay St / Vendue Range 2429165 East Bay St / S. Market St 2382425 East Cooper Medical Center 24825618 East Bay St / Calhoun St 248356518 East Bay St / Calhoun St 248356518 Cast Bay St / Calhoun St 248356393 Reynolds Ave / Florida Ave 2618170 Meeting St / Walnut St	Sidewalk	Near	Y Y Y	N N	N N	Y	N N N N N	Unknown Unknown Unknown Unknown Pole Mounted Pole Mounted Street Street	Unknown Unknown Unknown Unknown Unknown N
511 512 513 514 515 516 517 518	2429163 Meeting St, Broand St 2429164 East Bay St, I Venduc Range 2429165 East Bay St, I Venduc Range 2429165 East Bay St, I S. Market St 2382425 East Cooper Medical Center 2455618 East Bay St, Calhoun St 2483565 Morrison Dr / NoMo Apartment Complex 2555983 Reynolisk Ave / Florida Ave 2618170 Meeting St, Walnut St 2573648 Johnnic Dodds Blwd (Frontage Rd) / Cottingham Dr	Sidewalk Sidewalk Sidewalk	Near Far Near	Y Y Y	N N N	N N Y	Y	N N N N	Unknown Unknown Unknown Unknown Pole Mounted Pole Mounted Street Street Street	Unknown Unknown Unknown Unknown Unknown N N N
511 512 513 514 515 516 517 518 521 522	2429163 Meeting St / Broad St 2429164 East Bay St / Vendue Range 2429165 East Bay St / S. Market St 2382425 East Cooper Medical Center 24825618 East Bay St / Calhoun St 24835651 East Bay St / Calhoun St 24835651 Morrison Dr / NoMo Apartment Complex 2555983 Reynolds Ave / Florida Ave 2518170 Meeting St / Walmut St 2573648 Johnnie Dodds Blvd (Frontage Rd) / Cottingham Dr 2538002 King St / George St	Sidewalk Sidewalk Sidewalk Sidewalk	Near Far	Y Y Y	N N N N	N N Y N Y	Y Y	N N N N Y N	Unknown Unknown Unknown Unknown Pole Mounted Pole Mounted Street Street Street Street	Unknown Unknown Unknown Unknown Unknown N N N N
511 512 513 514 515 516 517 518 521 522 523	2429163 Meeting St, Broand St 2429164 East Bay St, V Cenduc Range 2429165 East Bay St, V Sharkert St 2429165 East Bay St, V Sharkert St 2429165 East Bay St, Calhoun St 2483165 Morrison Dr / NoMo Apartment Complex 2455618 East Bay St, Calhoun St 2483165 Morrison Dr / NoMo Apartment Complex 2555983 Reynolds Ave / Florida Ave 2618170 Meeting St, Walhurt St 2538162 Nomble Dodds Blvd (Frontage Rd) / Cottingham Dr 2538026 King St, / George St 2501529 Hwy 17 / George Browder Blvd	Sidewalk Sidewalk Sidewalk	Near Far Near	Y Y Y	N N N	N N Y	Y Y	N N N N N N N N N N N N N N N N N N N	Unknown Unknown Unknown Unknown Pole Mounted Pole Mounted Street Street Street Street Unknown	Unknown Unknown Unknown Unknown Unknown N N N N N N Unknown
511 512 513 514 515 516 517 518 521 522 523 524	2429163 Meeting St, Broad St 2429164 East Bay St, V Jenduc Range 2429165 East Bay St, V S. Market St 2382425 East Cooper Medical Center 248265618 East Bay St, C Zalhount St 24835618 East Bay St, C Zalhount St 248356518 East Bay St, C Zalhount St 2483565 Morrison Dr / NoMo Apartment Complex 2585983 Reynolds Ave / Florida Ave 2518170 Meeting St, V Walnut St 2573648 Johnnie Dodds Blvd (Frontage Rd) / Cottingham Dr 2538026 King St / George St 2501529 Hwy 17 / George Browder Blvd 2456406 Campbell St / Yewams Hall Rd	Sidewalk Sidewalk Sidewalk Sidewalk	Near Far Near	Y Y Y	N N N N	N N Y N Y	Y Y Y	N N N N Y N	Unknown Unknown Unknown Unknown Pole Mounted Pole Mounted Street Street Street Street	Unknown Unknown Unknown Unknown Unknown N N N N
511 512 513 514 515 516 517 518 521 522 523 524	2429163 Meeting St, Broad St 2429164 East Bay St, V Jenduc Range 2429165 East Bay St, V S. Market St 2382425 East Cooper Medical Center 248265618 East Bay St, C Zalhount St 24835618 East Bay St, C Zalhount St 248356518 East Bay St, C Zalhount St 2483565 Morrison Dr / NoMo Apartment Complex 2585983 Reynolds Ave / Florida Ave 2518170 Meeting St, V Walnut St 2573648 Johnnie Dodds Blvd (Frontage Rd) / Cottingham Dr 2538026 King St / George St 2501529 Hwy 17 / George Browder Blvd 2456406 Campbell St / Yewams Hall Rd	Sidewalk Sidewalk Sidewalk Sidewalk	Near Far Near	Y Y Y	N N N N	N N Y N Y	Y Y	N N N N N N N N N N N N N N N N N N N	Unknown Unknown Unknown Unknown Pole Mounted Pole Mounted Street Street Street Street Unknown	Unknown Unknown Unknown Unknown Unknown N N N N N N Unknown
511 512 513 514 515 516 517 518 521 522 523 524 525	2429164 Sax Bay Sf. / Forand St. 2429164 Sax Bay Sf. / Venduc Range 2429165 East Bay Sf. / S. Market St. 2429165 East Bay Sf. / S. Market St. 2438245 East Cooper Medical Center 2455618 East Bay Sf. / Calhoun St. 2483565 Morrison Dr. / NoMO Apartment Complex 2555983 Reynolds Ave / Florida Ave 2551983 Neynolds Ave / Florida Ave 2519170 Meeting Sf. / Walnut St. 25373648 Johnine Dodds Blvd (Frontage Rd) / Cottingham Dr. 2538026 King Sf. / George St. 2501529 Hwy 17 / George Browder Blvd 2456406 Campbell Sf. / Yeamans Hall Rd. 24564022 Yeamans Hall Rd.	Sidewalk Sidewalk Sidewalk Sidewalk	Near Far Near	Y Y Y	N N N N N	N N Y N Y	Y Y	N N N N N N N N N N N N N N N N N N N	Unknown Unknown Unknown Unknown Pole Mounted Pole Mounted Street Street Street Unknown Unknown Unknown Unknown Unknown	Unknown Unknown Unknown Unknown Unknown N N N N N N N Unknown Unknown Unknown Unknown Unknown
511 512 513 514 515 516 517 518 521 522 523 524 525 525	2429163 Meeting St, Broad St 2429164 Ears Bay St, V Jenduc Range 2429165 Ears Bay St, V S. Market St 2382425 Ears Cooper Medical Center 24825618 Ears Bay St, C Zalhoun St 24835618 Ears Bay St, C Zalhoun St 24835651 Morrison Dr / NoMo Apartment Complex 2559838 Reynolds Ave / Florida Ave 2518170 Meeting St, Walnut St 2573648 Johnnie Dodds Blwd (Frontage Rd) / Cottingham Dr 2538026 King St / George St 2501529 Iway 17 / George Browder Blwd 2456406 Campbell St / Yewamas Hall Rd 2456402 Yewamas Hall Rd / Yewamas Hall Plaza 24946585 Veil Farm Rd / Dreamliner Dr	Sidewalk Sidewalk Sidewalk Sidewalk Sidewalk Sidewalk	Near Far Near	Y Y Y	N N N N N N	N Y N Y N	Y Y	N N N N N N N N N N N N N N N N N N N	Unknown Unknown Unknown Unknown Pole Mounted Pole Mounted Street Street Street Unknown Unknown Unknown Unknown Unknown Unknown Unknown None	Unknown Unknown Unknown Unknown Unknown N N N N Unknown
511 512 513 514 515 516 517 518 521 522 523 524 525 526 527	2429163 Meeting St / Broad St 2429164 East Bay St / Venduc Range 2429165 East Bay St / S. Market St 2429165 East Bay St / S. Market St 2429165 East Bay St / S. Market St 2438245 East Cooper Medical Center 2455618 East Bay St / Calhoun St 2453656 Morrison Dr / NoMo Apartment Complex 2555987 Reynolds Ave / Florida Ave 2555987 Reynolds Ave / Florida Ave 2513648 Johnnib Dodds Blud (Frontage Rd) / Cottingham Dr 2538026 King St / George St 2501529 Hay 17 / George Browder Blvd 2456402 Yeamans Hall Rd / Yeamans Hall Rd 2456402 Yeamans Hall Rd / Yeamans Hall Plaza 2394658 Fuel Farm Rd / Dreamliner Dr 232249 Folik Pd / Nashmor Rd	Sidewalk Sidewalk Sidewalk Sidewalk Sidewalk Sidewalk	Near Far Near Near	Y	N N N N N N	N N Y N Y	Y Y	N N N N N N N N N N N N N N N N N N N	Unknown Unknown Unknown Unknown Pole Mounted Pole Mounted Street Street Street Unknown Pole Mounted Unknown None None	Unknown Unknown Unknown Unknown Unknown N N N N N Unknown Unknown Unknown N N N N N Unknown Unknown Unknown Unknown Unknown Unknown N N
511 512 513 514 515 516 517 518 521 522 523 524 525 526 527	2429163 Meeting St, Broad St 2429164 Ears Bay St, V Jenduc Range 2429165 Ears Bay St, V S. Market St 2382425 Ears Cooper Medical Center 24825618 Ears Bay St, C Zalhoun St 24835618 Ears Bay St, C Zalhoun St 24835651 Morrison Dr / NoMo Apartment Complex 2559838 Reynolds Ave / Florida Ave 2518170 Meeting St, Walnut St 2573648 Johnnie Dodds Blwd (Frontage Rd) / Cottingham Dr 2538026 King St / George St 2501529 Iway 17 / George Browder Blwd 2456406 Campbell St / Yewamas Hall Rd 2456402 Yewamas Hall Rd / Yewamas Hall Plaza 24946658 Veul Farm Rd / Dreamliner Dr	Sidewalk Sidewalk Sidewalk Sidewalk Sidewalk Sidewalk	Near Far Near	Y Y Y	N N N N N N	N Y N Y N	Y Y Y	N N N N N N N N N N N N N N N N N N N	Unknown Unknown Unknown Unknown Pole Mounted Pole Mounted Street Street Street Unknown Unknown Unknown Unknown Unknown Unknown Unknown None	Unknown Unknown Unknown Unknown Unknown N N N N Unknown
511 512 513 514 515 516 517 518 521 522 523 524 525 526 527 528	2429164 Eart Bay St / Venoud St 2429164 Eart Bay St / Venduc Range 2429165 Eart Bay St / Venduc Range 2429165 Eart Bay St / S. Market St 2382425 East Cooper Medical Center 2455618 East Bay St / Calhoun St 2483565 Morrison Dr / NoMo Apartment Complex 2555983 Reynolis Ave / Florida Ave 2518170 Meeting St / Walnut St 2573648 Johnnie Dodds Blwd (Frontage Rd) / Cottingham Dr 2538026 King St / George St 2501529 Hwy 17 / George Browder Blwd 2456402 Veamans Hall Rd 2456422 Veamans Hall Rd 2456422 Veamans Hall Rd / Yeamans Hall Plaza 2394658 Fuel Farm Rd / Dreamliner Dr 2382249 Folly Rd / Nashmor Rd 23817407 Hwy 17 N / Market Center Blwd	Sidewalk Sidewalk Sidewalk Sidewalk Sidewalk Sidewalk	Near Far Near Near	Y Y Y Y Y Y Y Y Y Y Y Y Y Y Y Y Y Y Y	N N N N N N	N N Y N Y	Y Y	N N N N N N N N N N N N N N N N N N N	Unknown Unknown Unknown Unknown Pole Mounted Pole Mounted Street Street Street Unknown Pole Mounted Unknown None None	Unknown Unknown Unknown Unknown Unknown N N N N N Unknown Unknown Unknown N N N N N Unknown Unknown Unknown Unknown Unknown Unknown N N
511 512 513 514 515 516 517 518 521 522 523 524 525 526 527 528	2429163 Meeting St, Broad St 2429164 East Bay St, V Senduc Range 2429165 East Bay St, V S. Market St 2382425 East Cooper Medical Center 24825618 East Bay St, C Zelhoust St 248356518 East Bay St, C Zelhoust St 24835651 Bast Bay St, C Zelhoust St 2483565 Morrison Dr / NoMo Apartment Complex 2585983 Reynolds Ave / Florida Ave 2618170 Meeting St, / Walmut St 2573648 Johnnie Dodds Blvd (Frontage Rd) / Cottingham Dr 2583025 King St, George St 2501529 Hwy 17 / George Browder Blvd 2456406 Campbell St / Yeamans Hall Rd 2456402 Yeamans Hall Rd / Yeamans Hall Plaza 2494658 Fuel Farm Rd / Dreamliner Dr 2382249 Folly Rd / Nashmor Rd 2517407 Hwy 17 N / Market Center Blvd 2353595 Savannah Hwy / Farkdale Dr	Sidewalk Sidewalk Sidewalk Sidewalk Sidewalk Sidewalk	Near Far Near Near	Y Y Y Y Y Y Y Y Y Y Y Y Y Y Y Y Y Y Y	N N N N N N N N N N N N N N N N N N N	N Y N Y N N	Y Y Y	N N N N N N N N N N N N N N N N N N N	Unknown Unknown Unknown Unknown Pole Mounted Pole Mounted Street Street Street Unknown Unknown None None None	Unknown Unknown Unknown Unknown Unknown N N N N Unknown Unknown Unknown N N Unknown Unknown Unknown Unknown Unknown Unknown Unknown Unknown Unknown
511 512 513 514 515 516 517 518 521 522 523 524 525 526 527 528 529 530	2429163 Meeting St, Broand St 2429164 East Bay St, I Venduc Range 2429165 East Bay St, I Venduc Range 2429165 East Bay St, I Venduc Range 2429165 East Bay St, I S. Market St 2482455 Morrison Dr / NoMo Apartment Complex 2483565 Morrison Dr / NoMo Apartment Complex 2483565 Morrison Dr / NoMo Apartment Complex 2483565 Morrison Dr / NoMo Apartment Complex 2559887 Reynolds Ave / Florida Ave 2518170 Meeting St, Walnut St 253648 Johnnib Dodds Blwd (Frontage Rd) / Cottingham Dr 2538026 King St / George St 2501529 Hwy 17 George Browder Blwd 2456406 Campbell St, Veamans Hall Rd 2456402 Veamans Hall Rd Veamans Hall Rd 2456422 Veamans Hall Rd / Veamans Hall Rd 23824658 Fuel Farm Rd / Dreamliner Dr 2382249 Folly Rd / Nashmor Rd 2382595 Savannah Hwy / Parkdale Dr 23321545 Savage Rd / Etwan Ave	Sidewalk Sidewalk Sidewalk Sidewalk Sidewalk Sidewalk	Near Far Near Near	Y Y Y Y Y Y Y Y Y Y Y Y Y Y Y Y Y Y Y	N N N N N N N N N N N N N N N N N N N	N Y N Y N N	Y Y Y	N N N N N N N N N N N N N N N N N N N	Unknown Unknown Unknown Unknown Pole Mounted Pole Mounted Street Street Street Street Unknown	Unknown Unknown Unknown Unknown Unknown N N N N Unknown N N Unknown Unknown Unknown
511 512 513 514 515 516 517 518 521 522 523 524 525 526 527 528 529 530 531	2429163 Meeting St, Broad St 2429164 East Bay St, V Jenduc Range 2429165 East Bay St, V S. Market St 2382425 East Cooper Medical Center 24825618 East Bay St, V Calhoun St 248356518 Can St 2483565 Morrison Dr / NoMo Apartment Complex 2583683 Reynolds Awe / Florida Awe 2618170 Meeting St, V Walnut St 2573648 Johnnie Dodds Blvd (Frontage Rd) / Cottingham Dr 2538026 King St / George St 2538026 King St / George St 2501529 Hwy 17 / George Browder Blvd 2456406 Campbell St / Yeamans Hall Rd 2456402 Yeamans Hall Rd / Yeamans Hall Plaza 2494658 Fuel Farm Rd / Dreamliner Dr 23821249 Folly Rd / Nashmor Rd 2517407 Hwy 17 N / Market Center Blvd 23321559 Savannah Hwy / Parkdale Dr 2332115 Savage Rd / Etiwan Awe	Sidewalk Sidewalk Sidewalk Sidewalk Sidewalk Sidewalk	Near Far Near Near	Y Y Y Y Y Y Y Y Y Y Y Y Y Y Y Y Y Y Y	N N N N N N N N N N N N N N N N N N N	N Y N Y N N	Y Y Y	N N N N N N N N N N N N N N N N N N N	Unknown Unknown Unknown Unknown Unknown Pole Mounted Pole Mounted Street Street Street Unknown Unknown Pole Mounted Unknown Unknown Unknown None None None None None Street Unknown Unknown Unknown Unknown Unknown Unknown	Unknown Unknown Unknown Unknown Unknown N N N N Unknown Unknown Unknown N N Unknown Unknown Unknown Unknown Unknown Unknown Unknown Unknown Unknown
511 512 513 514 515 516 516 517 518 521 522 523 524 525 526 527 528 529 530 531	2429164 Eart Bay St / Venoud St 2429164 Eart Bay St / Venduc Range 2429165 Eart Bay St / Venduc Range 2429165 Eart Bay St / S. Market St 2382425 East Cooper Medical Center 2455618 East Bay St / Calhoun St 2483565 Morrison Dr / NoMo Apartment Complex 2555987 Reynolds Ave / Florida Ave 25618170 Meeting St / Walnut St 2573648 Johnine Dodds Blvd (Frontage Rd) / Cottingham Dr 2538026 King St / George St 2501529 Hwy 17 George Browder Blvd 2456406 Campbell St / Veamans Hall Rd 2456402 Veamans Hall Rd / Veamans Hall Rd 2456422 Veamans Hall Rd / Dreamliner Dr 2382249 Folly Rd / Nashmor Rd 2382149 Folly Rd / Nashmor Rd 2332154 Savage Rd / Etlwan Ave 233211 Fort Johnson Rd / Freer St 233210 Folly Rd / Lugen Glibs St	Sidewalk Sidewalk Sidewalk Sidewalk Sidewalk Sidewalk	Near Far Near Near	Y Y Y Y Y Y Y Y Y Y Y Y Y Y Y Y Y Y Y	N N N N N N N N N N N N N N N N N N N	N Y N Y N N	Y Y Y	N N N N N N N N N N N N N N N N N N N	Unknown Unknown Unknown Unknown Pole Mounted Pole Mounted Street Street Street Street Unknown	Unknown Unknown Unknown Unknown Unknown N N N N Unknown N N Unknown Unknown Unknown
511 512 513 514 515 516 516 517 518 521 522 523 524 525 526 527 528 529 530 531	2429164 Eart Bay St / Venoud St 2429164 Eart Bay St / Venduc Range 2429165 Eart Bay St / Venduc Range 2429165 Eart Bay St / S. Market St 2382425 East Cooper Medical Center 2455618 East Bay St / Calhoun St 2483565 Morrison Dr / NoMo Apartment Complex 2555987 Reynolds Ave / Florida Ave 25618170 Meeting St / Walnut St 2573648 Johnine Dodds Blvd (Frontage Rd) / Cottingham Dr 2538026 King St / George St 2501529 Hwy 17 George Browder Blvd 2456406 Campbell St / Veamans Hall Rd 2456402 Veamans Hall Rd / Veamans Hall Rd 2456422 Veamans Hall Rd / Dreamliner Dr 2382249 Folly Rd / Nashmor Rd 2382149 Folly Rd / Nashmor Rd 2332154 Savage Rd / Etlwan Ave 233211 Fort Johnson Rd / Freer St 233210 Folly Rd / Lugen Glibs St	Sidewalk Sidewalk Sidewalk Sidewalk Sidewalk Sidewalk Sidewalk	Near Far Near Near Near	Y Y Y Y Y Y Y Y Y Y Y Y Y Y Y Y Y Y Y	N N N N N N N N N N N N N N N N N N N	N Y Y N N Y N Y N Y Y N Y Y N Y Y N Y Y N N Y Y N N Y Y N N Y Y N N Y Y Y Y Y Y Y Y Y Y Y Y Y Y Y Y Y Y Y Y	N	N	Unknown Unknown Unknown Unknown Pole Mounted Pole Mounted Street Street Street Unknown Unknown Unknown Unknown Unknown Unknown Unknown Unknown Unknown None None None None None None None Non	Unknown Unknown Unknown Unknown Unknown N N N N N Unknown Unknown Unknown Unknown Unknown Unknown Unknown Unknown N N N N N N N N N N N N N N N N N N N
511 512 513 514 515 516 517 518 521 522 523 524 525 526 527 528 529 530 531 532	2429164 Sat Bay St, / Jenoud St 2429164 Sat Bay St, / Jenduc Range 2429165 East Bay St, / S. Market St 2382425 East Cooper Medical Center 24825618 East Bay St, / Calhoun St 24835651 Bats Bay St, / Calhoun St 24835651 Morrison Dr / NoMo Apartment Complex 2585983 Reynolds Ave / Florida Ave 2618170 Meeting St, / Walnut St 255983 Reynolds Ave / Florida Ave 2518170 Meeting St, / Walnut St 2573648 Johnnie Dodds Blwd (Frontage Rd) / Cottingham Dr 2538026 King St / George St 2501529 Iway 17 / George Browder Blwd 2456406 Campbell St / Yeaman Hall Rd 2456402 Yeamans Hall Rd / Yeamans Hall Plaza 23924658 Fuel Farm Rd / Dreamliner Dr 2382249 Folly Rd / Nashmor Rd 2382140 Flory 17 / M Market Center Blwd 2385595 Savannah Hwy / Parkdale Dr 2332115 Fort Johnson Rd / Freer St 2332211 Fort Johnson Rd / Freer St 2332211 Folt Johnson Rd / Freer St 2332210 Folly Rd / Eleding Connector	Sidewalk Sidewalk Sidewalk Sidewalk Sidewalk Sidewalk	Near Far Near Near	Y Y Y Y Y Y Y Y Y Y Y Y Y Y Y Y Y Y Y	N N N N N N N N N N N N N N N N N N N	N Y N Y N N	Y Y Y	N N N N N N N N N N N N N N N N N N N	Unknown Unknown Unknown Unknown Unknown Pole Mounted Pole Mounted Street Street Street Unknown Unknown Unknown Unknown Unknown Unknown Sone None None None Sone Sone Street Unknown Unknown None None None None None None None Non	Unknown Unknown Unknown Unknown Unknown N N N N Unknown Unknown Unknown Unknown Unknown Unknown Unknown Unknown N N N N N N N N N N N N N N N N N N N
511 512 513 514 515 516 517 518 521 522 523 524 525 526 527 528 529 529 530 531 532 532	2429164 East Bay St / Venoud St 2429165 East Bay St / Venduc Range 2429165 East Bay St / Venduc Range 2429165 East Bay St / Calhoun St 2429165 East Bay St / Calhoun St 2483165 Morrison Dr / NoMo Apartment Complex 2455618 East Bay St / Calhoun St 2483165 Morrison Dr / NoMo Apartment Complex 2455983 Reynolds Ave / Florida Ave 2618170 Meeting St / Walnut St 253983 Reynolds Ave / Florida Ave 2518100 Meeting St / Walnut St 253968 Johnel Dodds Blvd (Frontage Rd) / Cottingham Dr 2538026 King St / George St 2501529 Hwy 17 / George Browder Blvd 2456402 Ceamans Hall Rd / Yeamans Hall Rd 2456402 Ceamans Hall Rd / Yeamans Hall Rd 2456402 Florida St Vell Rd / Brownel Rd 2332404 Florida Rd / Brownel Rd 2317407 Hwy 17 N / Market Center Blvd 2332195 Savagnah Hwy / Parkdale Dr 2332195 Savagnah Rd / Legnen Gibbs St 2332116 Folk pd / Legnen Gibbs St 2332210 Folk pd / Legnen Gibbs St 2505993 Fleming Rd / Fromende Vista St	Sidewalk Sidewalk Sidewalk Sidewalk Sidewalk Sidewalk Sidewalk Sidewalk Sidewalk Sidewalk Sidewalk	Near Far Near Near Near	Y Y Y Y Y Y Y Y Y Y Y Y Y Y Y Y Y Y Y	N N N N N N N N N N N N N N N N N N N	N Y N Y N Y N N Y N N Y N N Y N N Y N N Y N N Y N N Y N N Y N N N N Y N N N N N N N N N N N N N N N N N N N N	N	N	Unknown Unknown Unknown Unknown Pole Mounted Pole Mounted Street Street Street Unknown Unknown Unknown Unknown Unknown Unknown Unknown Unknown None None None None None	Unknown Unknown Unknown Unknown Unknown N N N N N Unknown Unknown Unknown Unknown Unknown Unknown Unknown Unknown Unknown N N N N Unknown Unknown Unknown N N Unknown Unknown N N Unknown Unknown Unknown Unknown Unknown Unknown Unknown Unknown Unknown
511 512 513 514 515 516 517 518 521 522 523 524 525 526 527 528 529 529 530 531 532 533	2429163 Meeting St, Broad St 2429164 East Bay St, V Jenduc Range 2429165 East Bay St, V S. Market St 2382425 East Cooper Medical Center 24821655 Bast Bay St, V S. Market St 2483565 Morrison Dr / NoMo Apartment Complex 2585983 Reynolis Ave / Florida Ave 25818170 Meeting St, Walnut St 255983 Reynolis Ave / Florida Ave 2518170 Meeting St, Walnut St 2539648 Johnnie Dodds Blwd (Frontage Rd) / Cottingham Dr 2538026 King St, / George St 2501529 Hwy 17 / George Browder Blwd 2456406 Campbell St, / Yeamans Hall Rd 2456402 Yeamans Hall Rd / Yeamans Hall Rd 2456402 Yeamans Hall Rd / Yeamans Hall Plaza 23924658 Fuel Farm Rd / Dreamliner Dr 2382249 Folly Rd / Nashmor Rd 2332595 Savannah Hwy / Parkdale Dr 2332154 Savage Rd / Ettwan Ave 2332211 Fort Johnson Rd / Freer St 2332210 Folly Rd / Legene Gibbs St 2505952 Croghan Spur Rd / Fleiding Connector 2505939 Fleming Rd / Promenade Vista St 764251 Coming St / George St	Sidewalk Sidewalk Sidewalk Sidewalk Sidewalk Sidewalk Sidewalk Sidewalk Sidewalk Sidewalk Sidewalk	Near Far Near Near Near	Y Y Y Y Y Y Y Y Y Y Y Y Y Y Y Y Y Y Y	N N N N N N N N N N N N N N N N N N N	N Y Y N N Y N Y N Y Y N Y Y N Y Y N Y Y N N Y Y N N Y Y N N Y Y N N Y Y Y Y Y Y Y Y Y Y Y Y Y Y Y Y Y Y Y Y	N	N N N N N N N N N N N N N N N N N N N	Unknown Unknown Unknown Unknown Unknown Pole Mounted Pole Mounted Street Street Street Unknown Unknown Unknown Unknown Unknown Unknown None None None None None None None Non	Unknown Unknown Unknown Unknown Unknown N N N N Unknown Unknown Unknown Unknown Unknown Unknown Unknown Unknown N N N N N N N N N N N N N N N N N N N
511 512 513 514 515 516 517 518 521 522 523 524 525 526 527 528 529 529 530 531 532 533	2429163 Meeting St, Broad St 2429164 East Bay St, V Jenduc Range 2429165 East Bay St, V S. Market St 2382425 East Cooper Medical Center 24821655 Bast Bay St, V S. Market St 2483565 Morrison Dr / NoMo Apartment Complex 2585983 Reynolis Ave / Florida Ave 25818170 Meeting St, Walnut St 255983 Reynolis Ave / Florida Ave 2518170 Meeting St, Walnut St 2539648 Johnnie Dodds Blwd (Frontage Rd) / Cottingham Dr 2538026 King St, / George St 2501529 Hwy 17 / George Browder Blwd 2456406 Campbell St, / Yeamans Hall Rd 2456402 Yeamans Hall Rd / Yeamans Hall Rd 2456402 Yeamans Hall Rd / Yeamans Hall Plaza 23924658 Fuel Farm Rd / Dreamliner Dr 2382249 Folly Rd / Nashmor Rd 2332595 Savannah Hwy / Parkdale Dr 2332154 Savage Rd / Ettwan Ave 2332211 Fort Johnson Rd / Freer St 2332210 Folly Rd / Legene Gibbs St 2505952 Croghan Spur Rd / Fleiding Connector 2505939 Fleming Rd / Promenade Vista St 764251 Coming St / George St	Sidewalk Sidewalk Sidewalk Sidewalk Sidewalk Sidewalk Sidewalk Sidewalk Sidewalk Sidewalk Sidewalk	Near Far Near Near Near	Y Y Y Y Y Y Y Y Y Y Y Y Y Y Y Y Y Y Y	N N N N N N N N N N N N N N N N N N N	N Y N Y N Y N N Y N N Y N N Y N N Y N N Y N N Y N N Y N N Y N N N N Y N N N N N N N N N N N N N N N N N N N N	N	N	Unknown Unknown Unknown Unknown Unknown Pole Mounted Pole Mounted Street Street Street Unknown Unknown Unknown Unknown Unknown Unknown None None None None None None None Non	Unknown Unknown Unknown Unknown Unknown N N N N N Unknown Unknown Unknown Unknown Unknown Unknown Unknown Unknown Unknown N N N N Unknown Unknown Unknown N N Unknown Unknown N N Unknown Unknown Unknown Unknown Unknown Unknown Unknown Unknown Unknown
511 512 513 514 515 516 517 518 521 522 523 524 525 526 527 528 529 530 531 532 532 534 535	2429164 East Bay St / Venduc Range 2429165 East Bay St / Venduc Range 2429165 East Bay St / Calhoun St 2429165 East Bay St / Calhoun St 2429165 East Bay St / Calhoun St 2483165 Morrison Dr / NoMo Apartment Complex 2455618 East Bay St / Calhoun St 2483165 Morrison Dr / NoMo Apartment Complex 2455983 Reynolis Awe / Florida Awe 2618170 Meeting St / Walnut St 253983 Reynolis Awe / Florida Awe 2518160 King St / George St 25301529 Hwy 17 / George Browder Blvd 2456406 Campbell St / Veamans Hall Rd 2456402 Yeamans Hall Rd / Yeamans Hall Rd 2456402 Yeamans Hall Rd / Yeamans Hall Plaza 2394658 Fuel Farm Rd / Dreamliner Dr 2332129 Folly Rd / Nashmor Rd 2517407 Hwy 17 N / Market Center Blvd 2332211 Fort Johnson Rd / Freer St 2332211 Fort Johnson Rd / Freer St 2332211 Fort Johnson Rd / Fueger Gibbs Competor 2505939 Fleming Rd / Freemed Vista St 764251 Coming Rd / Feorge St 2505959 Croghan Spur Rd / Fielding Connector 2605939 Fleming Rd / Freemed Vista St 764251 Coming Rd / Feorge St	Sidewalk Sidewalk Sidewalk Sidewalk Sidewalk Sidewalk Sidewalk Sidewalk Sidewalk Sidewalk Sidewalk	Near Far Near Near Near	Y Y Y Y Y Y Y Y Y Y Y Y Y Y Y Y Y Y Y	N N N N N N N N N N N N N N N N N N N	N Y Y N Y N N N N N N N N N N N N N N N	N	N	Unknown Unknown Unknown Unknown Pole Mounted Pole Mounted Street Street Street Unknown Unknown Unknown Unknown Unknown Unknown Unknown None None None None None None None Non	Unknown Unknown Unknown Unknown Unknown N N N N N Unknown Unknown Unknown Unknown Unknown Unknown Unknown Unknown Unknown N N N N N N N N N N N N N N N N N N N
511 512 513 514 515 516 517 518 521 522 523 524 525 526 527 528 529 529 530 531 532 532 533 534 535 535 536 537	2429163 Meeting St, Broand St	Sidewalk Sidewalk Sidewalk Sidewalk Sidewalk Sidewalk Sidewalk Sidewalk Sidewalk Sidewalk Sidewalk Sidewalk	Near Far Near Near Near	Y Y Y Y Y Y Y Y Y Y Y Y Y Y Y Y Y Y Y	N N N N N N N N N N N N N N N N N N N	N Y Y N Y N N N N N N N N N N N N N N N	N N	N	Unknown Unknown Unknown Unknown Unknown Pole Mounted Pole Mounted Street Street Street Unknown Unknown Unknown Unknown Unknown Unknown Unknown None None None None None None None Non	Unknown Unknown Unknown Unknown Unknown N N N N N Unknown N N Unknown N N Unknown N N N N N N N N N N
511 512 513 514 515 516 517 518 521 522 523 524 525 526 527 528 529 529 530 531 532 533 534 535 536 537	2429164 East Bay St / Venduc Range 2429165 East Bay St / Venduc Range 2429165 East Bay St / Venduc Range 2429165 East Bay St / Calhoun St 2429165 East Bay St / Calhoun St 2483656 Morrison Dr / NoMo Apartment Complex 2455618 East Bay St / Calhoun St 2483656 Morrison Dr / NoMo Apartment Complex 2559898 Reynolis Awe / Florida Awe 2618170 Meeting St / Walnut St 2539805 (Ring St / George St 2539806 (Ring St / George St 2539806 (Ring St / George St 251529 Hwy 17 / George Browder Blvd 2456406 Campbell St / Veamans Hall Rd 2456402 Veamans Hall Rd / Veamans Hall Rd 2456402 Veamans Hall Rd / Veamans Hall Plaza 2394658 Fuel Farm Rd / Dreamliner Dr 2332249 Folly Rd / Nashmor Rd 2517407 Hwy 17 N / Market Center Blvd 2332211 Fort Johnson Rd / Fleer St 2352215 Croghan Spur Rd / Fleeding Connector 2505939 Fleming Rd / Peomen Gibbs St 764251 Coming St / George St 764251 Coming St / George St 764251 Coming St / George St 764251 Coming St / King St 764303 Calhoun St / King St 764303 Calhoun St / King St	Sidewalk Sidewalk Sidewalk Sidewalk Sidewalk Sidewalk Sidewalk Sidewalk Sidewalk Sidewalk Sidewalk Sidewalk Sidewalk Sidewalk Sidewalk Sidewalk Sidewalk Sidewalk Sidewalk Sidewalk Sidewalk	Near Far Near Near Near	Y Y Y Y Y Y Y Y Y Y Y Y Y Y Y Y Y Y Y	N N N N N N N N N N N N N N N N N N N	N Y Y N Y N N N N N N N N N N N N N N N	N	N	Unknown Unknown Unknown Unknown Pole Mounted Pole Mounted Street Street Unknown Street None None None Pole Mounted Unknown Unknown Street	Unknown Unknown Unknown Unknown Unknown N N N N N Unknown Unknown Unknown Unknown Unknown Unknown Unknown Unknown Unknown N N N N N N N N N N N N N N N N N N N
511 512 513 514 515 516 517 518 521 522 523 524 525 526 527 528 529 530 531 532 532 533 534 535 536 537 538	2429163 Meeting St, Broand St 2429164 East Bay St, I Venduc Range 2429165 East Bay St, I Venduc Range 2429165 East Bay St, I Venduc Range 2429165 East Bay St, I Venduc Range 2483265 Morrison Dr / NoMo Apartment Complex 2559828 Reynolds Ave / Florida Ave 2518170 Meeting St, / Walnut St 2539368 Johnnie Dodds Blwd (Frontage Rd) / Cottingham Dr 2538026 King St / George St 2501529 Hwy 17/ George Browder Blwd 2456406 Campbell St / Yeamans Hall Rd 2456422 Yeamans Hall Rd / Yeamans Hall Rd 2456422 Yeamans Hall Rd / Yeamans Hall Rd 2394658 Fuel Farm Rd / Dreamliner Dr 2382249 Folly Rd / Nashmor Rd 2332149 Folly Rd / Nashmor Rd 23321140 Flwy 17 N / Market Center Blwd 2332154 Savage Rd / Etiwan Ave 2332211 Fort Johnson Rd / Freer St 2332210 Folly Rd / Lugene Glibs St 2505939 Fleming Rd / Peromenade Vista St 764251 Coming St / George St 764275 St Philip St / Liberty St 764293 Calponn St / King St 764327 Aquanum St / King St 764327 Aquanum St / King St 764327 Aquanum St / King St	Sidewalk Sidewalk Sidewalk Sidewalk Sidewalk Sidewalk Sidewalk Sidewalk Sidewalk Sidewalk Sidewalk Sidewalk Sidewalk Sidewalk Sidewalk Sidewalk Sidewalk Sidewalk Sidewalk Sidewalk Sidewalk Sidewalk Sidewalk Sidewalk Sidewalk Sidewalk	Near Far Near Near Near	Y Y Y Y Y Y Y Y Y Y Y Y Y Y Y Y Y Y Y	N N N N N N N N N N N N N N N N N N N	N Y Y N Y N N N N N N N N N N N N N N N	N N	N	Unknown Unknown Unknown Unknown Unknown Pole Mounted Pole Mounted Street Street Street Unknown Unknown Unknown Unknown Unknown Unknown Unknown None None None Unknown Street	Unknown Unknown Unknown Unknown Unknown N N N N N Unknown N N Unknown N N Unknown N N Unknown N N N N N N N N N N N N N N N N N N N
511 512 513 514 515 516 517 518 521 522 523 524 525 526 527 528 529 530 531 532 532 533 534 535 536 537 538	2429163 Meeting St, Broand St 2429164 East Bay St, I Venduc Range 2429165 East Bay St, I Venduc Range 2429165 East Bay St, I Venduc Range 2429165 East Bay St, I Venduc Range 2483265 Morrison Dr / NoMo Apartment Complex 2559828 Reynolds Ave / Florida Ave 2518170 Meeting St, / Walnut St 2539368 Johnnie Dodds Blwd (Frontage Rd) / Cottingham Dr 2538026 King St / George St 2501529 Hwy 17/ George Browder Blwd 2456406 Campbell St / Yeamans Hall Rd 2456422 Yeamans Hall Rd / Yeamans Hall Rd 2456422 Yeamans Hall Rd / Yeamans Hall Rd 2394658 Fuel Farm Rd / Dreamliner Dr 2382249 Folly Rd / Nashmor Rd 2332149 Folly Rd / Nashmor Rd 23321140 Flwy 17 N / Market Center Blwd 2332154 Savage Rd / Etiwan Ave 2332211 Fort Johnson Rd / Freer St 2332210 Folly Rd / Lugene Glibs St 2505939 Fleming Rd / Peromenade Vista St 764251 Coming St / George St 764275 St Philip St / Liberty St 764293 Calponn St / King St 764327 Aquanum St / King St 764327 Aquanum St / King St 764327 Aquanum St / King St	Sidewalk Sidewalk Sidewalk Sidewalk Sidewalk Sidewalk Sidewalk Sidewalk Sidewalk Sidewalk Sidewalk Sidewalk Sidewalk Sidewalk Sidewalk Sidewalk Sidewalk Sidewalk Sidewalk Sidewalk Sidewalk Sidewalk Sidewalk Sidewalk Sidewalk Sidewalk	Near Far Near Near Near	Y Y Y Y Y Y Y Y Y Y Y Y Y Y Y Y Y Y Y	N N N N N N N N N N N N N N N N N N N	N Y Y N Y N N N N N N N N N N N N N N N	N N	N	Unknown Unknown Unknown Unknown Unknown Pole Mounted Pole Mounted Street Street Street Unknown Unknown Unknown Unknown Unknown Unknown Unknown None None None Unknown Street	Unknown Unknown Unknown Unknown Unknown N N N N N Unknown N N Unknown N N Unknown N N Unknown N N N N N N N N N N N N N N N N N N N
511 512 513 514 515 516 517 518 521 522 523 524 525 526 527 528 529 529 530 531 532 533 534 535 537 538 538	2429164 East Bay St / Venduc Range 2429165 East Bay St / Venduc Range 2429165 East Bay St / Venduc Range 2429165 East Bay St / Calhoun St 2482462 East Bay St / Calhoun St 2483625 Morrison Dr / NoMO Apartment Complex 2483656 Morrison Dr / NoMO Apartment Complex 2483656 Morrison Dr / NoMO Apartment Complex 2483656 Morrison Dr / NoMO Apartment Complex 258983 Reynolds Ave / Florida Ave 25818170 Meeting St / Walnut St 258983 Reynolds Ave / Florida Ave 25818170 Meeting St / Walnut St 2583628 Nome Dodds Blvd (Frontage Rd) / Cottingham Dr 2583026 King St / George St 2591529 Hwy 17 / George Browder Blvd 2456402 Ceamans Hall Rd / Yeamans Hall Rd 2456402 Ceamans Hall Rd / Yeamans Hall Rd 2456402 Peraman Hall Rd / Yeamans Hall Plaza 2394658 Evel Farm Rd / Dreamliner Dr 239249 Folly Rd / Nashmor Rd 2517407 Hwy 17 N / Market Center Blvd 2333595 Savannah Hwy / Parkdale Dr 2332115 Savage Rd / Etlwan Ave 233211 Fort Lorbson Rd / Freer St 2322210 Folly Rd / Eugene Gibbs St 23625939 Fleming Rd / Fromenade Vista St 764251 Coming St / George St 764275 Te Rhillp St / Liberty St 764279 Calhoun St / King St 764303 Calhoun St / King St 764331 Rd Nomen St / Elizabeth St 7643213 Rd Nomen Rd / Robinson St	Sidewalk Sidewalk Sidewalk Sidewalk Sidewalk Sidewalk Sidewalk Sidewalk Sidewalk Sidewalk Sidewalk Sidewalk Sidewalk Sidewalk Sidewalk Sidewalk Sidewalk Sidewalk Sidewalk Sidewalk Sidewalk Sidewalk Sidewalk Sidewalk Sidewalk Sidewalk Sidewalk Sidewalk Sidewalk	Near Far Near Near Near	Y Y Y Y Y Y Y Y Y Y Y Y Y Y Y Y Y Y Y	N N N N N N N N N N N N N N N N N N N	N Y Y N N N N N N N N N N N N N N N N N	N N	N	Unknown Unknown Unknown Unknown Pole Mounted Pole Mounted Street Street Street Unknown Unknown Unknown Unknown Unknown Unknown Unknown Unknown Unknown Street None None None Pole Mounted Unknown Unknown Street	Unknown Unknown Unknown Unknown Unknown N N N N N Unknown Unknown Unknown Unknown Unknown Unknown Unknown N N N N N N N N N N N N N N N N N N N
511 512 513 514 515 516 517 518 521 522 523 524 525 526 527 528 529 529 530 531 531 532 532 532 533 534 535 536 537 538 539 539 539 539 539 539 539 539 539 539	2429163 Meeting St, Broad St 2429164 East Bay St, I Venduc Range 2429165 East Bay St, I Venduc Range 2429165 East Bay St, I Venduc Range 2429165 East Bay St, I Van Werter St 2428265 Morrison Dr / NoMo Apartment Complex 2428265 Morrison Dr / NoMo Apartment Complex 2428265 Morrison Dr / NoMo Apartment Complex 2428265 Morrison Meeting St, Walnut St 2538812 Nometing St, Walnut St 253842 Nometine Dodds Blwd (Frontage Rd) / Cottingham Dr 2538026 King St / George St 2501529 Hwy 17 George Browder Blwd 2456402 Campans Hall Rd 2456402 Campans Hall Rd 2456402 Campans Hall Rd 2456402 Campans Hall Rd 2456402 For Weamans Hall Rd 23294658 Fuel Farm Rd / Dreamliner Dr 23282249 Folly Rd / Nashmor Rd 2517407 Hwy 17 N / Market Center Blwd 2332115 Folly Rd / Vegen Gibbs St 23231246 Savage Rd / Etlwan Ave 2332211 Fort Johnson Rd / Freer St 2332210 Folly Rd / Legen Gibbs St 2505959 Croghan Spur Rd / Fielding Connector 2505939 Fleming Rd / Foremead Vista St 764251 Coming St / George St 764279 Calhoun St / King St 764279 Calhoun St / King St 764279 Calhoun St / King St 3332188 Remount Rd / Robinson St	Sidewalk Sidewalk Sidewalk Sidewalk Sidewalk Sidewalk Sidewalk Sidewalk Sidewalk Sidewalk Sidewalk Sidewalk Sidewalk Sidewalk Sidewalk Sidewalk Sidewalk Sidewalk Sidewalk Sidewalk Sidewalk Sidewalk Sidewalk Sidewalk Sidewalk Sidewalk	Near Far Near Near Near	Y Y Y Y Y Y Y Y Y Y Y Y Y Y Y Y Y Y Y	N N N N N N N N N N N N N N N N N N N	N Y Y N Y N N N N N N N N N N N N N N N	N N	N	Unknown Unknown Unknown Unknown Pole Mounted Pole Mounted Street Street Street Unknown Unknown Unknown Unknown Unknown Unknown Unknown Unknown Unknown Street	Unknown Unknown Unknown Unknown Unknown N N N N N Unknown Unknown Unknown Unknown Unknown Unknown Unknown Unknown N N Unknown N N V Y Unknown N N N N N N N N N N N N N N N N N N N
511 512 513 514 515 516 517 518 521 522 523 524 525 526 527 528 529 530 531 532 532 533 534 535 537 538 539 539 539 539 539 539 539 539 539 539	2429164 East Bay St / Venoud St 429164 East Bay St / Venduc Range 429165 East Bay St / Venduc Range 429165 East Bay St / Venduc Range 429165 East Bay St / Calhoun St 2483655 Morrison Dr / NoMo Apartment Complex 2483656 Morrison Dr / NoMo Apartment Complex 2555983 Reynolds Ave / Florida Ave 2555983 Reynolds Ave / Florida Ave 2513648 Johnnie Dodds Blud (Frontage Rd) / Cottingham Dr 2538026 King St / George St 2501529 Hay 17 / George Browder Blud 2456402 Campans Hall Rd / Venamans Hall Rd 2456402 Ceamans Hall Rd / Yeamans Hall Rd 2456402 Venamans Hall Rd / Yeamans Hall Rd 2517407 Hwy 17 N / Market Center Blud 2517407 Hwy 17 N / Market Center Blud 253294 Folk Rd / Nashmor Rd 2532214 Folk Rd / Nashmor Rd 2532214 Folk Johnson Rd / Free St 2332210 Folk Pd / Eugene Gibbs St 2505952 Croghan Spur Rd / Free St 2332110 Folk Pd / Eugene Gibbs St 2505952 Croghan Spur Rd / Free St 236205 Complan Spur Rd / Free St 2505952 Croghan Spur Rd / Free St 264257 St Phillip St / Liberty St 764275 Calhoun St / King St 764251 Coming St / George St 764303 Calhoun St / King St 764303 Calhoun St / King St 764303 Calhoun St / Flitzbeth St 770037 Warren St / St Philip St	Sidewalk Sidewalk Sidewalk Sidewalk Sidewalk Sidewalk Sidewalk Sidewalk Sidewalk Sidewalk Sidewalk Sidewalk Sidewalk Sidewalk Sidewalk Sidewalk Sidewalk Sidewalk Sidewalk Sidewalk Sidewalk Sidewalk Sidewalk Sidewalk Sidewalk Sidewalk Sidewalk Sidewalk Sidewalk Sidewalk	Near Far Near Near Near	Y Y Y Y Y Y Y Y Y Y Y Y Y Y Y Y Y Y Y	N N N N N N N N N N N N N N N N N N N	N Y Y N N N N N N N N N N N N N N N N N	N N	N	Unknown Unknown Unknown Unknown Unknown Pole Mounted Pole Mounted Street Street Street Unknown Unknown Unknown Unknown Unknown Unknown Unknown None None None None None Street Unknown Unknown Unknown Street Unknown Unknown Street Street Street Street Street None None None None None None None None	Unknown Unknown Unknown Unknown Unknown N N N N Unknown Unknown Unknown Unknown Unknown Unknown Unknown Unknown N N V Unknown N N V V Unknown N N N N N N N N N N N N N N N N N N N
511 512 513 514 515 516 517 518 521 522 523 524 525 526 527 528 529 530 531 532 532 533 534 535 537 538 539 539 539 539 539 539 539 539 539 539	2429164 East Bay St / Venoud St 429164 East Bay St / Venduc Range 429165 East Bay St / Venduc Range 429165 East Bay St / Venduc Range 429165 East Bay St / Calhoun St 2483655 Morrison Dr / NoMo Apartment Complex 2483656 Morrison Dr / NoMo Apartment Complex 2555983 Reynolds Ave / Florida Ave 2555983 Reynolds Ave / Florida Ave 2513648 Johnnie Dodds Blud (Frontage Rd) / Cottingham Dr 2538026 King St / George St 2501529 Hay 17 / George Browder Blud 2456402 Campans Hall Rd / Venamans Hall Rd 2456402 Ceamans Hall Rd / Yeamans Hall Rd 2456402 Venamans Hall Rd / Yeamans Hall Rd 2517407 Hwy 17 N / Market Center Blud 2517407 Hwy 17 N / Market Center Blud 253294 Folk Rd / Nashmor Rd 2532214 Folk Rd / Nashmor Rd 2532214 Folk Johnson Rd / Free St 2332210 Folk Pd / Eugene Gibbs St 2505952 Croghan Spur Rd / Free St 2332110 Folk Pd / Eugene Gibbs St 2505952 Croghan Spur Rd / Free St 236205 Complan Spur Rd / Free St 2505952 Croghan Spur Rd / Free St 264257 St Phillip St / Liberty St 764275 Calhoun St / King St 764251 Coming St / George St 764303 Calhoun St / King St 764303 Calhoun St / King St 764303 Calhoun St / Flitzbeth St 770037 Warren St / St Philip St	Sidewalk Sidewalk Sidewalk Sidewalk Sidewalk Sidewalk Sidewalk Sidewalk Sidewalk Sidewalk Sidewalk Sidewalk Sidewalk Sidewalk Sidewalk Sidewalk Sidewalk Sidewalk Sidewalk Sidewalk Sidewalk Sidewalk Sidewalk Sidewalk Sidewalk Sidewalk Sidewalk Sidewalk Sidewalk Sidewalk	Near Far Near Near Near	Y Y Y Y Y Y Y Y Y Y Y Y Y Y Y Y Y Y Y	N N N N N N N N N N N N N N N N N N N	N Y Y N Y N N N N N N N N N N N N N N N	N N	N	Unknown Unknown Unknown Unknown Unknown Pole Mounted Pole Mounted Street Street Street Unknown Unknown Unknown Unknown Unknown Unknown Unknown None None None None None Street Unknown Unknown Unknown Street Unknown Unknown Street Street Street Street Street None None None None None None None None	Unknown Unknown Unknown Unknown Unknown N N N N N Unknown Unknown Unknown Unknown Unknown Unknown Unknown Unknown N N Unknown N N V Y Unknown N N N N N N N N N N N N N N N N N N N
511 512 513 514 515 516 517 518 521 522 523 524 525 526 527 528 529 529 530 531 531 532 532 533 534 535 536 537 538 539 539 540 541 541 542 543 544 543 544 544 544 544 544 544 544	2429163 Meeting St, Broad St 2429164 East Bay St, I Venduc Range 2429165 East Bay St, I Venduc Range 2429165 East Bay St, I Venduc Range 2429165 East Bay St, I S. Market St 2428265 Morrison Dr / NoMo Apartment Complex 245518 East Bay St, Calhoun St 2483565 Morrison Dr / NoMo Apartment Complex 24551818 East Bay St, Calhoun St 2483565 Morrison Dr / NoMo Apartment Complex 255983 Reynolds Ave / Florida Ave 2518170 Meeting St, Walnut St 2539480 King St / George St 2531639 Hay 17 / George Browder Blvd 2456406 Campbell St, Vreamans Hall Rd 2456402 Veamans Hall Rd / Veamans Hall Rd 2456402 Veamans Hall Rd / Veamans Hall Rd 2456402 Veamans Hall Rd / Veamans Hall Rd 232249 Folly Rd / Nashmor Rd 2517407 Hwy 17 N / Market Center Blvd 2332154 Savage Rd / Etlwan Ave 2332211 Fort Johnson Rd / Freer St 2332216 Folly Rd / Legene Glibbs St 2505952 Croghan Spur Rd / Fielding Connector 25059393 Fleming Rd / Fromenade Vista St 764251 Coming St / George St 764257 St Philip St / Liberty St 764279 Calhoun St / King St 764327 Aquarium (Concord St) 2332188 Remount Rd / Robinson St 2332185 Klayage St (Far side)	Sidewalk Sidewalk Sidewalk Sidewalk Sidewalk Sidewalk Sidewalk Sidewalk Sidewalk Sidewalk Sidewalk Sidewalk Sidewalk Sidewalk Sidewalk Sidewalk Sidewalk Sidewalk Sidewalk Sidewalk Sidewalk Sidewalk Sidewalk Sidewalk Sidewalk Sidewalk Sidewalk Sidewalk Sidewalk Sidewalk Sidewalk Sidewalk Sidewalk	Near Far Near Near Near	Y Y Y Y Y Y Y Y Y Y Y Y Y Y Y Y Y Y Y	N N N N N N N N N N N N N N N N N N N	N Y Y N Y N N N N N N N N N N N N N N N	N N	N	Unknown Unknown Unknown Unknown Unknown Pole Mounted Street Street Street Unknown Unknown Unknown Unknown Unknown Unknown Unknown Unknown Unknown Some None None None Street Unknown Street	Unknown Unknown Unknown Unknown Unknown N N N N N Unknown Unknown Unknown Unknown Unknown Unknown Unknown Unknown N N Unknown N V Unknown N V Unknown N V Unknown N N V Unknown N N N N N N N N N N N N N N N N N N N
511 512 513 514 515 516 517 518 521 522 523 524 525 526 527 528 529 530 531 532 533 534 535 536 537 538 539 539 540 541	2429163 Meeting St, Broad St	Sidewalk Sidewalk Sidewalk Sidewalk Sidewalk Sidewalk Sidewalk Sidewalk Sidewalk Sidewalk Sidewalk Sidewalk Sidewalk Sidewalk Sidewalk Sidewalk Sidewalk Sidewalk Sidewalk Sidewalk Sidewalk Sidewalk Sidewalk Sidewalk Sidewalk Sidewalk Sidewalk Sidewalk Sidewalk Sidewalk Sidewalk Sidewalk Sidewalk Sidewalk Sidewalk Sidewalk Sidewalk	Near Far Near Near Near Near Mear Mid	Y Y Y Y Y Y Y Y Y Y Y Y Y Y Y Y Y Y Y	N N N N N N N N N N N N N N N N N N N	N Y Y N Y N N N N N N N N N N N N N N N	N N	N	Unknown Unknown Unknown Unknown Unknown Pole Mounted Pole Mounted Street Street Street Street Unknown Unknown Pole Mounted Unknown Unknown Unknown Street Unknown Unknown Unknown Unknown Unknown Unknown Street None Street None Street Street Street Street	Unknown Unknown Unknown Unknown Unknown N N N N Unknown Unknown Unknown Unknown Unknown Unknown Unknown Unknown N N N N N N N N N N N N N N N N N N N
511 512 513 514 515 516 517 518 521 522 523 524 525 526 527 528 529 529 530 531 531 532 532 533 534 535 536 537 538 539 539 539 539 539 539 539 539 539 539	2429161 Ass Hay St / Venoud St 24291615 East Bay St / Venduc Range 24291615 East Bay St / Venduc Range 24291615 East Bay St / Calhoun St 24291615 East Bay St / Calhoun St 24831655 Morrison Dr / NoMo Apartment Complex 2455618 East Bay St / Calhoun St 2483165 Morrison Dr / NoMo Apartment Complex 2455983 Reynolis Ave / Florida Ave 2618170 Meeting St / Walnut St 2538026 King St / George St 2536180 John Dedds Blud (Frontage Rd) / Cottingham Dr 2538026 King St / George St 2501529 Hwy 17 / George Browder Blud 2456402 Ceamans Hall Rd / Yeamans Hall Rd 2456402 Ceamans Hall Rd / Yeamans Hall Rd 2456402 Veamans Hall Rd / Preamans Hall Rd 232496128 Flug Harm Rd / Dreamliner Dr 2332149 Folly Rd / Nashmor Rd 2332149 Folly Rd / Nashmor Rd 2332151 Savage Rd / Etlwan Ave 2332211 Fort Johnson Rd / Freer St 2332210 Folly Rd / Legene Globs St 2505939 Fleming Rd / Fromende Vista St 764251 Coming St / George St 764257 St Phillip St / Liberty St 764279 Calhoun St / King St 764303 Calhoun St / King St 764303 Calhoun St / King St 770037 Warren St / St Phillip St 800535 Calhoun St / Meeting St (near side) 800536 Calhoun St / Meeting St (near side)	Sidewalk Sidewalk Sidewalk Sidewalk Sidewalk Sidewalk Sidewalk Sidewalk Sidewalk Sidewalk Sidewalk Sidewalk Sidewalk Sidewalk Sidewalk Sidewalk Sidewalk Sidewalk Sidewalk Sidewalk Sidewalk Sidewalk Sidewalk Sidewalk Sidewalk Sidewalk Sidewalk Sidewalk Sidewalk Sidewalk Sidewalk Sidewalk Sidewalk Sidewalk Sidewalk Sidewalk Sidewalk Sidewalk Sidewalk Sidewalk Sidewalk	Near Far Near Near Near	Y Y Y Y Y Y Y Y Y Y Y Y Y Y Y Y Y Y Y	N N N N N N N N N N N N N N N N N N N	N Y Y N Y N N N N N N N N N N N N N N N	N N	N	Unknown Unknown Unknown Unknown Pole Mounted Pole Mounted Street Street Street Unknown Street	Unknown Unknown Unknown Unknown Unknown N N N N N Unknown Unknown Unknown Unknown Unknown Unknown Unknown Unknown N N Unknown N V Unknown N V Unknown N V Unknown N N V Unknown N N N N N N N N N N N N N N N N N N N
511 512 513 514 515 516 517 518 521 522 523 524 525 526 527 528 529 529 530 531 531 532 532 533 534 535 536 537 538 539 539 539 539 539 539 539 539 539 539	2429161 Ass Hay St / Venoud St 24291615 East Bay St / Venduc Range 24291615 East Bay St / Venduc Range 24291615 East Bay St / Calhoun St 24291615 East Bay St / Calhoun St 24831655 Morrison Dr / NoMo Apartment Complex 2455618 East Bay St / Calhoun St 2483165 Morrison Dr / NoMo Apartment Complex 2455983 Reynolis Ave / Florida Ave 2618170 Meeting St / Walnut St 2538026 King St / George St 2536180 John Dedds Blud (Frontage Rd) / Cottingham Dr 2538026 King St / George St 2501529 Hwy 17 / George Browder Blud 2456402 Ceamans Hall Rd / Yeamans Hall Rd 2456402 Ceamans Hall Rd / Yeamans Hall Rd 2456402 Veamans Hall Rd / Preamans Hall Rd 232496128 Flug Harm Rd / Dreamliner Dr 2332149 Folly Rd / Nashmor Rd 2332149 Folly Rd / Nashmor Rd 2332151 Savage Rd / Etlwan Ave 2332211 Fort Johnson Rd / Freer St 2332210 Folly Rd / Legene Globs St 2505939 Fleming Rd / Fromende Vista St 764251 Coming St / George St 764257 St Phillip St / Liberty St 764279 Calhoun St / King St 764303 Calhoun St / King St 764303 Calhoun St / King St 770037 Warren St / St Phillip St 800535 Calhoun St / Meeting St (near side) 800536 Calhoun St / Meeting St (near side)	Sidewalk Sidewalk Sidewalk Sidewalk Sidewalk Sidewalk Sidewalk Sidewalk Sidewalk Sidewalk Sidewalk Sidewalk Sidewalk Sidewalk Sidewalk Sidewalk Sidewalk Sidewalk Sidewalk Sidewalk Sidewalk Sidewalk Sidewalk Sidewalk Sidewalk Sidewalk Sidewalk Sidewalk Sidewalk Sidewalk Sidewalk Sidewalk Sidewalk Sidewalk Sidewalk Sidewalk Sidewalk Sidewalk Sidewalk Sidewalk Sidewalk	Near Far Near Near Near Near Mear Mid	Y Y Y Y Y Y Y Y Y Y Y Y Y Y Y Y Y Y Y	N N N N N N N N N N N N N N N N N N N	N Y Y N Y N N N N N N N N N N N N N N N	N N	N	Unknown Unknown Unknown Unknown Pole Mounted Pole Mounted Street Street Street Unknown Street	Unknown Unknown Unknown Unknown Unknown N N N N Unknown Unknown Unknown Unknown Unknown Unknown Unknown Unknown N N N N N N N N N N N N N N N N N N N
511 512 513 513 514 515 516 517 518 521 522 523 524 525 526 527 528 529 529 530 531 532 532 533 534 534 535 536 537 538 539 539 539 539 539 539 539 539 539 539	2429163 Meeting St, Broad St 2429164 East Bay St, I Venduc Range 2429165 East Bay St, I Venduc Range 2429165 East Bay St, I Venduc Range 2429165 East Bay St, I Venduc Range 2483165 Morrison Dr / NoMo Apartment Complex 255983 Reynolis Ave / Florida Ave 2518170 Meeting St, Walnut St 2573648 Johnnie Dodds Blwd (Frontage Rd) / Cottingham Dr 2538026 King St / George St 2501529 Hwy 17 / George Browder Blwd 2456406 Campbell St / Yeamans Hall Rd 2456402 Yeamans Hall Rd / Yeamans Hall Rd 2456402 Yeamans Hall Rd / Yeamans Hall Plaza 2494658 Fuel Farm Rd / Dreamliner Dr 2382249 Folly Rd / Nashmor Rd 2332140 Flwy 17 / M / Market Center Blwd 2332154 Savage Rd / Etlwan Ave 2332111 Fort Johnson Rd / Freer St 2332110 Fort Johnson Rd / Freer St 233210 Folly Rd / Lugene Gibbs St 2505952 Croghan Spur Rd / Flelding Connector 2505939 Fleming St / George St 764257 St Philip St / Liberty St 764297 Calboun St / King St 764303 Calhoun St / Kilsabeth St 233218 Remount Rd / Robinson St 770037 Warren St / St Philip St 2405830 Calhoun St / Meeting St (near side) 800336 Calhoun St / Meeting St (near side) 800336 Calhoun St / Coming St 794758 Meeting St / Coming St	Sidewalk Sidewalk Sidewalk Sidewalk Sidewalk Sidewalk Sidewalk Sidewalk Sidewalk Sidewalk Sidewalk Sidewalk Sidewalk Sidewalk Sidewalk Sidewalk Sidewalk Sidewalk Sidewalk Sidewalk Sidewalk Sidewalk Sidewalk Sidewalk Sidewalk Sidewalk Sidewalk Sidewalk Sidewalk Sidewalk Sidewalk Sidewalk Sidewalk Sidewalk Sidewalk Sidewalk Sidewalk Sidewalk Sidewalk	Near Far Near Near Near Mear Mid	Y Y Y Y Y Y Y Y Y Y Y Y Y Y Y Y Y Y Y	N N N N N N N N N N N N N N N N N N N	N Y Y N Y N N N N N N N N N N N N N N N	N N	N	Unknown Unknown Unknown Unknown Unknown Pole Mounted Pole Mounted Street Street Street Unknown Unknown Unknown Unknown Unknown Unknown Unknown Unknown Wone None None None None None Street	Unknown Unknown Unknown Unknown Unknown N N N N Unknown Unknown Unknown Unknown Unknown Unknown Unknown Unknown N N N N N N N N N N N N N N N N N N N
511 512 513 514 515 516 517 518 521 522 523 524 525 526 527 528 529 530 531 531 532 533 534 535 536 537 539 539 540 541 542 543 544 545 546 546 546 547	2429164 East Bay St / Venduc Range 2429165 East Bay St / Venduc Range 2429165 East Bay St / Venduc Range 2429165 East Bay St / S. Market St 2429165 East Bay St / Calhoun St 2483165 Morrison Dr / NoMo Apartment Complex 2455618 East Bay St / Calhoun St 2483165 Morrison Dr / NoMo Apartment Complex 2455983 Reynolis Awe / Florida Awe 2518170 Meeting St / Walnut St 25398026 King St / George St 25398026 King St / George St 2531629 Hay 17 / George Browder Blvd 2456406 Campbell St / Veamans Hall Rd 2456402 Ceamans Hall Rd / Yeamans Hall Rd 2456402 Veamans Hall Rd / Yeamans Hall Plaza 2394658 Fuel Farm Rd / Dreamliner Dr 2332249 Folly Rd / Nashmor Rd 2517407 Hwy 17 N / Market Center Blvd 2332211 Foll Rd / Vegene Gibb Company 2332211 Fort Johnson Rd / Freer St 23322116 Folly Rd / Legene Gibb Competor 2505939 Fleming Rd / Freemed Vista St 764251 Coming St / George St 764251 Coming St / George St 764251 Coming St / George St 764303 Calhoun St / King St 764303 Calhoun St / King St 764303 Calhoun St / King St 764230 Warren St / St Philip St 2423210 Foll Rd Vegene Gibb Inson St 770037 Warren St / St Philip St 242329 Keeting St / Coming St (George St 764259 St Philip St / Liberty St 764279 St Philip St / Charlotte St 770040 Calhoun St / King St 764289 Meethoun St / King St 794758 Meeting St / Charlotte St	Sidewalk Sidewalk Sidewalk Sidewalk Sidewalk Sidewalk Sidewalk Sidewalk Sidewalk Sidewalk Sidewalk Sidewalk Sidewalk Sidewalk Sidewalk Sidewalk Sidewalk Sidewalk Sidewalk Sidewalk Sidewalk Sidewalk Sidewalk Sidewalk Sidewalk Sidewalk Sidewalk Sidewalk Sidewalk Sidewalk Sidewalk Sidewalk Sidewalk Sidewalk Sidewalk Sidewalk Sidewalk Sidewalk Sidewalk Sidewalk Sidewalk Sidewalk Sidewalk Sidewalk Sidewalk Sidewalk Sidewalk	Near Far Near Near Near Near Mear Mid	Y Y Y Y Y Y Y Y Y Y Y Y Y Y Y Y Y Y Y	N N N N N N N N N N N N N N N N N N N	N	N N	N	Unknown Unknown Unknown Unknown Pole Mounted Pole Mounted Street Street Street Unknown Street	Unknown Unknown Unknown Unknown Unknown N N N N N Unknown Unknown Unknown Unknown Unknown Unknown Unknown Unknown N N N N Unknown N N N Unknown Unknown N N N Unknown N N N N Unknown N N N N N N N N N N N N N N N N N N N
511 512 513 513 514 515 516 517 518 521 522 523 524 525 526 527 528 529 530 531 532 533 534 535 536 537 538 539 540 541 542 543 544 543 544 546 547 548	2429163 Meeting St, Broad St 2429164 Ears Bay St, I Venduc Range 2429165 Ears Bay St, I Sankret St 2483265 Morrison Dr / NoMo Apartment Complex 2559828 Reynolis Ave / Floridra Ave 2518170 Meeting St, Walnut St 253948 John Ded St Market Complex 2539405 King St, I George St 251529 Hwy 17, George Browder Blvd 2456406 Campbell St, I Yeamans Hall Rd 2456422 Yeamans Hall Rd / Yeamans Hall Rd 2456422 Yeamans Hall Rd / Yeamans Hall Rd 23294658 Fuel Farm Rd / Dreamliner Dr 2382249 Folly Rd / Nashmor Rd 2332145 Savage Rd / Etiwan Ave 2332211 Fort Johnson Rd / Freer St 2332210 Folly Rd / Legene Glibbs St 2505939 Fleming Rd / Peromenade Vista St 764251 Coming St / George St 764257 St Philip St / Liberty St 764297 Calboun St / King St 764327 Aquarium (Concord St) 2332188 Remount Rd / Robinson St 700037 Warren St / St Philip St 240281 Son St / Yearing St 764293 Wentworth St / Coming St 764293 Wentworth St / Coming St 764293 Wentworth St / Coming St 764293 Philip St / Calboun St / Meeting St (far side) 808176 St Philip St / Calboun St / Philip St 764291 King St / Coming St 764291 King St / Calboun St / Philip St 764201 King St / Queen St 76421 King St / Queen St	Sidewalk Sidewalk Sidewalk Sidewalk Sidewalk Sidewalk Sidewalk Sidewalk Sidewalk Sidewalk Sidewalk Sidewalk Sidewalk Sidewalk Sidewalk Sidewalk Sidewalk Sidewalk Sidewalk Sidewalk Sidewalk Sidewalk Sidewalk Sidewalk Sidewalk Sidewalk Sidewalk Sidewalk Sidewalk Sidewalk Sidewalk Sidewalk Sidewalk Sidewalk Sidewalk Sidewalk Sidewalk Sidewalk Sidewalk Sidewalk Sidewalk Sidewalk Sidewalk Sidewalk Sidewalk Sidewalk Sidewalk Sidewalk Sidewalk Sidewalk Sidewalk Sidewalk Sidewalk Sidewalk Sidewalk Sidewalk Sidewalk	Near Far Near Near Near Mear Mid	Y Y Y Y Y Y Y Y Y Y Y Y Y Y Y Y Y Y Y	N N N N N N N N N N N N N N N N N N N	N	N N	N	Unknown Unknown Unknown Unknown Unknown Pole Mounted Pole Mounted Street Street Street Unknown Unknown Unknown Unknown Unknown Unknown Unknown Unknown Unknown Wone None None None Vone Unknown Unknown Unknown Street	Unknown Unknown Unknown Unknown Unknown N N N N Unknown Unknown Unknown Unknown Unknown Unknown Unknown Unknown N N N N N N N N N N N N N N N N N N N
511 512 513 513 514 515 516 517 518 521 522 523 524 525 526 527 528 529 530 531 532 533 534 535 536 537 538 539 540 541 542 543 544 543 544 546 547 548	2429164 East Bay St / Venduc Range 2429165 East Bay St / Venduc Range 2429165 East Bay St / Venduc Range 2429165 East Bay St / S. Market St 2429165 East Bay St / Calhoun St 2483165 Morrison Dr / NoMo Apartment Complex 2455618 East Bay St / Calhoun St 2483165 Morrison Dr / NoMo Apartment Complex 2455983 Reynolis Awe / Florida Awe 2518170 Meeting St / Walnut St 25398026 King St / George St 25398026 King St / George St 2531629 Hay 17 / George Browder Blvd 2456406 Campbell St / Veamans Hall Rd 2456402 Ceamans Hall Rd / Yeamans Hall Rd 2456402 Veamans Hall Rd / Yeamans Hall Plaza 2394658 Fuel Farm Rd / Dreamliner Dr 2332249 Folly Rd / Nashmor Rd 2517407 Hwy 17 N / Market Center Blvd 2332211 Foll Rd / Vegene Gibb Company 2332211 Fort Johnson Rd / Freer St 23322116 Folly Rd / Legene Gibb Competor 2505939 Fleming Rd / Freemed Vista St 764251 Coming St / George St 764251 Coming St / George St 764251 Coming St / George St 764303 Calhoun St / King St 764303 Calhoun St / King St 764303 Calhoun St / King St 764230 Warren St / St Philip St 2423210 Foll Rd Vegene Gibb Inson St 770037 Warren St / St Philip St 242329 Keeting St / Coming St (George St 764259 St Philip St / Liberty St 764279 St Philip St / Charlotte St 770040 Calhoun St / King St 764289 Meethoun St / King St 794758 Meeting St / Charlotte St	Sidewalk Sidewalk Sidewalk Sidewalk Sidewalk Sidewalk Sidewalk Sidewalk Sidewalk Sidewalk Sidewalk Sidewalk Sidewalk Sidewalk Sidewalk Sidewalk Sidewalk Sidewalk Sidewalk Sidewalk Sidewalk Sidewalk Sidewalk Sidewalk Sidewalk Sidewalk Sidewalk Sidewalk Sidewalk Sidewalk Sidewalk Sidewalk Sidewalk Sidewalk Sidewalk Sidewalk Sidewalk Sidewalk Sidewalk Sidewalk Sidewalk Sidewalk Sidewalk Sidewalk Sidewalk Sidewalk Sidewalk	Near Far Near Near Near Mear Mid	Y Y Y Y Y Y Y Y Y Y Y Y Y Y Y Y Y Y Y	N N N N N N N N N N N N N N N N N N N	N	N N	N	Unknown Unknown Unknown Unknown Pole Mounted Pole Mounted Street Street Street Unknown Street	Unknown Unknown Unknown Unknown Unknown N N N N N Unknown Unknown Unknown Unknown Unknown Unknown Unknown Unknown N N N N Unknown N N N Unknown Unknown N N N Unknown N N N N Unknown N N N N N N N N N N N N N N N N N N N
511 512 513 514 515 516 517 518 521 522 523 524 525 526 527 528 529 530 531 531 532 533 534 535 537 539 539 531 531 532 533 534 535 536 537 537 538 539 539 539 539 539 539 539 539 539 539	2429164 East Bay St / Venduc Range 2429165 East Bay St / Venduc Range 2429165 East Bay St / Calhoun St 2429165 East Bay St / Calhoun St 2483656 Morrison Dr / NoMo Apartment Complex 2455618 East Bay St / Calhoun St 2483656 Morrison Dr / NoMo Apartment Complex 2455618 Omrison Dr / NoMo Apartment Complex 2455618 Description Meeting St / Walnut St 2483656 Morrison Dr / NoMo Apartment Complex 2559898 Reynolis Awe / Florida Awe 2518107 Meeting St / Walnut St 2559898 Reynolis Dodds Blwd (Frontage Rd) / Cottingham Dr 2538026 King St / George St 2501529 Hwy 17 / George Browder Blwd 2456402 Ceamban Hall Rd / Yeamans Hall Rd 2456402 Ceamban Hall Rd / Yeamans Hall Plaza 2394658 Fuel Farm Rd / Dreamliner Dr 2392169 Suel Farm Rd / Dreamliner Dr 2392129 Folly Rd / Nashmor Rd 2517407 Hwy 17 N / Market Center Blwd 2332211 Fort Johnson Rd / Etwan Ave 2332211 Fort Johnson Rd / Freer St 2332211 Fort Johnson Rd / Freer St 2332210 Folly Rd / Ugenge Gibbs St 2505939 Fleming Rd / Fromenade Vista St 764251 Coming Rd / Feorge St 764251 Coming Rd / Feorge St 764251 Coming Rd / Feorge St 764251 Coming St / George St 764303 Calhoun St / King St 764303 Calhoun St / King St 764303 Calhoun St / King St 764230 Meeting St / Phillip St 2423248 Remount Rd / Robinson St 770037 Warren St / St Phillip St 764239 Meeting St / Charlotte St 770404 Calhoun St / Meeting St (rar side) 808176 St Phillip St 764224 Meeterofter Ravk	Sidewalk Sidewalk Sidewalk Sidewalk Sidewalk Sidewalk Sidewalk Sidewalk Sidewalk Sidewalk Sidewalk Sidewalk Sidewalk Sidewalk Sidewalk Sidewalk Sidewalk Sidewalk Sidewalk Sidewalk Sidewalk Sidewalk Sidewalk Sidewalk Sidewalk Sidewalk Sidewalk Sidewalk Sidewalk Sidewalk Sidewalk Sidewalk Sidewalk Sidewalk Sidewalk Sidewalk Sidewalk Sidewalk Sidewalk Sidewalk Sidewalk Sidewalk Sidewalk Sidewalk Sidewalk Sidewalk Sidewalk Sidewalk Sidewalk Sidewalk Sidewalk Sidewalk Sidewalk Sidewalk Sidewalk Sidewalk Sidewalk Sidewalk Sidewalk Sidewalk Sidewalk Sidewalk Sidewalk Sidewalk Sidewalk Sidewalk Sidewalk Sidewalk	Near Far Near Near Near Mear Mid	Y Y Y Y Y Y Y Y Y Y Y Y Y Y Y Y Y Y Y	N N N N N N N N N N N N N N N N N N N	N	N N	N	Unknown Unknown Unknown Unknown Pole Mounted Pole Mounted Street Street Street Unknown Street	Unknown Unknown Unknown Unknown Unknown N N N N N Unknown Unknown Unknown Unknown Unknown Unknown Unknown Unknown N N N N Unknown N N N Unknown Unknown N N N Unknown N N N N Unknown N N N N N N N N N N N N N N N N N N N
511 512 513 513 514 515 516 517 518 521 522 523 524 525 526 527 528 529 529 530 531 532 533 534 535 536 537 538 539 540 541 542 543 544 545 546 547 548 548 548 548 548 548 548 548 548 548	2429163 Meeting St, Broad St 2429164 Ears Bay St, I Venduc Range 2429165 Ears Bay St, I Sankret St 2483265 Morrison Dr / NoMo Apartment Complex 2559828 Reynolis Ave / Floridra Ave 2518170 Meeting St, Walnut St 253948 John Ded St Market Complex 2539405 King St, I George St 251529 Hwy 17, George Browder Blvd 2456406 Campbell St, I Yeamans Hall Rd 2456422 Yeamans Hall Rd / Yeamans Hall Rd 2456422 Yeamans Hall Rd / Yeamans Hall Rd 23294658 Fuel Farm Rd / Dreamliner Dr 2382249 Folly Rd / Nashmor Rd 2332145 Savage Rd / Etiwan Ave 2332211 Fort Johnson Rd / Freer St 2332210 Folly Rd / Legene Glibbs St 2505939 Fleming Rd / Peromenade Vista St 764251 Coming St / George St 764257 St Philip St / Liberty St 764297 Calboun St / King St 764327 Aquarium (Concord St) 2332188 Remount Rd / Robinson St 700037 Warren St / St Philip St 240281 Son St / Yearing St 764293 Wentworth St / Coming St 764293 Wentworth St / Coming St 764293 Wentworth St / Coming St 764293 Philip St / Calboun St / Meeting St (far side) 808176 St Philip St / Calboun St / Philip St 764291 King St / Coming St 764291 King St / Calboun St / Philip St 764201 King St / Queen St 76421 King St / Queen St	Sidewalk Sidewalk Sidewalk Sidewalk Sidewalk Sidewalk Sidewalk Sidewalk Sidewalk Sidewalk Sidewalk Sidewalk Sidewalk Sidewalk Sidewalk Sidewalk Sidewalk Sidewalk Sidewalk Sidewalk Sidewalk Sidewalk Sidewalk Sidewalk Sidewalk Sidewalk Sidewalk Sidewalk Sidewalk Sidewalk Sidewalk Sidewalk Sidewalk Sidewalk Sidewalk Sidewalk Sidewalk Sidewalk Sidewalk Sidewalk Sidewalk Sidewalk Sidewalk Sidewalk Sidewalk Sidewalk Sidewalk Sidewalk Sidewalk Sidewalk Sidewalk Sidewalk Sidewalk Sidewalk Sidewalk Sidewalk Sidewalk	Near Far Near Near Near Mear Mid	Y Y Y Y Y Y Y Y Y Y Y Y Y Y Y Y Y Y Y	N N N N N N N N N N N N N N N N N N N	N	N N	N	Unknown Unknown Unknown Unknown Unknown Pole Mounted Pole Mounted Street Street Street Unknown Unknown Unknown Unknown Unknown Unknown Unknown Unknown Unknown Wone None None None Vone Unknown Unknown Unknown Street	Unknown Unknown Unknown Unknown Unknown N N N N N Unknown Unknown Unknown Unknown Unknown Unknown Unknown Unknown Unknown N N N N N V Unknown N N N N N N N N N N N N N N N N N N N

552 764249 King St / Wentworth St 553 2388624 Savannah Hwy / Apollo Rd									
2388624 Savannah Hwy / Apollo Rd	Sidewalk		Y N	N			N	Street	N
							N	Street	N
554 764331 King St / Morris St	Sidewalk		Y N	N			N	Street	N
764216 Meeting St / Chalmers St	Shelter; Sidewalk	Mid	Y N	Y	Y	N	Y	Pole Mounted	Y
556 764846 Concord St / Cumberland St	Sidewalk	Mid	Y N	N	N	N	N	Street	N
557 764866 Market St / East Bay St	Sidewalk		Y N	N			N	Street	N
764867 Market St / Meeting St	Sidewalk		Y N	N N			N	Street	N
559 2505951 Croghan Spur Rd / Albemarle Rd	Sidewalk	Far		onated Y	N	N	N	None	V V
	Shelter: Sidewalk		Y N	N N	IN .	IN .	Y	Street	
									Y
561 800537 King St / Calhoun St	Sidewalk		Y N	N			N	Street	N
562 800538 Broad St / Church St	Sidewalk		Y N	N			N	Street	N
563 764293 King St / Vanderhorst St	Sidewalk		Y N	N			N	Street	N
764355 Spring St / Meeting St	Shelter; Sidewalk; Bus Pull-off Lane	Mid	Y N	N	Y	N	Y	Pole Mounted	Y
565 764272 Bee St / VA Hospital	Shelter: Sidewalk		Y N	N			Y	Street	٧
764282 Lockwood Dr / Westedge St	Bench; Sidewalk			onated Y	Y	N	N	Solar on bus stop sign post	N N
764325 President St / Line St				N N			- N	Color on bus stop sign post	- IV
	Shelter; Sidewalk	Near	Y N		Y	N	Y	Solar on bus stop sign post	Y
764345 Fishburne St / Burke High School	Sidewalk	Near	Y N	Y	N	N	N	Solar on bus stop sign post	N
569 800541 Courtenay Dr / Doughty St	Sidewalk		Y N	N			N	Street	N
570 764296 Cannon St / President St	Shelter; Sidewalk		Y N	N			Υ	Street	Υ
764312 Cannon St / Rutledge Ave	Bench; Sidewalk	Near	Y Y	Υ	Υ	Υ	N	Street	Υ
772 764332 Cannon St / Coming St	Sidewalk	THE UT	Y N	N N	•	· · · · · · · · · · · · · · · · · · ·	N	Street	v
773 764342 Cannon St / St Philip St	Sidewalk		Y N	N N			N	Street	N
									N
574 800539 Calhoun St / St Philip St	Sidewalk	Near	Y N	Y	Y	N	N	Pole Mounted	Y
800540 Calhoun St / Jonathan Lucas St (far side)	Sidewalk		Y N	N			N	Street	N
576 764243 Savannah Hwy / Nicholson St	Bench, Sidewalk; Crosswalk		Y Y	Y			N	Street	N
764305 Cannon St / Ashley Ave	Sidewalk		Y N	N N			N	Street	N N
764308 Savannah Hwy / Stinson Dr	Sidewalk		Y N	N N			N	Street	N
764230 Savannah Hwy / Wesley Dr	Bench; Sidewalk		Y Y	N			N	Street	N
764238 Savannah Hwy / John Wesley Church							N	Street	N
581 764253 Savannah Hwy / Coburg Rd	Shelter; Sidewalk	Near	Y N	Y	Y	N	Y	Solar in Shelter	Y
582 2335526 Citadel Mall / S. Park Circle	•						N	None	N N
583 764262 Savannah Hwy / West Oak Forest Dr	Bench; Sidewalk; Crosswalk		v v	V			N	Street	V
704270 Courses have a Polest UK			, T	Y					T
764270 Savannah Hwy / Briarcliff Dr	Sidewalk		Y N	N			N	Street	N
764277 Savannah Hwy / Markfield Dr	Shelter; Sidewalk; Crosswalk		Y N	Y			Y	Street	Y
764283 Savannah Hwy / White Oak Dr	Sidewalk	Near	Y Y- Do	onated N	N	N	N	Solar on bus stop sign post	N
587 764294 Savannah Hwy / Braxton Ave	Sidewalk	Mid	Y N	N	N	N	N	Solar on bus stop sign post	N
588 819680 Savannah Hwy / Orleans				N			N	Street	N
819680 Savannan Hwy / Unleans 889 819683 Savannah Hwy / Wappoo Rd	Shelter: Sidewalk	Near	٧		Y	N	Y	Solar in Shelter	IN V
					Ť	N			Ť
590 819684 Savannah Hwy / Parkwood Estates Dr	Sidewalk		Y N	N			N	Street	N
591 819685 Savannah Hwy / Stocker Dr			Y- Do	onated			N	None	N
592 819689 Savannah Hwy / West Harrison Rd			N				N	None	N
593 764287 Cannon St / Wescott St	Sidewalk		Y N	N			N	Pole Mounted	ν
	Sidewalk: Crosswalk		Y N	Y	N	N	N		N
		Near			IN .	N		Solar on bus stop sign post	
794766 Savannah Hwy / Colyem Rd	Sidewalk		Y N	N			N	Street	N
597 794779 Spring St / Rutledge Ave	Sidewalk		Y N	N			N	Street	N
599 764304 Spring St / President St	Shelter; Sidewalk		Y N	N			Y	Street	Y
500 764336 Spring St / Ashe St	Sidewalk		Y N	N N			N	Street	N N
501 2562467 Savage Rd / Etiwan Ave	Sidewalk		Y N	N N	Υ	N	N	None	N N
	Sidewalk	IVIIU	1 IN	IN .	<u> </u>	IN .	N		
764373 Castlewood Blvd / Savage Rd								Street	N
503 2320181 Glenn McConnell Pkwy / Goodwill Way							N	None	N
764391 Castlewood Blvd / Sir Scott Pl							N	Street	N
800706 Savannah Hwy / Parkdale Dr	Sidewalk	Mid	Y N	N	N	N	N	Street	N
819703 Charlie Hall Blvd / Charleston Dorchester Mental Health Center	Shelter; Sidewalk	Mid	Y N	N N	N N	N	٧	None	ν
819705 Magwood Dr / Ashley Crossing Plaza	Sidewalk		Y N	N N	14	14	N N	None	NI NI
									N .
08 819865 Charlie Hall Blvd / Medical Park	Sidewalk		Y N	N			N	Street	N
09 819867 Charlie Hall Blvd / Magwood Dr	Sidewalk			N			N	Street	N
			Y N					Street	
510 819697 Skylark Dr / Savannah Hwy (East Side)			Y N				N		N
819697 Skylark Dr / Savannah Hwy (East Side) 764395 Citadel Mall	Two Shelters: Sidewalk	Mid	N		N	N			N V
764395 Citadel Mall	Two Shelters; Sidewalk		N N N	N	N N	N N	Υ	Solar on bus stop sign post	Υ
11 764395 Citadel Mall 12 764452 Bon Secours-St Francis Hospital	Bench	Near	N N Y Y- Do	N onated Y	N N	N N	Y N	Solar on bus stop sign post Solar on bus stop sign post	Y N
511 764395 Citadel Mall 512 764452 Bon Secours-St Francis Hospital 513 764502 Bees Ferry Rd Walmart	Bench Sidewalk	Near	N N Y Y- Doi Y N	N onated Y N			Y N N	Solar on bus stop sign post Solar on bus stop sign post Pole Mounted	Y
11 764395 Citadel Mall 12 764452 Bon Secours-St Francis Hospital 13 764502 Bees Ferry Rd Walmart 14 764789 Magwood Dr / Henry Tecklenburg Dr	Bench	Near	N N Y Y- Do	N onated Y		N	Y N	Solar on bus stop sign post Solar on bus stop sign post	Y N
11 764395 Citadel Mall 12 764452 Bon Secours-St Francis Hospital 13 764502 Bees Ferry Rd Walmart 14 764789 Magwood Dr / Henry Tecklenburg Dr	Bench Sidewalk	Near	N N N Y Y- Doi Y N Y N	N onated Y N			Y N N	Solar on bus stop sign post Solar on bus stop sign post Pole Mounted	Y N
111 764395 Citadel Mall 122 764452 Bon Secours-St Francis Hospital 136 764502 Bees Ferry Rd Walmart 141 764789 Magwood Dr / Henry Tecklenburg Dr 152 2519779 Remount Rd / Rivers Ave	Bench Sidewalk Sidewalk; Wooden Gazebo	Near	N N N Y Y- Doi Y N Y N	N onated Y N N		N	Y N N	Solar on bus stop sign post Solar on bus stop sign post Pole Mounted Street	Y N N Y
11. 764395 Citadel Mall 12. 764452 Bon Secours-St Francis Hospital 13. 764502 Bees Ferry Rd Walmart 14. 764789 Magwood Dr / Henry Tecklenburg Dr 15. 2519779 Remount Rd / Rivers Ave 16. 819702 Glenn McConnell Pkwy / Waterstone Ln	Bench Sidewalk Sidewalk; Wooden Gazebo	Near	N N N Y Y- Doi Y N Y Y- Cor	N onated Y N N		N	Y N N N	Solar on bus stop sign post Solar on bus stop sign post Polle Mounted Street None Street	Y N N Y N
11. 764395 Citadel Mall 12. 764425 Bon Secours-St Francis Hospital 13. 764502 Bees Ferry Rd Walmart 14. 764789 Magwood Dr / Henry Tecklenburg Dr 15 2519779 Remount Rd / Rivers Ave 16 819702 Glenn McConnell Pkwy / Waterstone Ln 17 819707 Henry Tecklenburg Dr @ Charleston ENT	Bench Sidewalk Sidewalk; Wooden Gazebo	Near	N N N Y Y- Doi Y N Y N	N onated Y N N		N	Y N N N N N N	Solar on bus stop sign post Solar on bus stop sign post Pole Mounted Street None Street	Y N N Y N N N N N N N N N N N N N N N N
111 764395 Citadel Mall 12 764452 Bon Secours-St Francis Hospital 138 764502 Bees Ferry Rd Walmart 141 764789 Magwood Dr / Henry Tecklenburg Dr 151 2519779 Remount Rd / Rivers Ave 16 819702 Glenn McConnell Pkwy / Waterstone Ln 17 819707 Henry Tecklenburg Dr @ Charleston ENT 18 819705 Savage Rd / Castlewood Dr	Bench Sidewalk Sidewalk; Wooden Gazebo Sidewalk; Bench	Near	N N N Y Y- Doi Y N Y Y N Y Y- Coi N	nonated Y N N N N N N N N N N N N N N N N N N		N	Y N N N N N N N N N	Solar on bus stop sign post Solar on bus stop sign post Pole Mounted Street Street Street Street Street	Y N N Y N N
11. 764395 Citadel Mall 12. 764425 Bon Secour-St Francis Hospital 13. 764502 Bees Ferry, Rd Walmart 14. 764789 Magwood Dr / Henry Tecklenburg Dr 15. 2519779 Remount Rd / Rivers Ave 16. 819702 Glenn McConnell Pkwy / Waterstone Ln 17. 819707 Henry Tecklenburg Dr @ Charleston ENT 18. 819708 Savage Rd / Castlewood Dr 19. 764482 Charlie Hall Blid V, Magwood Dr 19. 764482 Charlie Hall Blid V, Magwood Dr	Bench Sidewalk Sidewalk; Wooden Gazebo Sidewalk; Bench	Near Far	N N N Y Y-Doi Y N Y Y-Coi N Y N Y N Y Y-Coi Y N Y N Y Y-Coi N N N N N N N N N N N N N N N N N N N	N N N N N		N	Y N N N N N N N N N N N N N N N N N N N	Solar on bus stop sign post Solar on bus stop sign post Pole Mounted Street None Street Street Street Street	Y N N N Y N N N N N N N N N N N
11. 764395 Citadel Mall 12. 764452 Bon Secours-St Francis Hospital 13. 764502 Bees Ferry Rd Walmart 14. 764789 Magwood Dr / Henry Tecklenburg Dr 15. 2519779 Remount Rd / Rivers Ave 16. 819702 Glenn McConnell Pkwy / Waterstone Ln 17. 819707 Henry Tecklenburg Dr @ Charleston ENT 18. 819709 Savage Rd / Castlewood Dr 19. 764484 Charlie Hall Blvd / Magwood Dr 20. 764495 W. Wildcas Blwd / William E Murray Blvd	Bench Sidewalk Sidewalk; Wooden Gazebo Sidewalk; Bench Sidewalk Sidewalk Sidewalk	Near Far	N N N Y Y- Doi Y N Y N Y Y- Con N Y N Y N Y Y- Con Y N Y N Y N N Y N N Y N N N N N N N N	Nonated Y N N N N N N N N N N		N	Y N N N N N N N N N N N N N N N N N N N	Solar on bus stop sign post Solar on bus stop sign post Pole Mounted Street Street Street Street Street Street Street	Y N N Y N N
11. 764395 Citadel Mall 12. 764452 Bon Secours-St Francis Hospital 13. 764502 Bees Ferry Rd Walmart 14. 764789 Magwood Dr / Henry Tecklenburg Dr 15. 2519779 Remount Rd / Rivers Ave 16. 819702 Glenn McConnell Pkwy / Waterstone Ln 17. 819707 Henry Tecklenburg Dr @ Charleston ENT 18. 819709 Savage Rd / Castlewood Dr 19. 764484 Charlie Hall Blvd / Magwood Dr 20. 764495 W. Wildcas Blwd / William E Murray Blvd	Bench Sidewalk Sidewalk; Wooden Gazebo Sidewalk; Bench	Near Far	N N N Y Y-Doi Y N Y Y-Coi N Y N Y N Y Y-Coi Y N Y N Y Y-Coi N N N N N N N N N N N N N N N N N N N	N N N N N		N	Y N N N N N N N N N N N N N N N N N N N	Solar on bus stop sign post Solar on bus stop sign post Pole Mounted Street None Street Street Street Street	Y N N Y N N N
11. 764395 Citadel Mall 12. 764432 Bon Secours-St Francis Hospital 13. 764502 Bees Ferry, Rd Walmart 14. 764789 Magwood Dr / Henry Tecklenburg Dr 15. 2519779 Remount Rd / Rivers Ave 16. 819702 Glenn McConnell Pkwy / Waterstone Ln 17. 819707 Henry Tecklenburg Dr @ Charleston ENT 18. 819708 Savage Rd / Castlewood Dr 704495 W. Wildcat Blvd / William Et Murray Blvd 20. 764495 W. Wildcat Blvd / William Et Murray Blvd 21. 764788 Charlie Hall Blvd / Charleston Dorchester Mental Health Center	Bench Sidewalk Sidewalk; Wooden Gazebo Sidewalk; Bench Sidewalk Sidewalk Sidewalk Sidewalk Sidewalk	Near Far	N N N Y Y- Doi Y N Y N Y Y- Con N Y N Y N Y Y- Con Y N Y N Y N N Y N N Y N N N N N N N N	Nonated Y N N N N N N N N N N		N	Y N N N N N N N N N N N N N N N N N N N	Solar on bus stop sign post Solar on bus stop sign post Pole Mounted Street None Street Street Street Street Street Street Street Street	Y N N N Y N N N N N N N N N N N N N N N
11. 764395 Citadel Mall 12. 764452 Bon Secours-St Francis Hospital 13. 764502 Bees Ferry Rd Walmart 14. 764789 Magwood Dr / Henry Tecklenburg Dr 15. 2519779 Remount Rd / Rivers Ave 16. 819702 Glenn McConnell Pkwy / Waterstone Ln 17. 819707 Henry Tecklenburg Dr @ Charleston ENT 18. 819708 Savage Rd / Castlewood Dr 70. 764484 Charlie Hall Blvd / Magwood Dr 20. 764492 Charlie Hall Blvd / Milliam E Murray Blvd 21. 764792 Charlie Hall Blvd / Medical Park 22. 764792 Charlie Hall Blvd / Medical Park 23. 764792 Charlie Hall Blvd / Medical Park	Bench Sidewalk Sidewalk; Wooden Gazebo Sidewalk; Bench Sidewalk Sidewalk Sidewalk Sidewalk Sidewalk Sidewalk	Near Far	N N N N Y Y - Doi Y N N Y N Y N Y N Y N Y N Y N Y N Y N Y N Y N Y N Y N Y N N	N N N N N N N N N		N	Y N N N N N N N N N N N N N N N N N N N	Solar on bus stop sign post Solar on bus stop sign post Pole Mounted Street	Y N N N Y N N N N N N N N N N N N N N N
11 76439S Citadel Mall 12 764425 Bon Secours St Francis Hospital 13 764502 Bees Ferry Rd Walmart 14 764789 Magwood Dr / Henry Tecklenburg Dr 15 2519779 Remount Rd / Rivers Ave 16 819702 Glemn McConnell Pkwy / Waterstone Ln 17 819707 Henry Tecklenburg Dr @ Charleston ENT 18 819708 Savage Rd / Castlewood Dr 7 764485 Charlie Hall Blwd / Magwood Dr 20 764495 W. Wildcat Blwd / William E Murray Blwd 21 764792 Charlie Hall Blwd / Charleston Dorchester Mental Health Center 22 764792 Charlie Hall Blwd / Medical Park 23 819706 Magwood Dr / Ashley Crossing Plaza	Bench Sidewalk Sidewalk; Wooden Gazebo Sidewalk; Bench Sidewalk Sidewalk Sidewalk Sidewalk Sidewalk	Near Far	N N N N Y Y-Doi Y N N Y N Y Y- X N Y Y- X N Y N N Y N N Y N N Y N N Y N N N N N	Nonated Y N N N N N N N N N N N N N N N		N	Y N N N N N N N N N N N N N N N N N N N	Solar on bus stop sign post Solar on bus stop sign post Pole Mounted Street None Street	Y N N N Y N N N N N N N N N N N N N N N
11 76439S Citadel Mall 12 764425 Bon Secours-St Francis Hospital 13 764502 Bees Ferry Rd Walmart 14 764789 Magwood Dr / Henry Tecklenburg Dr 15 2519779 Remount Rd / Rivers Ave 16 819702 Glenn McConnell Pkwy / Waterstone Ln 18 191707 Henry Tecklenburg Dr @ Charleston ENT 18 1819709 Savage Rd / Castlewood Dr 19 76448 Charlie Hall Blwd / Magwood Dr 20 764495 W. Wildcat Blwd / William E Murray Blwd 21 764788 Charlie Hall Blwd / Charleston Dorchester Mental Health Center 27 764792 Charlie Hall Blwd / Medical Park 28 1819706 Magwood Dr / Ashley Crossing Plaza 23 819706 Magwood Dr / Ashley Crossing Plaza 23 819706 Magwood Dr / Ashley Crossing Plaza 24 2332L12 Staut Engals Blwd / Bowman Rd	Bench Sidewalk Sidewalk; Wooden Gazebo Sidewalk; Bench Sidewalk Sidewalk Sidewalk Sidewalk Sidewalk Sidewalk	Near Far	N N N N Y Y - Doi Y N N Y N Y N Y N Y N Y N Y N Y N Y N Y N Y N Y N Y N Y N N	N N N N N N N N N		N	Y N N N N N N N N N N N N N N N N N N N	Solar on bus stop sign post Solar on bus stop sign post Pole Mounted Street	Y N N N Y N N N N N N N N N N N N N N N
11 764395 Citadel Mall 12 764432 Bon Secours-St Francis Hospital 13 764502 Bees Ferry Rd Walmart 14 764738 Magwood Dr / Henry Tecklenburg Dr 15 2519779 Remount Rd / Rivers Ave 16 819702 Glenn McConnell Prkwy / Waterstone Ln 17 819707 Henry Tecklenburg Dr @ Charleston ENT 18 819708 Savage Rd / Castlewood Dr 9 764485 Knaffle Hall Blwd / Magwood Dr 20 764495 W. Wildcat Blwd / William E Murray Blwd 21 764792 Charlie Hall Blwd / Charleston Dorchester Mental Health Center 22 764792 Charlie Hall Blwd / Medical Park 3 819706 Magwood Dr / Ashley Crossing Plaza 3 232212 Stuart Engals Blwd / Bowman Rd 5 819854 Castlewood Blwd / Sir Scott Pl	Bench Sidewalk Sidewalk; Wooden Gazebo Sidewalk; Bench Sidewalk Sidewalk Sidewalk Sidewalk Sidewalk Sidewalk	Near Far	N N N N Y Y - Doi Y N N Y N Y N Y N Y N Y N Y N Y N Y N Y N Y N Y N Y N Y N N	N N N N N N N N N		N	Y N N N N N N N N N N N N N N N N N N N	Solar on bus stop sign post Solar on bus stop sign post Pole Mounted Street	Y N N N Y N N N N N N N N N N N N N N N
11 76439S Citadel Mall 12 764435 Bon Secours-St Francis Hospital 13 764502 Bees Ferry Rd Walmart 14 764789 Magwood Dr / Henry Tecklenburg Dr 15 2519779 Remount Rd / Rivers Ave 16 819702 Glenn McConnell Pkwy / Waterstone Ln 18 1819709 Savage Rd / Castlewood Dr 19 764485 Charlle Hall Blvd / Magwood Dr 20 764495 W. Wildcat Blvd / William E Murray Blvd 21 764798 Charlie Hall Blvd / Charleston Dorchester Mental Health Center 27 764792 Charlie Hall Blvd / Medical Park 23 819706 Magwood Dr / Ashley Crossing Plaza 24 2332212 Struart Engals Blwd / Bowman Rd 25 819856 Castlewood Blwd / Sir Scott Pl 26 819856 Savage Rd / Castlewood Blwd	Bench Sidewalk Sidewalk; Wooden Gazebo Sidewalk; Bench Sidewalk Sidewalk Sidewalk Sidewalk Sidewalk Sidewalk	Near Far	N N N N N N N N N N N N N N N N N N N	N N N N N N N N N		N	Y N N N N N N N N N N N N N N N N N N N	Solar on bus stop sign post Solar on bus stop sign post Pole Mounted Street	Y N N N Y N N N N N N N N N N N N N N N
11 76439S Citadel Mall 12 764435 Bon Secours-St Francis Hospital 13 764502 Bees Ferry Rd Walmart 14 764789 Magwood Dr / Henry Tecklenburg Dr 15 2519779 Remount Rd / Rivers Ave 16 819702 Glenn McConnell Pkwy / Waterstone Ln 18 1819709 Savage Rd / Castlewood Dr 19 764485 Charlle Hall Blvd / Magwood Dr 20 764495 W. Wildcat Blvd / William E Murray Blvd 21 764798 Charlie Hall Blvd / Charleston Dorchester Mental Health Center 27 764792 Charlie Hall Blvd / Medical Park 23 819706 Magwood Dr / Ashley Crossing Plaza 24 2332212 Struart Engals Blwd / Bowman Rd 25 819856 Castlewood Blwd / Sir Scott Pl 26 819856 Savage Rd / Castlewood Blwd	Bench Sidewalk Sidewalk; Wooden Gazebo Sidewalk; Bench Sidewalk Sidewalk Sidewalk Sidewalk Sidewalk Sidewalk	Near Far	N N N N Y Y - Doi Y N N Y N Y N Y N Y N Y N Y N Y N Y N Y N Y N Y N Y N Y N N	N N N N N N N N N		N	Y N N N N N N N N N N N N N N N N N N N	Solar on bus stop sign post Solar on bus stop sign post Pole Mounted Street	Y N N N Y N N N N N N N N N N N N N N N
11 76439S Citadel Mall 12 764452 Bon Secours-St Francis Hospital 3764502 Bees Ferry Rd Walmart 48788 Magwood Dr / Henry Tecklenburg Dr 52519779 Remount Rd / Rivers Ave 6819702 Glenn McConnell Pkwy / Waterstone Ln 1919704 Henry Tecklenburg Dr @ Charleston ENT 18 1819709 Savage Rd / Castlewood Dr 19 764484 Charlie Hall Blvd / Magwood Dr 764492 W. Wildcas Blwd / William E Murray Blvd 11 764788 Charlie Hall Blvd / Charleston Dorchester Mental Health Center 2764792 Charlie Hall Blvd / Medical Park 23 819706 Magwood Dr / Ashley Crossing Plaza 24 2332121 Stuart Engals Blwd / Bowman Rd 25 819856 Savage Rd / Castlewood Blvd / Sir Scott Pl 6 819856 Savage Rd / Castlewood Blvd / Tostlewood Blvd / Tost	Bench Sidewalk Sidewalk; Wooden Gazebo Sidewalk; Bench Sidewalk Sidewalk Sidewalk Sidewalk Sidewalk Sidewalk	Near Far	N N N N N N N N N N N N N N N N N N N	N N N N N N N N N		N	Y N N N N N N N N N N N N N N N N N N N	Solar on bus stop sign post Solar on bus stop sign post Pole Mounted Street	Y N N N Y N N N N N N N N N N N N N N N
11. 764395 Citadel Mall 12. 764432 Bon Secours-St Francis Hospital 13. 764502 Bees Ferry Rd Walmart 14. 764783 Magwood Dr / Henry Tecklenburg Dr 15. 2519778 Remount Rd / Rivers Ave 16. 819702 Glenn McConnell Pkwy / Waterstone Ln 17. 819707 Henry Tecklenburg Dr @ Charleston ENT 18. 819708 Savage Rd / Castlewood Dr 19. 764483 Charlie Hall Blid / Magwood Dr 20. 764495 W. Wildcat Blid V. William E Murray Blid 21. 764788 Charlie Hall Blid V. (Charleston Dorbester Mental Health Center 22. 764792 Charlie Hall Blid V. (Charleston Dorbester Mental Health Center 23. 819706 Magwood Dr / Ashley Crossing Plaza 24. 319206 Magwood Dr / Ashley Crossing Plaza 24. 319506 Ausgewood Blid / Sowman Rd 319565 Castlewood Blid / Sir Scottl Pl 25. 819565 Savage Rd / Castlewood Blid 27. 796291 Skylark Dr / Savannah Hwy - (Westside) 28. 764483 Glenn McConnell Pkwy / Bairds Cove	Bench Sidewalk Sidewalk; Wooden Gazebo Sidewalk; Bench Sidewalk Sidewalk Sidewalk Sidewalk Sidewalk Sidewalk	Near Far	N	N N N N N N N N N		N	Y N N N N N N N N N N N N N N N N N N N	Solar on bus stop sign post Solar on bus stop sign post Pole Mounted Street	Y N N Y N N N N N N N N N N N N N N N N
11 76439S Citadel Mall 12 764425 Bon Secours St Francis Hospital 13 764502 Bees Ferry Rd Walmart 14 764789 Magwood Dr / Henry Tecklenburg Dr 15 2519779 Remount Rd / Rivers Ave 16 819702 Glenn McConnell Pkwy / Waterstone Ln 18 181970 Henry Tecklenburg Dr @ Charleston ENT 18 1819709 Savage Rd / Castlewood Dr 19 764484 Charlie Hall Blvd / Magwood Dr 20 764493 W. Wildcat Bvd / William E Murray Blvd 21 764792 Knarlie Hall Blvd / Medical Park 22 764792 Charlie Hall Blvd / Medical Park 23 819706 Magwood Dr / Ashley Crossing Plaza 23 232212 Stuzt Engals Blvd / Bowman Rd 25 819854 Castlewood Blvd / Sir Scott Pl 26 819855 Savage Rd / Castlewood Blvd 27 796291 Skylark Dr / Savannah Hwy - (Westside) 28 764483 Glenn McConnell Pkwy / Mary Ader Ave	Bench Sidewalk Sidewalk; Wooden Gazebo Sidewalk; Bench Sidewalk Sidewalk Sidewalk Sidewalk Sidewalk Sidewalk	Near Far	N	Nomated Y N N N N N N N N N N N N N N N N N N N		N	Y N N N N N N N N N N N N N N N N N N N	Solar on bus stop sign post Solar on bus stop sign post Pole Mounted Street	Y N N Y N N N N N N N N N N N N N N N N
11. 76439S Citadel Mall 12. 764432 Bon Secours-St Francis Hospital 13. 764502 Bees Ferry Rd Walmart 14. 764789 Magwood Dr / Henry Tecklenburg Dr 15. 2519779 Remount Rd / Rivers Ave 16. 819702 Glenn McConnell Pkwy / Waterstone Ln 18. 91970 Henry Tecklenburg Dr @ Charleston ENT 18. 819708 Savage Rd / Castlewood Dr 19. 764485 Charlie Hall Blivd / Magwood Dr 20. 764495 W. Wildcat Blivd / William & Murray Blod 21. 764798 Charlie Hall Blivd / Charleston Dorchester Mental Health Center 22. 764792 Charlie Hall Blivd / Charleston Dorchester Mental Health Center 23. 819706 Magwood Dr / Sabley Crossing Plaza 24. 232212 Stuart Engals Blvd / Bowman Rd 25. 819854 Castlewood Blvd / Sir Scott Pl 26. 819555 Savage Rd / Castlewood Blvd 27. 796291 Skylark Dr / Savannah Hwy - (Westside) 28. 764485 Glenn McConnell Pkwy / Bairds Cove 29. 764496 Glenn McConnell Pkwy / Bairds Cove 29. 800704 Henry Tecklenburg Dr @ Charleston ENT	Bench Sidewalk Sidewalk; Wooden Gazebo Sidewalk; Bench Sidewalk Sidewalk Sidewalk Sidewalk Sidewalk Sidewalk Sidewalk Sidewalk Sidewalk	Near Far	N	Nonated Y N N N N N N N N N N N N N N N N N N N		N	Y N N N N N N N N N N N N N N N N N N N	Solar on bus stop sign post Solar on bus stop sign post Pole Mounted Street None Street	Y N N N N N N N N N N N N N N N N N N N
11. 764395 Citadel Mall 12. 764425 Bon Secours St Francis Hospital 13. 764502 Bees Ferry Rd Walmart 14. 764785 Magwood Dr / Henry Tecklenburg Dr 15. 2519779 Remount Rd / Rivers Ave 16. 819702 Glenn McConnell Pkwy / Waterstone Ln 18. 819709 Savage Rd / Castlewood Dr 19. 764484 Charlie Hall Blvd / Magwood Dr 20. 76495 W. Wildcat Blvd / William E Murray Blvd 21. 764792 Charlie Hall Blvd / Medical Park 22. 764792 Charlie Hall Blvd / Medical Park 23. 819706 Magwood Dr / Ashley Crossing Plaza 23. 819706 Magwood Dr / Ashley Crossing Plaza 23. 819976 Savage Rd / Castlewood Blvd / Sir Scott Pl 25. 819854 Castlewood Blvd / Sir Scott Pl 26. 819855 Savage Rd / Castlewood Blvd 27. 796291 Skylark Dr / Savannah Hwy - (Westside) 764483 Glenn McConnell Pkwy / Mary Ader Ave 30. 800704 Henry Tecklenburg Dr @ Charleston ENT 31. 819658 Hwy 17 / Sabley Drow Center Rd	Bench Sidewalk Sidewalk; Wooden Gazebo Sidewalk; Bench Sidewalk Sidewalk Sidewalk Sidewalk Sidewalk Sidewalk	Near Far	N	Nonated Y N N N N N N N N N N N N N N N N N N N	N	N N	Y N N N N N N N N N N N N N N N N N N N	Solar on bus stop sign post Solar on bus stop sign post Pole Mounted Street Street Street Street Street Street Street Street Street Street Street Street Street Street Street Street Street Street Street Street Street Street Street Street Street Street Street Street Street Street Street Street Street Street Street Street Street Street Street Street Street Street Street Street Street Street Street Street	Y N N Y N N N N N N N N N N N N N N N N
11. 764395 Citadel Mall 12. 764425 Bon Secours St Francis Hospital 13. 764502 Bees Ferry Rd Walmart 14. 764789 Magwood Dr / Henry Tecklenburg Dr 15. 2519779 Remount Rd / Rivers Ave 16. 819702 Glenn McConnell Pkwy / Waterstone Ln 18. 819709 Savage Rd / Castlewood Dr 19. 764484 Charlie Hall Blvd / Magwood Dr 20. 764495 W. Wildcat Blvd / William E Murray Blvd 21. 764788 Charlie Hall Blvd / Medical Park 22. 764792 Charlie Hall Blvd / Medical Park 23. 819706 Magwood Dr / Ashley Crossing Plaza 23. 819706 Magwood Dr / Ashley Crossing Plaza 23. 819956 Savage Rd / Castlewood Blvd / Sir Scott Pl 25. 819856 Savage Rd / Castlewood Blvd / Sir Scott Pl 26. 819856 Savage Rd / Castlewood Blvd 27. 796291 Skylark Dr / Savannah Hwy - (Westside) 764483 Glenn McConnell Pkwy / Mary Ader Ave 30 800704 Henry Tecklenburg Dr @ Charleston ENT 31. 819698 Hwy 17 / Ashley Drow Center Rd	Bench Sidewalk Sidewalk; Wooden Gazebo Sidewalk; Bench Sidewalk Sidewalk Sidewalk Sidewalk Sidewalk Sidewalk Sidewalk Sidewalk Sidewalk	Near Far	N	Nonated Y N N N N N N N N N N N N N N N N N N N		N	Y N N N N N N N N N N N N N N N N N N N	Solar on bus stop sign post Solar on bus stop sign post Pole Mounted Street None Street	Y N N N N N N N N N N N N N N N N N N N
11. 764395 Citadel Mall 12. 764435 Bon Secours-St Francis Hospital 13. 764502 Bees Ferry, Rd Walmart 14. 764789 Magwood Dr / Henry Tecklenburg Dr 15. 2519779 Remount Rd / Rivers Ave 16. 819702 Glenn McConnell Pkwy / Waterstone Ln 18. 919702 Henry Tecklenburg Dr @ Charleston ENT 18. 819709 Savage Rd / Castlewood Dr 19. 764485 Charlie Hall Blwd / Magwood Dr 20. 764495 W. Wildcat Blwd / William E Murray Blwd 21. 764785 Charlie Hall Blwd / Charleston Devotester Mental Health Center 22. 764792 Charlie Hall Blwd / Charleston Dorester Mental Health Center 23. 819706 Magwood Dr / Sahley Crossing Plaza 24. 232212 Stuart Engals Blwd / Bowman Rd 25. 819856 Castlewood Blwd 27. 976291 Schlewood Blwd 27. 796291 Skylark Dr / Savannah Hwy - (Westside) 28. 764485 Glenn McConnell Pkwy / Bairds Cove 29. 764496 Sletnwy Chyr / Savage Rd 20. 819485 Castlewood Br/ Savage Rd 20. 819485	Bench Sidewalk Sidewalk; Wooden Gazebo Sidewalk; Bench Sidewalk Sidewalk Sidewalk Sidewalk Sidewalk Sidewalk Sidewalk Sidewalk Sidewalk	Near Far Far	N	Nonated Y N N N N N N N N N N N N N N N N N N N	N	N N	Y N N N N N N N N N N N N N N N N N N N	Solar on bus stop sign post Solar on bus stop sign post Pole Mounted Street None Street	Y N N N N N N N N N N N N N N N N N N N
11. 76439S Citadel Mall 12. 764432 Bon Secours St Francis Hospital 13. 764502 Bees Ferry Rd Walmart 14. 764789 Magwood Dr / Henry Tecklenburg Dr 15. 2519779 Remount Rd / Rivers Ave 16. 819702 Glenn McConnell Pkwy / Waterstone Ln 18. 819709 Savage Rd / Castlewood Dr 19. 764483 Charlie Hall Blvd / Magwood Dr 20. 764495 W. Wildcat Blvd / William E Murray Blvd 21. 764788 Charlie Hall Blvd / Medical Park 22. 764786 Charlie Hall Blvd / Medical Park 23. 819706 Magwood Dr / Ashley Crossing Plaza 23. 819706 Magwood Dr / Ashley Crossing Plaza 23. 819706 Savage Rd / Castlewood Blvd / Sir Scott Pl 25. 819856 Castlewood Blvd / Sir Scott Pl 26. 819856 Savage Rd / Castlewood Blvd 27. 795291 Skylark Dr / Savannah Hwy - (Westside) 28. 764483 Glenn McConnell Pkwy / Bairds Cove 29. 764496 Glenn McConnell Pkwy / Mary Ader Ave 30. 800704 Henry Tecklenburg Dr @ Charleston ENT 31. 819698 Hwy 17 / Ashley prown Center Rd 32. 819445 Castlewood Dr / Savage Rd 32. 819445 Castlewood Dr / Savage Rd 33. 764135 Folly Rd / Grimblal Rd Et t.	Bench Sidewalk Sidewalk; Wooden Gazebo Sidewalk; Bench Sidewalk	Near Far Far Near	N	Nomated Y N N N N N N N N N N N N N N N N N N N	N N N	N N N	Y N N N N N N N N N N N N N N N N N N N	Solar on bus stop sign post Solar on bus stop sign post Pole Mounted Street Street Street Street Street Street Street Street Street Street Street Street Street Street Street Street Street Street Street Street Street Street Street Street Street Street Street Street Street Street Street Street Street Street Street Street Street Street Street Street Street Street Street Street Street Street Street Street Street Street Street Street Street Street Street Street Street Street Street Street Street Street Street Street Street Street Street Street Street Street	Y N N Y N N N N N N N N N N N N N N N N
11 76439S Citadel Mall 12 764432 Bon Secours-St Francis Hospital 13 764502 Bees Ferry, Rd Walmart 14 764789 Magwood Dr / Henry Tecklenburg Dr 15 2519779 Remount Rd / Rivers Ave 16 819702 Glenn McConnell Pkwy / Waterstone Ln 18 19707 Henry Tecklenburg Dr @ Charleston ENT 18 819708 Savage Rd / Castlewood Dr 70 764495 Wardine Hall Blad / Magwood Dr 70 764495 W. Wildcat Blvd / William E Murray Blvd 72 764792 Charlie Hall Blad / Charleston Dorchester Mental Health Center 72 764792 Charlie Hall Blad / Charleston Dorchester Mental Health Center 72 786792 Stuart Engals Blvd / Bowman Rd 72 78929 Stylart Dr / Savannah Hwy - (Westide) 76488 Glenn McConnell Pkwy / Bairds Cove 764496 Glenn McConnell Pkwy / Savands Rd 819698 Hwy 17 / Ashley Town Center Rd 819698 Hwy 17 / Ashley Town Center Rd 819698 Hwy 17 / Ashley Town Center	Bench Sidewalk Sidewalk; Wooden Gazebo Sidewalk; Bench Sidewalk	Near Far Far Near Far	N	Nonated Y N N N N N N N N N N N N N N N N N N N	N N N N	N N N	Y N N N N N N N N N N N N N N N N N N N	Solar on bus stop sign post Solar on bus stop sign post Pole Mounted Street None Street Stree	Y N N N N N N N N N N N N N N N N N N N
11. 764395 Citadel Mall 12. 764439 Bon Secours-St Francis Hospital 13. 764502 Bees Ferry Rd Walmart 14. 764789 Magwood Dr / Henry Tecklenburg Dr 15. 2519778 Remount Rd / Rivers Ave 16. 819702 Glenn McConnell Pkwy / Waterstone Ln 18. 819702 Glenn McConnell Pkwy / Waterstone EnT 18. 819703 Savage Rd / Castlewood Dr 19. 764485 Charlie Hall Blwd / Magwood Dr 20. 764495 W. Wildcat Blwd / William E Murray Blwd 21. 764495 Charlie Hall Blwd / Magwood Dr 22. 764792 Charlie Hall Blwd / Charleston Derbester Mental Health Center 22. 764792 Charlie Hall Blwd / Charleston Derbester Mental Health Center 23. 819706 Magwood Dr / Ashley Crossing Plaza 23. 819706 Magwood Dr / Ashley Crossing Plaza 23. 819706 Magwood Dr / Shiley Crossing Plaza 23. 819854 Castlewood Blwd / Sir Scott Pl 25. 819855 Savage Rd / Castlewood Blwd 27. 796291 Skylark Dr / Savannah Hwy - (Westside) 28. 764495 Glenn McConnell Pkwy / Bairds Cove 29. 764496 Glenn McConnell Pkwy / Bairds Cove 29. 764496 Glenn McConnell Pkwy / Bairds Cove 29. 764496 Glenn McConnell Pkwy / Bairds Cove 20. 819855 Savage Rd / Castlewood Blwd 30. 800704 Henry Tecklenburg Dr @ Charleston ENT 31. 819698 Hwy 17 / Ashley Town Center Rd 31. 819698 Hwy 17 / Ashley Town Center Rd 32. 81945 Castlewood Dr / Savage Rd 33. 764135 Folly Rd / Westway Dr 33. 764135 Folly Rd / Westway Dr 35. 764127 Folly Rd / Pallima Rev NB	Bench Sidewalk Sidewalk; Wooden Gazebo Sidewalk; Bench Sidewalk	Near Far Far Near Far Far	N	Nomated Y N N N N N N N N N N N N N N N N N N N	N N N N	N N N N N N	Y N N N N N N N N N N N N N N N N N N N	Solar on bus stop sign post Solar on bus stop sign post Pole Mounted Street Str	Y N N Y N N N N N N N N N N N N N N N N
11.1 76439S Citadel Mall 12.2 764432 Bon Secours St Francis Hospital 13.2 764502 Bees Ferry Rd Walmart 14.2 764380 Magwood Dr / Henry Tecklenburg Dr 15.5 2519779 Remount Rd / Rivers Ave 16.6 81970.2 Glenn McConnell Pkwy / Waterstone Ln 17.2 81970.7 Henry Tecklenburg Dr @ Chanleston ENT 18.8 819708 Savage Rd / Castlewood Dr 20.7 764485 Chanle Hall Blwd / Magwood Dr 20.7 764495 W. Wildcat Blwd / William E Murray Blwd 21.7 764792 Charlie Hall Blwd / Charleston Dorchester Mental Health Center 22.7 764792 Charlie Hall Blwd / Charleston Dorchester Mental Health Center 23.8 819706 Magwood Dr / Ashley Crossing Blaza 24.2 23221.2 Stuart Englas Blwd / Bowman Rd 25.8 19855 Savage Rd / Castlewood Blwd 26.8 19855 Savage Rd / Castlewood Blwd 27.9 764219 Skylar br / Savannah Hwy - Westside) 28.7 764423 Glenn McConnell Pkwy / Bairds Cove 29.7 764495 Glenn McConnell Pkwy / Mary Ader Ave 30 800704 Henry Tecklenburg Dr @ Charleston ENT 31.1 199698 Hwy	Bench Sidewalk Sidewalk; Wooden Gazebo Sidewalk; Bench Sidewalk	Far Far Near Far Near Far	N	Nonated Y N N N N N N N N N N N N N N N N N N N	N N N N N N N	N N N N N N N	Y N N N N N N N N N N N N N N N N N N N	Solar on bus stop sign post Solar on bus stop sign post Pole Mounted Street None Street Stree	Y N N N N N N N N N N N N N N N N N N N
11.1 76439S Citadel Mall 12.2 764432 Bon Secours St Francis Hospital 13.2 764502 Bees Ferry Rd Walmart 14.2 764380 Magwood Dr / Henry Tecklenburg Dr 15.5 2519779 Remount Rd / Rivers Ave 16.6 81970.2 Glenn McConnell Pkwy / Waterstone Ln 17.2 81970.7 Henry Tecklenburg Dr @ Chanleston ENT 18.8 819708 Savage Rd / Castlewood Dr 20.7 764485 Chanle Hall Blwd / Magwood Dr 20.7 764495 W. Wildcat Blwd / William E Murray Blwd 21.7 764792 Charlie Hall Blwd / Charleston Dorchester Mental Health Center 22.7 764792 Charlie Hall Blwd / Charleston Dorchester Mental Health Center 23.8 819706 Magwood Dr / Ashley Crossing Blaza 24.2 23221.2 Stuart Englas Blwd / Bowman Rd 25.8 19855 Savage Rd / Castlewood Blwd 26.8 19855 Savage Rd / Castlewood Blwd 27.9 764219 Skylar br / Savannah Hwy - Westside) 28.7 764423 Glenn McConnell Pkwy / Bairds Cove 29.7 764495 Glenn McConnell Pkwy / Mary Ader Ave 30 800704 Henry Tecklenburg Dr @ Charleston ENT 31.1 199698 Hwy	Bench Sidewalk Sidewalk; Wooden Gazebo Sidewalk; Bench Sidewalk	Far Far Near Far Near Far	N	Nomated Y N N N N N N N N N N N N N N N N N N N	N N N N	N N N N N N	Y N N N N N N N N N N N N N N N N N N N	Solar on bus stop sign post Solar on bus stop sign post Pole Mounted Street None Street Stree	Y N N Y N N N N N N N N N N N N N N N N
511 76439S Citadel Mall 12 764452 Bons Secours-St Francis Hospital 132 764502 Bees Ferry Rd Walmart 764783 Magwood Dr / Henry Tecklenburg Dr 1515 2519779 Remount Rd / Rivers Ave 16 819702 Glenn McConnell Pkwy / Waterstone Ln 18 819709 Savage Rd / Castlewood Dr 15 76488 Charlie Hall Blwd / Magwood Dr 20 764495 W. Willdcat Blwd / William E Murray Blwd 21 764792 Charlie Hall Blwd / Charleston Dorbester Mental Health Center 22 764792 Charlie Hall Blwd / Charleston Dorbester Mental Health Center 23 819706 Magwood Dr / Ashley Crossing Plaza 23 819706 Magwood Dr / Ashley Crossing Plaza 23 819854 Castlewood Blwd / Sir Scott Pl 819855 Savage Rd / Castlewood Blwd 257 27 796291 Skylark Dr / Savannah Hwy - (Westside) 28 764495 Glenn McConnell Pkwy / Bairds Cove 29 764496 Glenn McConnell Pkwy / Bairds Cove 29 764496 Glenn McConnell Dkwy / Bairds Cove 29 764496 Glenn McConnell Dkwy / Bairds Cove 20 800704 Henry Tecklenburg Dr @ Charleston ENT 31 819698 Hwy 17 / Ashley Town Center Rd <td>Bench Sidewalk Sidewalk Sidewalk; Wooden Gazebo Sidewalk; Bench Sidewalk Sidewalk Sidewalk Sidewalk Sidewalk Sidewalk Sidewalk Sidewalk Bike Lane</td> <td>Far Far Near Far Near Far Near Mar Mar Mar Mar Mar Mar Mar Mar Mid</td> <td> N</td> <td>Nomercial N N N N N N N N N N N N N N N N N N N</td> <td>N N N N N N</td> <td>N N N N N N N N N N N N N N N N N N N</td> <td>Y N N N N N N N N N N N N N N N N N N N</td> <td>Solar on bus stop sign post Solar on bus stop sign post Pole Mounted Street Str</td> <td>Y N N N N N N N N N N N N N N N N N N N</td>	Bench Sidewalk Sidewalk Sidewalk; Wooden Gazebo Sidewalk; Bench Sidewalk Sidewalk Sidewalk Sidewalk Sidewalk Sidewalk Sidewalk Sidewalk Bike Lane	Far Far Near Far Near Far Near Mar Mar Mar Mar Mar Mar Mar Mar Mid	N	Nomercial N N N N N N N N N N N N N N N N N N N	N N N N N N	N N N N N N N N N N N N N N N N N N N	Y N N N N N N N N N N N N N N N N N N N	Solar on bus stop sign post Solar on bus stop sign post Pole Mounted Street Str	Y N N N N N N N N N N N N N N N N N N N
512 764452 Bon Secoury-St Francis Hospital 13 764502 Bees Ferry Rd Walmart 514 764789 Magwood Dr / Henry Tecklenburg Dr 515 2519778 Remount Rd / Rivers Ave 616 819702 Gleinn McConnell Pkwy / Waterstone Ln 517 819709 Henry Tecklenburg Dr @ Charleston ENT 518 819709 Savage Rd / Castlewood Dr 519 764484 Charlie Hall Blwd / Magwood Dr 502 764495 W. Wildicas Blwd / William E Murray Blwd 51 764786 Charlie Hall Blwd / Charleston Dorchester Mental Health Center 52 76492 Charlie Hall Blwd / Medical Park 52 786729 Stauter Englas Blwd / Bowman Rd 52 819956 Castlewood Blwd / Sir Scott Pl 52 819955 Savage Rd / Castlewood Blwd 52 76492 Cleinn McConnell Pkwy / Bairds Cove 52 764493 Gleinn McConnell Pkwy / Bairds Cove 52 764495 Gleinn McConnell Pkwy / Bairds Cove 54 764495 Gleinn McConnell Pkwy / Bairds Cove 50 764495 Gleinn McConnell Pkwy / Bairds Cove 50 764495 Gleinn McConnell Pkwy / Bairds Cove 54 764163 Folly Rd / Westway Dr	Bench Sidewalk Sidewalk; Wooden Gazebo Sidewalk; Bench Sidewalk	Far Far Near Far Near Far Near Far Mid Mid	N	Nonated Y N N N N N N N N N N N N N N N N N N N	N N N N N N N N N N N N N N N N N N N	N N N N N N N N N N N N N N N N N N N	Y N N N N N N N N N N N N N N N N N N N	Solar on bus stop sign post Solar on bus stop sign post Pole Mounted Street None Street Stree	Y N N N N N N N N N N N N N N N N N N N
511 76439S Citadel Mall 12 764425 Bons Secours-St Francis Hospital 132 764502 Bens Feorry Rd Walmart 14 764789 Magwood Dr / Henry Tecklenburg Dr 2519779 Remount Rd / Rivers Ave 1516 819702 Glenn McConnell Pkwy / Waterstone Ln 1518 819709 Henry Tecklenburg Dr @ Charleston ENT 1518 1819709 Savage Rd / Castlewood Dr 150 764495 W. Wildcat Blvd / Magwood Dr 250 764495 W. Wildcat Blvd / William E Murray Blvd 251 764782 Charlie Hall Blvd / Charleston Dorbester Mental Health Center 264 723221 Stuart Engals Blvd / Bowman Rd 251 819506 Magwood Dr / Ashley Crossing Blza 252 764792 Charlie Hall Blvd / Khelic Crossing Blza 254 2332212 Stuart Engals Blvd / Bowman Rd 255 819565 Savage Rd / Castlewood Blvd / Sir Scott Pl 256 819565 Savage Rd / Castlewood Blvd / Sir Scott Pl 270 796291 Skylark Dr / Savannah Hwy - (Westside) 271 796292 Skylark Dr / Savage Rd 282 764495 Glenn McConnell Pkwy / Burris Cove 283 819640 Scattlewood Dr / Savage Rd	Bench Sidewalk Sidewalk; Wooden Gazebo Sidewalk; Bench Sidewalk	Far Far Far Near Far Near Far Mid Mid Far	N	Nonated Y Nonated Y N N N N N N N N N N N N N N N N N N N	N N N N N N N N N N N N N N N N N N N	N N N N N N N N N N N N N N N N N N N	Y N N N N N N N N N N N N N N N N N N N	Solar on bus stop sign post Solar on bus stop sign post Pole Mounted Street Solar on bus stop sign post	Y N N N N N N N N N N N N N N N N N N N
511 76439S Citadel Mall 12 764452 Bons Secours-St Francis Hospital 512 76452 Bons Secours-St Francis Hospital 513 764502 Bees Ferry Rd Walmart 514 764789 Magwood Dr / Henry Tecklenburg Dr 515 2519779 Remount Rd / Rivers Ave 516 819702 Glenn McConnell Pkwy / Waterstone Ln 518 819709 Savage Rd / Castlewood Dr 518 764495 Charlie Hall Blbd / Magwood Dr 520 764495 W. Wildcat Blwd / William E Murray Blwd 521 764788 Charlie Hall Blwd / Charleston Dorchester Mental Health Center 522 764792 Charlie Hall Blwd / Medical Park 523 819706 Magwood Dr / Ashley Crossing Plaza 523 819706 Magwood Dr / Ashley Crossing Plaza 523 819845 Castlewood Blwd / Sir Scott Pl 524 819855 Castlewood Blwd / Sir Scott Pl 527 796291 Skylark Dr / Savannah Hwy - (Westside) 528 764435 Glenn McConnell Pkwy / Bairds Cove 529 764496 Glenn McConnell Pkwy / Bairds Cove 529 764496 Glenn McConnell Pkwy / Mary Ader Ave 530 800704 Henry Tecklenburg Dr @ Charleston ENT </td <td>Bench Sidewalk Sidewalk; Wooden Gazebo Sidewalk; Bench Sidewalk Bike Lane</td> <td>Far Far Far Near Far Near Far Mid Mid Far Far</td> <td> N</td> <td>Nomated Y N N N N N N N N N N N N N N N N N N N</td> <td>N N N N N N N N N N N N N N N N N N N</td> <td>N N N N N N N N N N N N N N N N N N N</td> <td>Y N N N N N N N N N N N N N N N N N N N</td> <td>Solar on bus stop sign post Solar on bus stop sign post Pole Mounted Street St</td> <td>Y N N Y N N N N N N N N N N N N N N N N</td>	Bench Sidewalk Sidewalk; Wooden Gazebo Sidewalk; Bench Sidewalk Bike Lane	Far Far Far Near Far Near Far Mid Mid Far Far	N	Nomated Y N N N N N N N N N N N N N N N N N N N	N N N N N N N N N N N N N N N N N N N	N N N N N N N N N N N N N N N N N N N	Y N N N N N N N N N N N N N N N N N N N	Solar on bus stop sign post Solar on bus stop sign post Pole Mounted Street St	Y N N Y N N N N N N N N N N N N N N N N
511 76439S Citadel Mall 12 764425 Bons Secours-St Francis Hospital 132 764502 Bens Feorry Rd Walmart 14 764789 Magwood Dr / Henry Tecklenburg Dr 2519779 Remount Rd / Rivers Ave 1516 819702 Glenn McConnell Pkwy / Waterstone Ln 1518 819709 Henry Tecklenburg Dr @ Charleston ENT 1518 1819709 Savage Rd / Castlewood Dr 150 764495 W. Wildcat Blvd / Magwood Dr 250 764495 W. Wildcat Blvd / William E Murray Blvd 251 764782 Charlie Hall Blvd / Charleston Dorbester Mental Health Center 264 723221 Stuart Engals Blvd / Bowman Rd 251 819506 Magwood Dr / Ashley Crossing Blza 252 764792 Charlie Hall Blvd / Khelic Crossing Blza 254 2332212 Stuart Engals Blvd / Bowman Rd 255 819565 Savage Rd / Castlewood Blvd / Sir Scott Pl 256 819565 Savage Rd / Castlewood Blvd / Sir Scott Pl 270 796291 Skylark Dr / Savannah Hwy - (Westside) 271 796292 Skylark Dr / Savage Rd 282 764495 Glenn McConnell Pkwy / Burris Cove 283 819640 Scattlewood Dr / Savage Rd	Bench Sidewalk Sidewalk; Wooden Gazebo Sidewalk; Bench Sidewalk	Far Far Far Near Far Near Far Mid Mid Far Far Far	N	Nonated Y Nonated Y N N N N N N N N N N N N N N N N N N N	N N N N N N N N N N N N N N N N N N N	N N N N N N N N N N N N N N N N N N N	Y N N N N N N N N N N N N N N N N N N N	Solar on bus stop sign post Solar on bus stop sign post Pole Mounted Street Solar on bus stop sign post	Y N N N N N N N N N N N N N N N N N N N

764212 Maybank Highway / Old Folly Rd	Shelter; Sidewalk	Far	Υ	N	Υ	Υ	N '	Y Solar in Shelter
764227 Folly Road Blvd / Albemarle Rd	Sidewalk		Y	N	N			N Street
798129 Folly Rd / Ellis Oak Ave NB	Bench; Sidewalk	Near	Y	Υ	Υ	Υ		N None
547 2505948 Folly Rd / James Island Connector				N				N Street
798132 Folly Road Blvd / Johnson Rd	Sidewalk		Y	N	N		I	N None
798133 Folly Road Blvd / Windermere Blvd NB	Sidewalk		Y	N	N		1	N None
550 818223 Battery Island Dr / Folly Rd		Far	N	N	N	N	N I	N None
551 2505944 Grimball Rd Ext / Folly Rd		Near	N	N	Υ	N	N '	Y Solar on bus stop sign post
552 2505943 Secessionville Rd / Grimball Rd Ext				N				N None
553 764196 Central Park Rd / Folly Rd	Sidewalk		Y	N	N			N None
554 764165 Secessionville Rd / Rainbow Rd	Sidewalk		Y	N	N			N None
764166 Secessionville Rd / Westmoreland Ave	Sidewalk		Y	N	N			N Street
764169 Secessionville Rd / Westchester Playground	Sidewalk		Y	N	N			N Street
557 764170 Secessionville Rd / Sineca Pl	Sidewalk		Y	N	N			N Street
558 764173 Fort Johnson Rd / Jeffords St	Sidewalk		Y	N	N			N None
754173 Fort Johnson Rd / Secessionville Rd	Sidewalk	Far	· v	N	N	N		N Solar on bus stop sign post
660 2505945 Sol Legare Rd / Folly Rd	Jidewalk	1 01	- '	N				N Street
2505949 Fleming Rd / Houghton Dr				IN .				N None
662 2505949 Central Park Rd / Fleming Rd								N Street
63 764190 Folly Rd / Ellis Oak Ave SB	Bike Lane; Sidewalk		Υ	N	N			N None
64 2505941 Central Park Rd / EME Apartments	Bike Lane; Sidewalk		T	IN	N			N Street
65 2505942 Central Park Rd / Yale Dr								N None
67 2505950 Fleming Rd / Stir Creek Rd								N None
68 2517384 Senior Center at Dorchester Road	Sidewalk		Υ	N	N			N None
69 2505947 Folly Rd / Joe Richardson Rd (Private Rd)								N None
70 2505938 Folly Rd / Old Folly Rd SB								N None
71 764214 Folly Road Blvd / Formosa Dr	Sidewalk		Υ	N	N			N None
764219 Folly Road Blvd / Windermere Blvd	Shelter; Bus Pull-off Lane; Sidewalk		Υ	N	N			Y Street
73 2505953 Albemarle Rd / Folly Rd SB	Sidewalk	Mid	Υ	N	N	N		N Street
74 2455699 Coleman Blvd / Patriots Point Blvd	Sidewalk		Υ	N	N			N None
75 798120 Folly Rd / Camp Rd SB	Shelter; Bench		N	Υ	N		-	Y Unknown
76 798122 Folly Rd / Prescott St	Bike Lane		N	N	N			N None
77 798124 Walmart @ Folly Rd	Sidewalk		Y	N	N			N Unknown
78 2517406 Hwy 17 N / Indigo Market Dr	Shelter, Sidewalk	Mid	Υ	N	N	Υ	Υ	Y Street
79 819328 Folly Rd / Hunley Ave	,							N Pole Mounted
80 819329 Folly Rd / Fort Johnson	Sidewalk		Υ	N	N			N None
81 2320924 Sam Rittenberg Blvd / Oxford St	Sucwalk		-	.,	14			N None
82 764417 Sam Rittenberg Blvd / Oxford St 764417 Sam Rittenberg Blvd / Ashley River Rd	Shelter; Sidewalk	Near	٧	N	٧	٧	N '	Y Solar on bus stop sign post
83 764453 Sam Rittenberg Blvd / Trailee Dr	Bench: Sidewalk	Mid	1	Y- Donated	N	N N		N Solar on bus stop sign post
84 764482 Ashley Landing Mall	Shelter: Sidewalk	Mid	Y	Y- Donated N	N N	Y		
		Mid				Y		
85 764784 Hwy 17 / Ashley Town Center Dr	Sidewalk		Y	N	N			N Street
R6 764506 Sam Rittenberg Blvd / Durham Pl		Near	N	N	N	N		N Solar on bus stop sign post
87 764790 Sam Rittenburg Blvd / Altman St		Mid	N	N	N	N		N Solar on bus stop sign post
88 800546 Sam Rittenberg Blvd / Plugs Appliance Store	Sidewalk		Y	N	N			N Street
89 805193 Sam Rittenberg Blvd / Ashley Hall Rd		Far	N	N	Υ	N		N Solar on bus stop sign post
90 2320921 Bowman Rd / Pumpkin Ln								N Street
91 819710 Sam Rittenberg / Heartland Hospice	Sidewalk; Wooden Shelter	Mid	Υ	N	N	N		Y Street
764393 Sam Rittenberg Blvd / Outback Plaza	Sidewalk		Υ	N	N			N None
764441 Sam Rittenberg Blvd / Ashley Hall Rd	Sidewalk	Far	Y	N	Υ	N	N I	N Solar on bus stop sign post
764501 Sam Rittenberg Blvd / Gamecock Ave		Mid	N	N	N	N		N Solar on bus stop sign post
95 764786 Sam Rittenburg Blvd / Poston Rd	Sidewalk	Near	Y	N	Υ	N	N I	N Solar on bus stop sign post
96 794856 Sam Rittenberg Blvd / Ashley River Rd	Shelter; Sidewalk		Y	N	N		,	Y None
794861 Sam Rittenberg Blvd / N. Woodmere Dr	Shelter: Sidewalk		Y	N	N		,	Y Street
98 794862 Sam Rittenberg Blvd / Downing St								N Street
99 794865 Sam Rittenberg Blvd / Amberly Rd								N Street
00 819696 Sam Rittenberg Blvd / Colonial Village Apts	Sidewalk	Mid	Υ	N	N	N		N Solar on bus stop sign post
01 2320917 Hwy 17 / Old Georgetown Rd	Sidewalk	14110	•					N Street
764451 Johnnie Dodds Blvd (Frontage Rd) / S Shelmore Blvd (N of Hwy 17)	Bike Lane: Bench: Sidewalk		v	٧	N			N None
		Mid	v .	N	N	N		
	Bike Lane; Sidewalk	IVIIÜ	T V	N V		IN		N Solar on bus stop sign post
764469 Johnnie Dodds Blvd (Frontage Rd) / Queensborough Shopping Center	Bike Lane; Metal Bench; Sidewalk		Y		N			N Street
764473 Johnnie Dodds Blvd (Frontage Rd) / Lake Hunter Circle	Bike Lane; Sidewalk		Y	N	N			N Street
764805 Johnnie Dodds Blvd (Frontage Rd) / Runaway Bay Dr	Bike Lane; Sidewalk		Y	N	N			N Street
764826 Johnnie Dodds Blvd (Frontage Rd) / Bowman Rd (N of Hwy 17)	Bench; Sidewalk; Bike Lane	Far	Y	Y	N	Υ		N Solar on bus stop sign post
98 764838 Hwy 17 / Beaucastle Rd	Sidewalk		Υ	N	N			N None
9 819342 Bowman Rd / Old Georgetown Rd	Sidewalk		Υ	N	N			N None
0 819343 Coleman Blvd / Patriots Point Rd								N Street
1 764489 Stuart Engals Blvd / Wando Crossing Shopping Center		Mid	N	N	N	N		N None
2 764404 Houston Northcutt Blvd / Harbor Pointe Dr								N None
					N	M	N I	N Solar on bus stop sign post
3 764415 Houston Northcutt Blvd / Harris Teeter	Bench	Mid	N	Y	N	IN		Y Solar on bus stop sign post
13 764415 Houston Northcutt Blvd / Harris Teeter 14 764514 Hungry Neck Blvd / Theater Dr	Shelter; Sidewalk	Mid	N Y	N N	N N	Y	N '	
13 764415 Houston Northcutt Blvd / Harris Teeter 14 764514 Hungry Neck Blvd / Theater Dr			N Y Y	N N		Y	N Y	Y Pole Mounted
3	Shelter; Sidewalk	Mid	N Y Y Y		N	Y	N Y	Y Pole Mounted N Street
3 764415 Houston Northcutt Blvd / Harris Teeter 4 764514 Hungry Neck Blvd / Theater Dr 5 764507 Towne Centre / Market Center Blvd 6 764444 Johnnie Dodds Blvd (Frontage Rd) / S Shelmore Blvd	Shelter; Sidewalk Shelter; Sidewalk Sidewalk	Mid	Y Y	N	N Y N	Y	N Y	N Street
3 764415 Houston Northcutt Blvd / Harris Teeter 4 764514 Hungy Neck Blvd / Theater Dr 5 764507 Towne Centre / Market Center Blvd 6 764444 Johnnie Dodds Blvd (Frontage Rd) / S Shelmore Blvd 7 764453 Johnnie Dodds Blvd (Frontage Rd) / Dragoon Dr	Shelter; Sidewalk Shelter; Sidewalk	Mid	Y Y	N N	N Y	Y Y	N I	N Street
3 764415 Houston Northcutt Blvd / Harris Teeter 4 764514 Hungry Neck Blvd / Theater Dr 5 764507 Towne Centre / Market Center Blvd 6 764444 Johnnie Dodds Blvd (Frontage Rd) / Shelmore Blvd 7 764458 Johnnie Dodds Blvd (Frontage Rd) / Dragoon Dr 8 819340 Anna Knapp Blvd / Johnnie Dodds Blvd (N of 17)	Shelter; Sidewalk Shelter; Sidewalk Sidewalk	Mid	Y Y	N N	N Y N	Y Y	N !	N Street N Street
3	Shelter; Sidewalk Shelter; Sidewalk Sidewalk Sidewalk; Bike Lane	Mid	Y Y	N N N	N Y N N	Y Y	N !	N Street N Street N Street
3 764415 Houston Northcutt Blvd / Harris Teeter 4 764512 Hungry Neck Blvd / Theater Dr 5 764507 Towner Centre / Market Center Blvd 6 764444 Johnnie Dodds Blvd (Frontage Rd) / S Shelmore Blvd 7 764458 Johnnie Dodds Blvd (Frontage Rd) / Dragoon Dr 8 813940 Anna Knapp Blvd / Johnnie Dodds Blvd (N of 17) 7 764467 Bowman Rd / Rosemead Rd 7 764480 Hwy 17 / Freeman Scott Rd	Shelter; Sidewalk Shelter; Sidewalk Sidewalk Sidewalk Sidewalk Sidewalk Sidewalk Metal Bench; Sidewalk	Mid	Y Y Y Y	N N N Y	N Y N N	Y	N I	N Street N Street N None N None
3	Shelter; Sidewalk Shelter; Sidewalk Sidewalk Sidewalk; Bike Lane Sidewalk Metal Bench; Sidewalk Sidewalk; Bike Lane	Mid	Y Y Y Y Y	N N N Y N	N Y N N	Y Y	N I	N Street N Street N Street N None N None N Street
3	Shelter; Sidewalk Shelter; Sidewalk Sidewalk Sidewalk; Bike Lane Sidewalk Metal Bench; Sidewalk Sidewalk; Bike Lane Sidewalk; Crosswalk	Mid Mid	Y Y Y Y Y	N N N Y Y	N Y N N N N	Y	N I	N Street N Street N None N None N Street N Street
3	Shelter; Sidewalk Shelter; Sidewalk Sidewalk Sidewalk Sidewalk Hetal Bench; Sidewalk Sidewalk Metal Bench; Sidewalk Sidewalk; Bike Lane Sidewalk; Crosswalk Sidewalk	Mid Mid Near	Y Y Y Y Y Y Y	N N N Y N N N N N N N N N N N N N N N N	N Y N N N N N N	Y	N	N
3	Shelter; Sidewalk Shelter; Sidewalk Sidewalk Sidewalk; Bike Lane Sidewalk Metal Bench; Sidewalk Sidewalk; Bike Lane Sidewalk; Crosswalk	Mid Mid	Y Y Y Y Y	N N N Y Y	N Y N N N N	Y Y Y	N	N
13 764415 Houston Northcutt Blvd / Harris Teeter 14 764514 Hungry Neck Blvd / Theater Dr 15 765450 Towne Centre / Market Center Blvd 16 764444 Dhonie Dodds Blvd (Frontage Rd) / Shelmore Blvd 17 764458 Johnnie Dodds Blvd (Frontage Rd) / Dragoon Dr 18 819340 Anna Knapp Blvd / Johnnie Dodds Blvd (N of 17) 19 764467 Bowman Rd / Rosemead Rd 10 764498 Huny 17 / Freeman Scott Rd 17 764380 Dhonie Dodds Blvd (Frontage Rd) / Lansing Dr 22 764840 Huny 17 / Venning Rd 23 794869 Towne Centre / Market Center Blvd 24 764465 Johnnie Dodds Blvd (Frontage Rd) / Anna Knapp Blvd 25 819341 Johnnie Dodds Blvd / Bowman Rd (N of 17)	Shelter; Sidewalk Shelter; Sidewalk Sidewalk Sidewalk; Bike Lane Sidewalk Metal Bench; Sidewalk Sidewalk; Bike Lane Sidewalk; Crosswalk Sidewalk Sidewalk Sidewalk	Mid Mid Near	Y Y Y Y Y Y Y Y Y Y Y Y Y Y Y Y Y	N N N Y N N N N N N N N N N N N N N N N	N Y N N N N N N N	Y Y Y	N	N
3	Shelter; Sidewalk Shelter; Sidewalk Sidewalk Sidewalk Sidewalk Sidewalk Sidewalk Metal Bench; Sidewalk Sidewalk Sidewalk Sidewalk; Bike Lane Sidewalk; Crosswalk Sidewalk Sidewalk Sidewalk Sidewalk Sidewalk Sidewalk Sidewalk	Mid Mid Near	Y Y Y Y Y Y Y	N N N Y N N N N N N N N N N N N N N N N	N Y N N N N N N N	Y Y	N	N
3	Shelter; Sidewalk Shelter; Sidewalk Sidewalk Sidewalk Sidewalk Sidewalk Sidewalk Metal Bench; Sidewalk Sidewalk; Bike Lane Sidewalk; Crosswalk Sidewalk; Crosswalk Sidewalk; Sile Lane Wooden Bench; Sidewalk Shelter; Sidewalk	Mid Mid Near	Y Y Y Y Y Y Y Y Y Y Y Y Y Y Y Y Y	N N N Y N N N N N N N N N N N N N N N N	N Y N N N N N N N N N N N N N N N N N N	Y Y Y	N	N
3	Shelter; Sidewalk Shelter; Sidewalk Sidewalk Sidewalk Sidewalk Sidewalk Sidewalk Metal Bench; Sidewalk Sidewalk Sidewalk Sidewalk; Bike Lane Sidewalk; Crosswalk Sidewalk Sidewalk Sidewalk Sidewalk Sidewalk Sidewalk Sidewalk	Mid Mid Near	Y Y Y Y Y Y Y Y Y Y Y Y Y Y Y Y	N N N Y N N N N N N N N N N N N N N N N	N Y N N N N N N N	Y Y	N	N
3	Shelter; Sidewalk Shelter; Sidewalk Sidewalk Sidewalk Sidewalk Sidewalk Sidewalk Metal Bench; Sidewalk Sidewalk; Bike Lane Sidewalk; Crosswalk Sidewalk; Crosswalk Sidewalk; Sile Lane Wooden Bench; Sidewalk Shelter; Sidewalk	Mid Mid Near	Y Y Y Y Y Y Y Y Y Y Y Y Y Y Y Y	N N N Y N N N N N N N N N N N N N N N N	N Y N N N N N N N N N N N N N N N N N N	Y Y Y	N	N
37 44415 Houston Northcutt Blvd / Harris Teeter	Shelter; Sidewalk Shelter; Sidewalk Sidewalk Sidewalk Sidewalk Sidewalk Metal Bench; Sidewalk Sidewalk; Bike Lane Sidewalk; Bike Lane Sidewalk; Crosswalk Sidewalk; Bike Lane Wooden Bench; Sidewalk Shelter; Sidewalk Shelter; Sidewalk Sidewalk	Mid Mid Near	Y Y Y Y Y Y Y Y Y Y Y Y Y Y Y Y	N N N Y N N N N N N N N N N N N N N N N	N	Y Y Y	N 1	N
13	Shelter; Sidewalk Shelter; Sidewalk	Mid Mid Near	Y Y Y Y Y Y Y Y Y Y Y Y Y Y Y Y	N N N Y N N N N N N N N N N N N N N N N	N	Y Y Y	N	N
37 64415 Houston Northcutt Blvd / Harris Teeter	Shelter; Sidewalk Shelter; Sidewalk Sidewalk Sidewalk Sidewalk Sidewalk Metal Bench; Sidewalk Sidewalk; Bike Lane Sidewalk; Bike Lane Sidewalk; Crosswalk Sidewalk; Bike Lane Wooden Bench; Sidewalk Shelter; Sidewalk Shelter; Sidewalk Sidewalk	Mid Mid Near Mid	Y Y Y Y Y Y Y Y Y Y Y Y Y Y Y Y	N N N N N N N N N N N N N N N N N N N	N	Y Y Y	N	N
13	Shelter; Sidewalk Shelter; Sidewalk	Mid Mid Near	Y Y Y Y Y Y Y Y Y Y Y Y Y Y Y Y	N N N Y N N N N N N N N N N N N N N N N	N Y N N N N N N N N N N N N N N N N N N	Y Y Y N	N	N

736 737										
737	764419 Mt Pleasant Waterfront Park	Sidewalk		Υ	N	N		N	Pole Mounted	N
737	764423 Wingo Way / Cooper River Dr	Sidewalk		Υ	N	N		N	None	N
738	819651 Coleman Blvd / Simmons St	Shelter, Sidewalk; Bike Lane; Crosswalk	Far	Υ	N	Υ	Υ	Y	Street	
	764837 Wingo Way / Sandpiper Dr WB	Metal Bench; Sidewalk		Υ	Υ	N		N	Pole Mounted	Υ
739	764829 Harry Hallman Blvd / Patriots Point Rd	Shelter; Sidewalk		Υ	N	N		Y	Street	Υ
	819654 Chuck Dawley / Old Georgetown	Sidewalk		Υ	N	N		N	None	N
	819657 Midtown Ave / MUSC Health East Cooper	Bench		N	Υ	N		N	Pole Mounted	N
	819658 Myrick Rd / Chuck Dawley Blvd				-			N N	None	N
	819668 Rifle Range Rd / Cassidy Ct	Sidewalk		v	N	N		N N	Street	N
	819669 Coleman / Moultrie Middle School	Sidewalk			N N	N		N N	Pole Mounted	N N
745	819670 Patriots Point Blvd / Coleman Blvd	Sidewalk			N	N		N	Street	N
746 2	2320922 Watermark Rd / Appling Dr	Sidewalk		Υ	N	N		N	Unknown	N
747	764339 Coleman Blvd / Moultrie Middle School	Bench; Sidewalk		Υ	Υ	N		N	Pole Mounted	N
748	764341 Coleman Blvd / Mill St EB	Sidewalk		Υ	N	N		N	Pole Mounted	N
749	764360 Rifle Range Rd / Shucker Cir	Sidewalk		Υ	N	N		N	None	N
750	764368 Coleman Blvd / Shrimp Boat Ln	Sidewalk; Bike Lane		Υ	N	N		N	Pole Mounted	N
	764380 Coleman Blvd / Provincial Circle	Sidewalk; Bike Lane		v	N	N		N	Pole Mounted	N
	2320916 Hwy 17 / S Morgan Point Rd	Sidewalk			N .	N		N N	Street	N
	764834 Wingo Way / Sandpiper Dr EB	Sidewalk			N N	N		N N	Street	N
		Sidewalk: Crosswalk				Y		N N	Street	N N
	764877 Mt Pleasant Waterfront Park		***		N	N N		N		N N
	764349 Coleman Blvd / Brookgreen Town Center	Shelter; Sidewalk; Bike Lane	Mid		N		Y	Y	Street	
	794857 Wingo Way / Cooper River Dr	Sidewalk			N	N		N	Street	N
	764836 Coleman Blvd / Simmons St	Shelter; Sidewalk; Bike Lane; Crosswalk	Far	Υ		Υ	Y	Y	Pole Mounted	
758	819652 Coleman Blvd / Sea Island Shopping II							N	None	N
759	819653 Myrick / Chuck Dawley							N	Street	N
760	819655 Chuck Dawley Blvd / Old Georgetown Rd	Sidewalk		Υ	N	N		N	None	N
	764515 Sweetgrass Basket Pkwy / Two Island Ct							N	None	N
	764522 Sweetgrass Basket Pkwy / Basketweave Dr	Shelter, Sidewalk	Near	Y	Υ	N	Υ	Y Y	Pole Mounted	Υ
	764528 Six Mile Rd / Tea Planter Ln	Shelter, Sidewalk	Mid		N N	N	N	Y Y	Solar on bus stop sign post	Y
	764573 Hwy 17 / Brickyard Pkwy	Sidewalk; Crosswalk			N N	Y	**	N N	Street	N N
						7				N N
	764606 Hwy 17 / Hwy 41	Sidewalk; Crosswalk			N	Ť.		N N	Street	N
	819674 Hwy 17 / Park West	Sidewalk			N	N		N	Street	N
	819671 Hwy 17 / Long Point Rd	Sidewalk	Near		N	Υ	N	N N	Street	N
768	764626 Hwy 17 / Lexington Dr	Sidewalk		Y	N	N		N	Street	N
	819675 Mt Pleasant Hospital							N	Pole Mounted	N
	819676 Carolina Park Blvd / Hwy 17							N	Street	N
	764694 Wando High School	Shelter: Sidewalk	Mid	Υ	N	N	Υ	Y Y	Pole Mounted	Υ
	764536 Hwy 17 / Long Point Rd	Sidewalk	Far	Y	N	Y	N	N N	Solar on bus stop sign post	N
	764590 Hwy 17 / Hwy 41	Sidewalk; Crosswalk		v	N .	Y		N	Street	N
	794871 Sweetgrass Basket Pkwy / Two Island Ct	Sidewalk			N	N		N N	None	N
		Shelter: Sidewalk	Mid							IN
	794872 Six Mile Rd / Tea Planter Ln				N	N	N	Y Y	None	Y
	794875 Hwy 17 / Hamlin Rd	Sidewalk; Crosswalk			N	Υ		N	Street	N
	800698 Sweetgrass Basket Pkwy / Basketweave Dr	Sidewalk		Υ	N	N		N	Pole Mounted	N
778 2	2329735 Hwy 17 / National Dr							N	Pole Mounted	N
	2320923 Harry Hallman Blvd / Patriots Point Rd	Sidewalk		Y	N	N		N	Street	N
780	764616 Walmart - Market At Oakland (Park & Ride)	Crosswalk		N	N	Υ		N	Pole Mounted	N
781	764176 James Island Walmart (Park & Ride)		Parking Lot		N			N N	Pole Mounted	N
	764776 Rivers Ave Park & Ride	Shelter		Υ	N		γ	Y Y	Pole Mounted	Υ
	819712 Calhoun St. / Ashley Ave	Bench; Sidewalk	Near	Υ	Y- Donated	Υ	γ	N N	Street	N
	800548 Meeting St / Columbus St	Sidewalk			N	N		N N	None	N
	764795 Dreamliner Dr / Boeing	Shelter			N N	N		Y	Street	V
	764914 Dorchester Village Shopping Center Park & Ride	Shelter; Bicycle Rack			N	N/A	V	v v	Solar in Shelter	· ·
	764914 Dorchester Village Snopping Center Park & Ride		Parking Lot				T	T T		Y
	766423 North Charleston Visitors Center/Fire Museum 766436 Tanger Outlet Center	Sidewalk; Shelter Covered Bench; Sidewalk; Bus stop at Saks Fifth Ave. store		Y	N	N N		Y	Pole Mounted	Y
		Covered Bench: Sidewalk: Bus stop at Saks Fifth Ave. store			Y			N	Pole Mounted	
790				Υ	•					Y
	764307 Visitors Center on John St	Shelter; Sidewalk; Bus Pull-off Lane	Far		N	Υ	Υ	N Y	Street	Y
791	764307 Visitors Center on John St 794764 Savannah Hwy / Wesley Dr	Shelter; Sidewalk; Bus Pull-off Lane Sidewalk	Far		N N	Y N	Υ	N Y	Street Street	Y Y N
791	764307 Visitors Center on John St	Shelter; Sidewalk; Bus Pull-off Lane	Far			Υ	Υ	N Y	Street	Y Y N Y
791 792	764307 Visitors Center on John St 794764 Savannah Hwy / Wesley Dr	Shelter; Sidewalk; Bus Pull-off Lane Sidewalk	Far	Y Y		Y N	Y	N Y	Street Street	Y Y N Y
791 792 793	764307 Visitors Center on John St 794764 Savannah Hwy / Wesley Dr 764233 Savannah Hwy / West Harrison Rd 794765 Savannah Hwy / Parish Rd	Shelter; Sidewalk; Bus Pull-off Lane Sidewalk Stone Bench; Sidewalk	Far Mid	Y Y Y	N Y	Y N N	Y	N Y N N	Street Street None Street	Y Y N Y N
791 792 793 794	764307 Visitors Center on John St 794764 Savannah Hwy / Wesley Dr 764233 Savannah Hwy / West Harrison Rd 794765 Savannah Hwy / Parish Rd 764242 Savannah Hwy / Blessed Sacrament School	Shelter; Sidewalk; Bus Pull-off Lane Sidewalk Stone Bench; Sidewalk Sidewalk Sidewalk	Mid	Y Y Y Y	N Y N	Y N N		N Y N N N N N N	Street Street None Street Solar on bus stop sign post	Y N
791 792 793 794 795	764307 Visitors Center on John St 794764 Savannah Hwy / Wesley Dr 764233 Savannah Hwy / West Harrison Rd 794765 Savannah Hwy / Parish Rd 764242 Savannah Hwy / Biessed Sacrament School 794777 Savannah Hwy / Dupont Rd	Shelter; Sidewalk; Bus Pull-off Lane Sidewalk Stone Bench; Sidewalk Sidewalk Sidewalk		Y Y Y Y	N Y N N	Y N N N N	N	N Y N N N N N N N N N N N N N N N N N N	Street Street None Street Solar on bus stop sign post Street	Y N N
791 792 793 794 795 796	764307 Visitors Center on John St 794764 Savannah Hwy / West Harrison Rd 794765 Savannah Hwy / West Harrison Rd 794765 Savannah Hwy / Parish Rd 764242 Savannah Hwy / Blessed Sacrament School 794777 Savannah Hwy / Dupont Rd 794767 Savannah Hwy / Apollo Rd	Shelter; Sidewalk; Bus Pull-off Lane Sidewalk Stone Bench; Sidewalk Sidewalk Sidewalk Sidewalk	Mid	Y Y Y Y	N Y N	N N N N N Y	N	N Y N N N N N N	Street Street None Street Solar on bus stop sign post Street Street	Y N N
791 792 793 794 795 796 797	764307 Visitors Center on John St 794764 Savannah Hwy / Wesley Dr 764233 Savannah Hwy / West Harrison Rd 794765 Savannah Hwy / Parish Rd 764242 Savannah Hwy / Bessed Sacrament School 794777 Savannah Hwy / Dupont Rd 794767 Savannah Hwy / Apollo Rd 794765 Savannah Hwy / Apollo Rd 794768 Savannah Hwy / West Oak Forest Dr	Sheher; Sidewalk; Bus Pull-off Lane Sidewalk Stone Bench; Sidewalk Sidewalk Sidewalk Sidewalk Sidewalk Sidewalk	Mid	Y Y Y Y Y Y Y Y Y Y Y Y Y Y Y Y Y Y	N Y N N N N	Y N N N Y N	N	N Y N N N N N N N N N N N N N N N N N N	Street Street None Street Solar on bus stop sign post Street Street Street	Y N N
791 792 793 794 795 796 797	764307 Visitors Center on John St 794765 Aswannah Hwy / Wesley Dr 764233 Savannah Hwy / West Harrison Rd 794765 Savannah Hwy / Parish Rd 764242 Savannah Hwy / Blessed Sacrament School 794777 Savannah Hwy / Joupont Rd 794767 Savannah Hwy / Albessed Sacrament School 794767 Savannah Hwy / Apollo Rd 794766 Savannah Hwy / West Oak Forest Dr 794766 Savannah Hwy / West Oak Forest Dr 794766 Savannah Hwy / West Oak Forest Dr	Sheter; Sidewalk; Bus Pull-off Lane Sidewalk Stone Bench; Sidewalk Sidewalk Sidewalk Sidewalk Sidewalk Sidewalk	Mid	Y Y Y Y Y Y Y	N Y N N N N N	Y N N N N N N N N N N N N N N N N N N N	N	N Y N N N N N N N N N N N N N N N N N N	Street Street None Street Solar on bus stop sign post Street Street Street Street	Y N N
791 792 793 794 795 796 797 798	764307 Visitors Center on John St 794764 Savannah Hwy / Wesley Dr 764233 Savannah Hwy / West Harrison Rd 794765 Savannah Hwy / Parish Rd 764242 Savannah Hwy / Bessed Sacrament School 794777 Savannah Hwy / Dupont Rd 794765 Savannah Hwy / Apollo Rd 794768 Savannah Hwy / Mest Oak Forest Dr 794769 Savannah Hwy / Wateree Dr 7947760 Savannah Hwy / Wateree Dr 794770 Savannah Hwy / Forest Dr	Sheher; Sidewalk; Bus Pull-off Lane Sidewalk Stone Bench; Sidewalk	Mid	Y Y Y Y Y Y Y Y Y	N Y N N N N N N	Y N N N N N N N N N N N N N N N N N N N	N	N Y N N N N N N N N N N N N N N N N N N	Street Street None Street Solar on bus stop sign post Street Street Street Street Street Street	Y N N N N N N Y N N N N N N N N
791 792 793 794 795 796 797 798 799 800	764307 Visitors Center on John St 794765 Savannah Hwy / West Harrison Rd 794765 Savannah Hwy / Parish Rd 794765 Savannah Hwy / Parish Rd 764242 Savannah Hwy / Farish Rd 794775 Savannah Hwy / Blessed Sacrament School 794777 Savannah Hwy / Johio Rd 794765 Savannah Hwy / Johio Rd 794765 Savannah Hwy / West Oak Forest Dr 794765 Savannah Hwy / Metree Dr 794770 Savannah Hwy / Fairartliff Dr 794771 Savannah Hwy / Markfield Dr	Sheter; Sidewalk; Bus Pull-off Lane Sidewalk Stone Bench; Sidewalk	Mid	Y Y Y Y Y Y Y Y Y Y	N Y N N N N N N N	Y N N N N Y N N N N N N N N N N N N N N	N	N Y N N N N N N N N N N N N N N N N N N	Street Street None Street Solar on bus stop sign post Street Street Street Street Street Street Street Street	Y N N
791 792 793 794 795 796 797 798 799 800 801	764307 Visitors Center on John St 794764 Savannah Hwy / Wesley Dr 764233 Savannah Hwy / Wesl Harrison Rd 794765 Savannah Hwy / Parish Rd 764242 Savannah Hwy / Buses Sarament School 794777 Savannah Hwy / Dupont Rd 794767 Savannah Hwy / Dupont Rd 794765 Savannah Hwy / West Cak Forest Dr 794769 Savannah Hwy / Wateree Dr 794770 Savannah Hwy / Rarcillff Dr 794771 Savannah Hwy / Martifield Dr 794772 Savannah Hwy / Martifield Dr 794772 Savannah Hwy / Martifield Dr	Sheher; Sidewalk; Bus Pull-off Lane Sidewalk Stone Bench; Sidewalk	Mid	Y Y Y Y Y Y Y Y Y Y Y Y Y Y Y Y Y Y Y	N Y N N N N N N N N	Y N N N N N N N N N N N N N N N N N N N	N	N Y N N N N N N N N N N N N N N N N N N	Street Street None Street Solar on bus stop sign post Street Street Street Street Street Street Street Street	Y N N N N N N Y N N N N N N N N
791 792 793 794 795 796 797 798 799 800 801	764307 Visitors Center on John St 794764 Savannah Hwy / West Harrison Rd 794765 Savannah Hwy / Parish Rd 794765 Savannah Hwy / Farish Rd 764242 Savannah Hwy / Blessed Sacrament School 794777 Savannah Hwy / Alpolio Rd 794765 Savannah Hwy / Alpolio Rd 794765 Savannah Hwy / West Oak Forest Dr 794765 Savannah Hwy / Farish Hwy / Brownah Hwy / Parish Hwy / Parish Hwy / Parish Hwy / Parish Hwy / West Oak Forest Dr 794770 Savannah Hwy / Braitfield Dr 794772 Savannah Hwy / White Oak Dr 794775 Savannah Hwy / White Oak Dr 794775 Savannah Hwy / White Oak Dr	Sheter; Sidewalk; Bus Pull-off Lane Sidewalk Stone Bench; Sidewalk	Mid Near	Y Y Y Y Y Y Y Y Y Y Y Y Y Y Y Y Y Y Y	N Y N N N N N N N	Y N N N N Y N N N N N N N N N N N N N N	N N	N Y N N N N N N N N N N N N N N N N N N	Street Street None Street Solar on bus stop sign post Street Street Street Street Street Street Street Street	Y N N N N N N Y N N N N N N N N
791 792 793 794 795 796 797 798 799 800 801	764307 Visitors Center on John St 794764 Savannah Hwy / Wesley Dr 764233 Savannah Hwy / Wesl Harrison Rd 794765 Savannah Hwy / Parish Rd 764242 Savannah Hwy / Buses Sarament School 794777 Savannah Hwy / Dupont Rd 794767 Savannah Hwy / Dupont Rd 794765 Savannah Hwy / West Cak Forest Dr 794769 Savannah Hwy / Wateree Dr 794770 Savannah Hwy / Rarcillff Dr 794771 Savannah Hwy / Martifield Dr 794772 Savannah Hwy / Martifield Dr 794772 Savannah Hwy / Martifield Dr	Sheher; Sidewalk; Bus Pull-off Lane Sidewalk Stone Bench; Sidewalk	Mid	Y Y Y Y Y Y Y Y Y Y Y Y Y Y Y Y Y Y Y	N Y N N N N N N N N	Y N N N N N N N N N N N N N N N N N N N	N	N Y N N N N N N N N N N N N N N N N N N	Street Street None Street Solar on bus stop sign post Street Street Street Street Street Street Street Street	Y N N N N N N Y N N N N N N N N
791 792 793 794 795 796 797 798 799 800 801 802 803	764307 Visitors Center on John St 794765 Savannah Hwy / West Harrison Rd 794765 Savannah Hwy / West Harrison Rd 794765 Savannah Hwy / Parish Rd 764242 Savannah Hwy / Parish Rd 764242 Savannah Hwy / Dupont Rd 794767 Savannah Hwy / Dupont Rd 794765 Savannah Hwy / West Oak Forest Dr 794767 Savannah Hwy / West Oak Forest Dr 794769 Savannah Hwy / Fairartiff Dr 794771 Savannah Hwy / Markfield Dr 794771 Savannah Hwy / White Oak Dr 794775 Savannah Hwy / Braxton Ave 794776 Savannah Hwy / Braxnah Hwy / White Oak Dr	Shelter; Sidewalk; Bus Pull-off Lane Sidewalk Stone Bench; Sidewalk	Mid Near	Y Y Y Y Y Y Y Y Y Y Y Y Y Y Y Y Y Y Y	N Y N N N N N N N N N	Y N N N N N N N N N N N N N N N N N N N	N N	N Y N N N N N N N N N N N N N N N N N N	Street Street None Street Solar on bus stop sign post Street	Y N N N N N N Y N N N N N N N N
791 792 793 794 795 796 797 798 799 800 801 802 803 804	764307 Visitors Center on John St 794764 Savannah Hwy / Wesley Dr 764233 Savannah Hwy / Wesley Harrison Rd 794765 Savannah Hwy / Parish Rd 764242 Savannah Hwy / Dupont Rd 794767 Savannah Hwy / Dupont Rd 794767 Savannah Hwy / Dupont Rd 794768 Savannah Hwy / Apollo Rd 794768 Savannah Hwy / West Oak Forest Dr 794769 Savannah Hwy / Wateree Dr 794770 Savannah Hwy / Martfield Dr 794771 Savannah Hwy / Martfield Dr 794772 Savannah Hwy / Martfield Dr 794775 Savannah Hwy / Bratton Ave 794775 Savannah Hwy / Bratton Ave 794775 Savannah Hwy / Bratton Ave 794775 Savannah Hwy / Wappoo Rd 764313 Savannah Hwy / Wappoo Rd 764313 Savannah Hwy / Wappoo Rd 764313 Savannah Hwy / Bratton Ave	Sheher; Sidewalk; Bus Pull-off Lane Sidewalk Stone Bench; Sidewalk	Mid Near	Y Y Y Y Y Y Y Y Y Y Y Y Y Y Y Y Y Y Y	N Y N N N N N N N N N N N N N N N N N N	Y N N N N N N N N N N N N N N N N N N N	N N	N Y N N N N N N N N N N N N N N N N N N	Street Street None Street Solar on bus stop sign post Street	Y N N N N N N N N N N N N N N N N N N N
791 792 793 794 795 796 797 798 799 800 801 802 803 804 805	764307 Visitors Center on John St 794765 Savannah Hwy / West Harrison Rd 794765 Savannah Hwy / West Harrison Rd 794765 Savannah Hwy / Parish Rd 764242 Savannah Hwy / Parish Rd 764242 Savannah Hwy / Dupont Rd 794767 Savannah Hwy / Dupont Rd 794765 Savannah Hwy / West Oak Forest Dr 794765 Savannah Hwy / West Oak Forest Dr 794769 Savannah Hwy / Harrier Dr 794770 Savannah Hwy / Martifield Dr 794771 Savannah Hwy / Martifield Dr 794772 Savannah Hwy / White Oak Dr 794775 Savannah Hwy / Wast Oak Dr 794775 Savannah Hwy / Wast Oak Dr 794776 Savannah Hwy / Wast Oak Dr 794776 Savannah Hwy / Wast Oak Dr 794776 Savannah Hwy / Wast Oak Dr 76476343 Savannah Hwy / Orleans Rd 764334 Salvel River Rd / Bees Ferry Rd	Shelter; Sidewalk; Bus Pull-off Lane Sidewalk Stone Bench; Sidewalk	Mid Near	Y Y Y Y Y Y Y Y Y Y Y Y Y Y Y Y Y Y Y	N Y N N N N N N N N N N N N N N N N N N	Y N N N N N N N N N N N N N N N N N N N	N N	N Y N N N N N N N N N N N N N N N N N N	Street Street None Street Solar on bus stop sign post Street	Y N N N N N N N N N N N N N N N N N N N
791 792 793 794 795 796 797 798 800 801 802 803 804 805 806	764307 Visitors Center on John St 794764 Savannah Hwy / Wesley Dr 764233 Savannah Hwy / Wesley Harrison Rd 794765 Savannah Hwy / Parish Rd 764242 Savannah Hwy / Plessed Sacrament School 794777 Savannah Hwy / Dupont Rd 794765 Savannah Hwy / Dupont Rd 794768 Savannah Hwy / West Oak Forest Dr 794768 Savannah Hwy / West Oak Forest Dr 794769 Savannah Hwy / Wateree Dr 794770 Savannah Hwy / Wateree Dr 794771 Savannah Hwy / Harfield Dr 794772 Savannah Hwy / Bratton Ave 794775 Savannah Hwy / Pirakton Ave 794776 Savannah Hwy / Wateren Sd 764313 Savannah Hwy / Orleans Rd 764324 Ashley River Rd / Glendiale Dr	Sheher; Sidewalk; Bus Pull-off Lane Sidewalk Stone Bench; Sidewalk	Mid Near	Y Y Y Y Y Y Y Y Y Y Y Y Y Y Y Y Y Y Y	N Y N N N N N N N N N N N N N N N N N N	Y N N N N N N N N N N N N N N N N N N N	N N	N Y N N N N N N N N N N N N N N N N N N	Street Street None Street Solar on bus stop sign post Street	Y N N N N N N N N N N N N N N N N N N N
791 792 793 794 795 796 797 798 799 800 801 802 803 804 805 806 807	764307 Visitors Center on John St 794765 Savannah Hwy / West Harrison Rd 794765 Savannah Hwy / West Harrison Rd 794765 Savannah Hwy / Parish Rd 794765 Savannah Hwy / Dupont Rd 794767 Savannah Hwy / Dupont Rd 794767 Savannah Hwy / Dupont Rd 794768 Savannah Hwy / West Oak Forest Dr 794769 Savannah Hwy / West Oak Forest Dr 794769 Savannah Hwy / Harriff Dr 794775 Savannah Hwy / Harriff Dr 794775 Savannah Hwy / Brarkfield Dr 794775 Savannah Hwy / Wist Oak Dr 794776 Savannah Hwy / Wist Oak Dr 794776 Savannah Hwy / White Oak Dr 794775 Savannah Hwy / Waspoo Rd 764313 Savannah Hwy / Vorleans Rd 764334 Ashley River Rd / Des Ferry Rd 764527 Ashley River Rd / Glendale Dr 764517 Ashley River Rd / Glendale Dr	Sheher; Sidewalk; Bus Pull-off Lane Sidewalk Stone Bench; Sidewalk	Mid Near Far Mid	Y Y Y Y Y Y Y Y Y Y Y Y Y Y Y Y Y Y Y	N Y N N N N N N N N N N N N N N N N N N	Y N N N N N N N N N N N N N N N N N N N	N N	N Y N N N N N N N N N N N N N N N N N N	Street Street None Street Solar on bus stop sign post Street	Y N N N N N N N N N N N N N N N N N N N
791 792 793 794 795 796 797 798 800 801 802 803 804 805 806 807 808	764307 Visitors Center on John St 794765 Savannah Hwy / West Harrison Rd 794765 Savannah Hwy / West Harrison Rd 794765 Savannah Hwy / Parish Rd 764242 Savannah Hwy / Parish Rd 764242 Savannah Hwy / Dupont Rd 794767 Savannah Hwy / Dupont Rd 794767 Savannah Hwy / Dupont Rd 794765 Savannah Hwy / West Cak Forest Dr 794769 Savannah Hwy / West Cak Forest Dr 794779 Savannah Hwy / Wateree Dr 794779 Savannah Hwy / Bratcliff Dr 794771 Savannah Hwy / Bratcliff Dr 794775 Savannah Hwy / Braxton Ave 794775 Savannah Hwy / Braxton Ave 794776 Savannah Hwy / West Cak Forest Dr 764513 Savannah Hwy / Orleans Rd 764514 Ashley River Rd / Glendale Dr 764517 Ashley River Rd / Glendale Dr 764517 Ashley River Rd / Glendale Dr 764517 Ashley River Rd / Glendale Dr	Sheher; Sidewalk; Bus Pull-off Lane Sidewalk Stone Bench; Sidewalk	Mid Near Far Mid Mid	Y Y Y Y Y Y Y Y Y Y Y Y Y Y Y Y Y Y Y	N Y N N N N N N N N N N N N N N N N N N	Y N N N N N N N N N N N N N N N N N N N	N N N	N Y N N N N N N N N N N N N N N N N N N	Street Street None Street Solar on bus stop sign post Street	Y N N N N N N N N N N N N N N N N N N N
791 792 793 794 795 796 797 798 799 800 801 802 803 804 805 806 807 808	764307 Visitors Center on John St 794765 Savannah Hwy / West Harrison Rd 794765 Savannah Hwy / West Harrison Rd 794765 Savannah Hwy / Parish Rd 794765 Savannah Hwy / Parish Rd 794767 Savannah Hwy / Dupont Rd 794767 Savannah Hwy / Joupont Rd 794767 Savannah Hwy / West Oak Forest Dr 794767 Savannah Hwy / West Oak Forest Dr 794769 Savannah Hwy / Harriere Dr 794770 Savannah Hwy / Briarcliff Dr 794771 Savannah Hwy / Harriere Dr 794771 Savannah Hwy / Martinon Are 794775 Savannah Hwy / Marton Are 794775 Savannah Hwy / Marton Are 794775 Savannah Hwy / Forest Rd 79475 Savannah Hwy / Forest Rd 79475 Savannah Hwy / Forest Rd 794737 Savannah Hwy / Ray Forest Rd 794737 Savannah	Sheher; Sidewalk; Bus Pull-off Lane Sidewalk Stone Bench; Sidewalk	Mid Near Far Mid Mid	Y Y Y Y Y Y Y Y Y Y Y Y Y Y Y Y Y Y Y	N Y N N N N N N N N N N N N N N N N N N	Y N N N N N N N N N N N N N N N N N N N	N N	N Y N N N N N N N N N N N N N N N N N N	Street Street None Street Solar on bus stop sign post Street	Y N N N N N N N N N N N N N N N N N N N
791 792 793 794 795 796 797 798 799 800 801 802 803 804 805 806 807 808	764307 Visitors Center on John St 794765 Savannah Hwy / West Harrison Rd 794765 Savannah Hwy / Parish Rd 794765 Savannah Hwy / Parish Rd 764243 Savannah Hwy / Parish Rd 764243 Savannah Hwy / Dupont Rd 794767 Savannah Hwy / Dupont Rd 794767 Savannah Hwy / West Oak Forest Dr 794767 Savannah Hwy / West Oak Forest Dr 794779 Savannah Hwy / Mertere Dr 794770 Savannah Hwy / Briarcliff Dr 794771 Savannah Hwy / Briarcliff Dr 794775 Savannah Hwy / Waston Awe 794776 Savannah Hwy / Paraton Awe 794776 Savannah Hwy / Orleans Rd 764314 Ashley River Rd / Glendale Dr 764517 Ashley River Rd / Glendale Dr 764517 Ashley River Rd / Old Parsonage Rd 764304 Ashley River Rd / Old Parsonage Rd 764304 Ashley River Rd / Dogwood Rd 764800 Ashley River Rd / Dogwood Rd	Sheher; Sidewalk; Bus Pull-off Lane Sidewalk Stone Bench; Sidewalk	Mid Near Far Mid Mid Near	Y Y Y Y Y Y Y Y Y Y Y Y Y Y Y Y Y Y Y	N Y N N N N N N N N N N N N N N N N N N	Y N N N N N N N N N N N N N N N N N N N	N N N N N	N Y N N N N N N N N N N N N N N N N N N	Street Street None Street Solar on bus stop sign post Street	Y N N N N N N N N N N N N N N N N N N N
791 792 793 794 795 796 797 798 799 800 801 802 803 804 805 806 807 808 809 810	764307 Visitors Center on John St 794765 Savannah Hwy / West Harrison Rd 794765 Savannah Hwy / Farish Rd 764242 Savannah Hwy / Farish Rd 764242 Savannah Hwy / Farish Rd 794767 Savannah Hwy / Blessed Sacrament School 794777 Savannah Hwy / Joupont Rd 794766 Savannah Hwy / West Oak Forest Dr 794765 Savannah Hwy / West Oak Forest Dr 794769 Savannah Hwy / Harriere Dr 794770 Savannah Hwy / Harriere Dr 794771 Savannah Hwy / Harriere Dr 794775 Savannah Hwy / White Oak Dr 794775 Savannah Hwy / Waston Awe 794776 Savannah Hwy / Torkan Awe 794775 Savannah Hwy / Orleans Rd 764313 Savannah Hwy / Orleans Rd 764313 Ashiey River Rd / Bees Ferry Rd 764527 Ashiey River Rd / Glendale Dr 764517 Ashiey River Rd / Glendale Dr 764517 Ashiey River Rd / Glendale Dr 764503 Ashiey River Rd / Glendale Dr 7646047 Ashiey River Rd / Magwood Dr 7646497 Ashiey River Rd / Magwood Dr 7646497 Ashiey River Rd / Magwood Dr 7646497 Ashiey River Rd / Magwood Dr	Sheher; Sidewalk; Bus Pull-off Lane Sidewalk Stone Bench; Sidewalk	Mid Near Far Mid Mid Near	Y Y Y Y Y Y Y Y Y Y Y Y Y Y Y Y Y Y Y	N Y N N N N N N N N N N N N N N N N N N	Y N N N N N N N N N N N N N N N N N N N	N N N	N Y N N N N N N N N N N N N N N N N N N	Street Street None Street Solar on bus stop sign post Street	Y N N N N N N N N N N N N N N N N N N N
791 792 793 794 795 796 797 798 799 800 801 802 803 804 805 806 807 808 807 808 807 808 807 808 807 808	764307 Visitors Center on John St 794765 Savannah Hwy / West Harrison Rd 794765 Savannah Hwy / West Harrison Rd 794765 Savannah Hwy / Parish Rd 764243 Savannah Hwy / Parish Rd 764242 Savannah Hwy / Dupont Rd 794767 Savannah Hwy / Dupont Rd 794767 Savannah Hwy / West Oak Forest Dr 794767 Savannah Hwy / West Oak Forest Dr 794769 Savannah Hwy / Parisrufff Dr 794779 Savannah Hwy / Parisrufff Dr 794771 Savannah Hwy / Martfield Dr 794771 Savannah Hwy / Withte Oak Dr 794775 Savannah Hwy / Withte Oak Dr 794775 Savannah Hwy / Waston Savannah Hwy / Orleans Rd 764313 Savannah Hwy / Waston Savannah Hwy / Orleans Rd 764334 Ashley River Rd / Glendale Dr 764340 Ashley River Rd / Waston Savannah Hwy / Waston Maston Savannah Hwy / Waston Maston Ma	Sheher; Sidewalk; Bus Pull-off Lane Sidewalk Stone Bench; Sidewalk	Mid Near Far Mid Mear Mid Near	Y Y Y Y Y Y Y Y Y Y Y Y Y Y Y Y Y Y Y	N Y Y N N N N N N N N N N N N N N N N N	Y N N N N N N N N N N N N N N N N N N N	N N N N N N	N Y N N N N N N N N N N N N N N N N N N	Street Street None Street Solar on bus stop sign post Street None None	Y N N N N N N N N N N N N N N N N N N N
791 792 793 794 795 796 797 798 799 800 801 802 803 804 805 806 807 808 801 811 812 813	764307 Visitors Center on John St 794764 Savannah Hwy / West Harrison Rd 794765 Savannah Hwy / Farish Rd 764242 Savannah Hwy / Farish Rd 764242 Savannah Hwy / Farish Rd 764242 Savannah Hwy / Blessed Sacrament School 794777 Savannah Hwy / Johnon Rd 794765 Savannah Hwy / Johnon Rd 794765 Savannah Hwy / West Oak Forest Dr 794765 Savannah Hwy / Mertere Dr 794769 Savannah Hwy / Farisruffi Dr 794771 Savannah Hwy / Farisruffi Dr 794771 Savannah Hwy / Markfield Dr 794772 Savannah Hwy / Markfield Dr 794775 Savannah Hwy / Markfield Dr 794775 Savannah Hwy / Farisruffi Pr 794775 Savannah Hwy / Farisruffi Pr 794775 Savannah Hwy / Glendale Dr 794775 Savannah Hwy / Glendale Dr 764313 Savannah Hwy / Glendale Dr 764312 Ashley River Rd / Old Parsonage Rd 764512 Ashley River Rd / Old Parsonage Rd 764512 Ashley River Rd / Old Parsonage Rd 764503 Ashley River Rd / Magwood Dr 764807 Ashley River Rd / Magwood Dr 764807 Ashley River Rd / Magwood Dr 76497 Ashley River Rd / Magwood Dr 76497 Ashley River Rd / Planters Trace Apartments 7648485 Ashley River Rd / Planters Trace Apartments	Sheher; Sidewalk; Bus Pull-off Lane Sidewalk Stone Bench; Sidewalk	Mid Near Far Mid Mear Mid Near	Y Y Y Y Y Y Y Y Y Y Y Y Y Y Y Y Y Y Y	N Y N N N N N N N N N N N N N N N N N N	Y N N N N N N N N N N N N N N N N N N N	N N N N N	N Y N N N N N N N N N N N N N N N N N N	Street Street None Street Solar on bus stop sign post Street	Y N N N N N N N N N N N N N N N N N N N
791 792 793 794 795 796 797 798 799 800 801 802 803 804 805 806 807 808 809 810 811 812 813	764307 Visitors Center on John St 794765 Savannah Hwy / West Harrison Rd 794765 Savannah Hwy / West Harrison Rd 794765 Savannah Hwy / Parish Rd 764243 Savannah Hwy / Parish Rd 764242 Savannah Hwy / Dupont Rd 794767 Savannah Hwy / Dupont Rd 794767 Savannah Hwy / Dupont Rd 794768 Savannah Hwy / West Oak Forest Dr 794769 Savannah Hwy / Mest Oak Forest Dr 794769 Savannah Hwy / Harrifft Dr 794773 Savannah Hwy / Harrifft Dr 794772 Savannah Hwy / Harrifft Dr 794773 Savannah Hwy / White Oak Dr 794775 Savannah Hwy / White Oak Dr 794775 Savannah Hwy / Wastfield Dr 794775 Savannah Hwy / Wastfield Dr 794775 Savannah Hwy / Paraton Ave 794765 Savannah Hwy / Paraton Ave 794765 Savannah Hwy / Paraton Ave 764514 Ashley River Rd / Glendale Dr 764517 Ashley River Rd / Glendale Dr 764517 Ashley River Rd / Selege Ln 764512 Ashley River Rd / Oled Parsonage Rd 764512 Ashley River Rd / Moodland Rd 764503 Ashley River Rd / Magwood Dr 764800 Ashley River Rd / Magwood Dr 764800 Ashley River Rd / Sledge Ln 764493 Ashley River Rd / Sledge Ln 764493 Ashley River Rd / Sledge Ln 764493 Ashley River Rd / Ashley Hwal Plantation Rd 764478 Ashley River Rd / Ashley Hwal Plantation Rd 764478 Ashley River Rd / Ashley Hwal Plantation Rd 764478 Ashley River Rd / Ashley Hwal Plantation Rd	Sheter; Sidewalk; Bus Pull-off Lane Sidewalk Stone Bench; Sidewalk	Mid Near Far Mid Mear Mid Near	Y Y Y Y Y Y Y Y Y Y Y Y Y Y Y Y Y Y Y	N Y Y N N N N N N N N N N N N N N N N N	Y N N N N N N N N N N N N N N N N N N N	N N N N N N	N Y N N N N N N N N N N N N N N N N N N	Street Street None Street Nolar on bus stop sign post Street	Y N N N N N N N N N N N N N N N N N N N
791 792 793 794 795 796 797 798 799 800 801 802 803 804 805 806 807 808 809 810 811 812 813	764307 Visitors Center on John St 794765 Savannah Hwy / West Harrison Rd 794765 Savannah Hwy / West Harrison Rd 794765 Savannah Hwy / Parish Rd 764243 Savannah Hwy / Parish Rd 764242 Savannah Hwy / Dupont Rd 794767 Savannah Hwy / Dupont Rd 794767 Savannah Hwy / Dupont Rd 794768 Savannah Hwy / West Oak Forest Dr 794769 Savannah Hwy / Mest Oak Forest Dr 794769 Savannah Hwy / Harrifft Dr 794773 Savannah Hwy / Harrifft Dr 794772 Savannah Hwy / Harrifft Dr 794773 Savannah Hwy / White Oak Dr 794775 Savannah Hwy / White Oak Dr 794775 Savannah Hwy / Wastfield Dr 794775 Savannah Hwy / Wastfield Dr 794775 Savannah Hwy / Paraton Ave 794765 Savannah Hwy / Paraton Ave 794765 Savannah Hwy / Paraton Ave 764514 Ashley River Rd / Glendale Dr 764517 Ashley River Rd / Glendale Dr 764517 Ashley River Rd / Selege Ln 764512 Ashley River Rd / Oled Parsonage Rd 764512 Ashley River Rd / Moodland Rd 764503 Ashley River Rd / Magwood Dr 764800 Ashley River Rd / Magwood Dr 764800 Ashley River Rd / Sledge Ln 764493 Ashley River Rd / Sledge Ln 764493 Ashley River Rd / Sledge Ln 764493 Ashley River Rd / Ashley Hwal Plantation Rd 764478 Ashley River Rd / Ashley Hwal Plantation Rd 764478 Ashley River Rd / Ashley Hwal Plantation Rd 764478 Ashley River Rd / Ashley Hwal Plantation Rd	Sheher; Sidewalk; Bus Pull-off Lane Sidewalk Stone Bench; Sidewalk	Mid Near Far Mid Mear Mid Near	Y Y Y Y Y Y Y Y Y Y Y Y Y Y Y Y Y Y Y	N Y Y N N N N N N N N N N N N N N N N N	Y N N N N N N N N N N N N N N N N N N N	N N N N N N	N Y N N N N N N N N N N N N N N N N N N	Street Street None Street Solar on bus stop sign post Street	Y N N N N N N N N N N N N N N N N N N N
791 792 793 794 795 796 797 798 799 800 801 802 803 804 805 806 807 808 809 811 812 813 814	764307 Visitors Center on John St 794764 Savannah Hwy / West Harrison Rd 794765 Savannah Hwy / Parish Rd 764242 Savannah Hwy / Parish Rd 764242 Savannah Hwy / Parish Rd 764242 Savannah Hwy / Plassed Sacrament School 794777 Savannah Hwy / Joupont Rd 794765 Savannah Hwy / West Oak Forest Dr 794765 Savannah Hwy / West Oak Forest Dr 794765 Savannah Hwy / Pariscriff Dr 794775 Savannah Hwy / Pariscriff Dr 794771 Savannah Hwy / Pariscriff Dr 794771 Savannah Hwy / Pariscriff Dr 794775 Savannah Hwy / White Oak Dr 794775 Savannah Hwy / White Oak Dr 794775 Savannah Hwy / Waston Ave 794776 Savannah Hwy / Pariscriff Dr 794775 Savannah Hwy / Ordenas Rd 764313 Savannah Hwy / Ordenas Rd 764313 Savannah Hwy / Ordenas Rd 764317 Achley River Rd / Old Parsonage Rd 764507 Achley River Rd / Old Parsonage Rd 764503 Ashley River Rd / Mogwood Dr 764497 Achley River Rd / Magwood Dr 764497 Achley River Rd / Magwood Dr 764497 Achley River Rd / Planters Trace Apartments 764485 Achley River Rd / Planters Trace Apartments 764485 Achley River Rd / Planters Trace Apartments 764485 Achley River Rd / Richmond St 764457 Tokley River Rd / Richmond St	Shelter; Sidewalk; Bus Pull-off Lane Sidewalk Stone Bench; Sidewalk	Mid Near Far Mid Mear Mid Near	Y Y Y Y Y Y Y Y Y Y Y Y Y Y Y Y Y Y Y	N Y Y N N N N N N N N N N N N N N N N N	Y N N N N N N N N N N N N N N N N N N N	N N N N N N	N Y N N N N N N N N N N N N N N N N N N	Street Street None Street Nolar on bus stop sign post Street	Y N N N N N N N N N N N N N N N N N N N
791 792 793 794 795 796 797 798 797 801 802 803 804 805 806 807 808 809 810 811 812 813 814 815	764307 Visitors Center on John St 794765 Savannah Hwy / West Harrison Rd 794765 Savannah Hwy / West Harrison Rd 794765 Savannah Hwy / Parish Rd 764243 Savannah Hwy / Parish Rd 764242 Savannah Hwy / Dupont Rd 794767 Savannah Hwy / Dupont Rd 794767 Savannah Hwy / Dupont Rd 794768 Savannah Hwy / West Oak Forest Dr 794769 Savannah Hwy / Mest Oak Forest Dr 794769 Savannah Hwy / Harrifft Dr 794773 Savannah Hwy / Harrifft Dr 794772 Savannah Hwy / Harrifft Dr 794773 Savannah Hwy / White Oak Dr 794775 Savannah Hwy / White Oak Dr 794775 Savannah Hwy / Wastfield Dr 794775 Savannah Hwy / Wastfield Dr 794775 Savannah Hwy / Paraton Ave 794765 Savannah Hwy / Paraton Ave 794765 Savannah Hwy / Paraton Ave 764514 Ashley River Rd / Glendale Dr 764517 Ashley River Rd / Glendale Dr 764517 Ashley River Rd / Selege Ln 764512 Ashley River Rd / Oled Parsonage Rd 764512 Ashley River Rd / Moodland Rd 764503 Ashley River Rd / Magwood Dr 764800 Ashley River Rd / Magwood Dr 764800 Ashley River Rd / Sledge Ln 764493 Ashley River Rd / Sledge Ln 764493 Ashley River Rd / Sledge Ln 764493 Ashley River Rd / Ashley Hwal Plantation Rd 764478 Ashley River Rd / Ashley Hwal Plantation Rd 764478 Ashley River Rd / Ashley Hwal Plantation Rd 764478 Ashley River Rd / Ashley Hwal Plantation Rd	Sheter; Sidewalk; Bus Pull-off Lane Sidewalk Stone Bench; Sidewalk	Mid Near Far Mid Mid Near Mid Near	Y Y Y Y Y Y Y Y Y Y Y Y Y Y Y Y Y Y Y	N Y Y N N N N N N N N N N N N N N N N N	Y N N N N N N N N N N N N N N N N N N N	N N N N N N	N Y N N N N N N N N N N N N N N N N N N	Street Street None Street Solar on bus stop sign post Street None	Y N N N N N N N N N N N N N N N N N N N
791 792 793 794 795 796 797 798 799 800 801 802 803 804 805 806 807 808 809 810 811 811 812 813 814 815 816	764307 Visitors Center on John St 794764 Savannah Hwy / West Harrison Rd 794765 Savannah Hwy / Bessed Sacrament School 794777 Savannah Hwy / Joupont Rd 794765 Savannah Hwy / Pathish Rd 764242 Savannah Hwy / Joupont Rd 794767 Savannah Hwy / Joupont Rd 794765 Savannah Hwy / West Oak Forest Dr 794767 Savannah Hwy / West Oak Forest Dr 794765 Savannah Hwy / Herare Dr 794767 Savannah Hwy / Harrier Dr 794775 Savannah Hwy / Harrier Dr 794775 Savannah Hwy / Harrier Dr 794775 Savannah Hwy / Waston Ave 794775 Savannah Hwy / Harrier Rd 764313 Savannah Hwy / Brasen Rd 764313 Savannah Hwy / Brasen Rd 764313 Savannah Hwy / Brasen Rd 764317 Ashley River Rd / Gledrale Dr 764517 Ashley River Rd / Jold Parsonage Rd 764517 Ashley River Rd / Jold Parsonage Rd 764503 Ashley River Rd / Magwood Dr 764807 Ashley River Rd / Jolgwood Rd 764807 Ashley River Rd / Planters Trace Apartments 764835 Ashley River Rd / Planters Trace Apartments 764845 Ashley River Rd / Flow Plaul Cantrell Bivd SB 764480 Criesna Rod / Carverwood Ln	Shetter; Sidewalk; Stone Bench; Sidewalk Stone Bench; Sidewalk	Mid Near Far Mid Mid Near Mid Near	Y Y Y Y Y Y Y Y Y Y Y Y Y Y Y Y Y Y Y	N Y Y N N N N N N N N N N N N N N N N N	Y N N N N N N N N N N N N N N N N N N N	N N N N N N N	N	Street Street None Street Solar on bus stop sign post Street None None None None None	Y N N N N N N N N N N N N N N N N N N N
791 792 793 794 795 796 796 797 798 801 802 803 804 805 806 807 808 810 811 812 813 814 815 816 817	764307 Visitors Center on John St 794765 Savannah Hwy / West Harrison Rd 794765 Savannah Hwy / Parish Rd 794765 Savannah Hwy / Parish Rd 794765 Savannah Hwy / Parish Rd 794765 Savannah Hwy / Dupont Rd 794767 Savannah Hwy / Dupont Rd 794767 Savannah Hwy / West Oak Forest Dr 794767 Savannah Hwy / West Oak Forest Dr 794769 Savannah Hwy / Harrier Dr 794779 Savannah Hwy / Harrier Dr 794771 Savannah Hwy / Harrier Dr 794771 Savannah Hwy / Harrier Dr 794772 Savannah Hwy / White Oak Dr 794775 Savannah Hwy / Bratchin Ave 794776 Savannah Hwy / Waston Ave 794776 Savannah Hwy / Bratchin Ave 794776 Savannah Hwy / Bratchin Ave 794776 Savannah Hwy / Bratchin Ave 794776 Savannah Hwy / Parish Rd 764324 Ashley River Rd / Glendale Dr 764324 Ashley River Rd / Glendale Dr 764517 Ashley River Rd / Woodland Rd 764503 Ashley River Rd / Woodland Rd 764503 Ashley River Rd / Magwood Dr 764497 Ashley River Rd / Maghand Rd 764497 Ashley River Rd / Ashley Hall Plantation Rd 764478 Ashley River Rd / Rokhey Hall Plantation Rd 764478 Ashley River Rd / Rokhey Hall Plantation Rd 764484 Orleans Rd / Carrier Wood La	Shelter; Sidewalk Stone Bench; Sidewalk Stone Bench; Sidewalk	Mid Near Far Mid Mid Near Mid Near	Y Y Y Y Y Y Y Y Y Y Y Y Y Y Y Y Y Y Y	N Y Y N N N N N N N N N N N N N N N N N	Y N N N N N N N N N N N N N N N N N N N	N N N N N N N N N N N N N N N N N N N	N	Street Street None Street None Street Solar on bus stop sign post Street Solar on bus stop sign post	Y N N N N N N N N N N N N N N N N N N N
791 792 793 794 795 796 797 798 799 800 801 802 803 804 805 806 807 808 809 810 811 812 813 814 815 816 817	764307 Visitors Center on John St 794765 Savannah Hwy / West Harrison Rd 794765 Savannah Hwy / Parish Rd 794765 Savannah Hwy / Parish Rd 794765 Savannah Hwy / Parish Rd 794765 Savannah Hwy / Dupont Rd 794767 Savannah Hwy / Dupont Rd 794767 Savannah Hwy / Polio Rd 794768 Savannah Hwy / West Oak Forest Dr 794769 Savannah Hwy / Polio Rd 794769 Savannah Hwy / Polio Rd 794769 Savannah Hwy / Pristrufff Dr 794771 Savannah Hwy / Pristrufff Dr 794771 Savannah Hwy / White Oak Dr 794775 Savannah Hwy / Pristruff Dr 794776 Savannah Hwy / Pristruff Dr 794776 Savannah Hwy / Orleans Rd 764314 Ashley River Rd / Glendale Dr 764314 Ashley River Rd / Glendale Dr 764517 Ashley River Rd / Glendale Dr 764517 Ashley River Rd / Woodland Rd 764502 Ashley River Rd / Magwood Dr 764497 Ashley River Rd / Sledge Ln 764493 Ashley River Rd / Sledge Ln 764493 Ashley River Rd / Sledge Ln 764493 Ashley River Rd / Ashley Hall Plantation Rd 764478 Ashley River Rd / Ashley Hall Plantation Rd 764478 Ashley River Rd / Ashley Hall Plantation Rd 764478 Ashley River Rd / Ashley Hall Plantation Rd 764478 Ashley River Rd / Paul Cantrell Blvd SB 764430 Orleans Rd / Carrier St 764480 Orleans Rd / Carrier St	Shelter; Sidewalk; Stone Bench; Sidewalk Stone Bench; Sidewalk	Mid Near Far Mid Mid Near Mid Near Far Far Far Far	Y Y Y Y Y Y Y Y Y Y Y Y Y Y Y Y Y Y Y	N Y Y N N N N N N N N N N N N N N N N N	Y N N N N N N N N N N N N N N N N N N N	N N N N N N N N N N N N N N N N N N N	N	Street Street None Street Solar on bus stop sign post Street None Solar on bus stop sign post Solar on bus stop sign post	Y N N N N N N N N N N N N N N N N N N N
791 792 793 794 795 796 797 798 800 801 802 803 804 805 806 807 808 811 812 813 814 815 816 817 818	764307 Visitors Center on John St 794765 Savannah Hwy / West Harrison Rd 794765 Savannah Hwy / Farish Rd 794765 Savannah Hwy / Farish Rd 794765 Savannah Hwy / Farish Rd 794765 Savannah Hwy / Plassed Sacrament School 794777 Savannah Hwy / Joupont Rd 794766 Savannah Hwy / West Oak Forest Dr 794765 Savannah Hwy / West Oak Forest Dr 794769 Savannah Hwy / Harriere Dr 794770 Savannah Hwy / Harriere Dr 794771 Savannah Hwy / Harriere Dr 794771 Savannah Hwy / Markifeld Dr 794772 Savannah Hwy / White Oak Dr 794775 Savannah Hwy / Worth Rd 794775 Savannah Hwy / Portan Are 794775 Savannah Hwy / Tortan Are 794775 Savannah Hwy / Portan Are 794775 Savannah Hwy / Portan Are 794775 Savannah Hwy / Portan Are 794775 Savannah Hwy / Orteans Rd 764313 Ashley River Rd / Bees Ferry Rd 764324 Ashley River Rd / Glendale Dr 764312 Ashley River Rd / Glendale Dr 764517 Ashley River Rd / Woodland Rd 764503 Ashley River Rd / Magwood Dr 764807 Ashley River Rd / Planters Trace Apartments 764485 Ashley River Rd / Alley Hall Plantation Rd 764485 Ashley River Rd / Planters Trace Apartments 764485 Ashley River Rd / Richmond St 764424 Orleans Rd / Carrier St 764428 Orleans Road / Carrier St 764428 Orleans Road / Carrier St 764430 Orleans Rd / Carrier St 764430 Holy (1 / Wappoo Rd 764307 Hwy G1 / Crull Dr	Sheter; Sidewalk Stone Bench; Sidewalk Stone Bench; Sidewalk	Mid Near Far Mid Mid Near Mid Near Far Mid Mid Near	Y Y Y Y Y Y Y Y Y Y Y Y Y Y Y Y Y Y Y	N Y Y N N N N N N N N N N N N N N N N N	Y N N N N N N N N N N N N N N N N N N N	N N N N N N N N N N N N N N N N N N N	N Y N N N N N N N N N N N N N N N N N N	Street Street None Street Solar on bus stop sign post Street Solar on bus stop sign post Street None None None None Solar on bus stop sign post	Y N N N N N N N N N N N N N N N N N N N
791 792 793 794 795 796 797 798 801 802 803 804 805 806 807 808 809 810 811 812 813 814 815 816 817 818	764307 Visitors Center on John St 794765 Savannah Hwy / West Harrison Rd 794765 Savannah Hwy / West Harrison Rd 794765 Savannah Hwy / Parish Rd 764243 Savannah Hwy / Parish Rd 764242 Savannah Hwy / Dupont Rd 794767 Savannah Hwy / Dupont Rd 794767 Savannah Hwy / Post Dak Forest Dr 794767 Savannah Hwy / West Oak Forest Dr 794769 Savannah Hwy / Parish Rd 794769 Savannah Hwy / Parish Rd 794769 Savannah Hwy / Parish Rd 794771 Savannah Hwy / Martfield Dr 794772 Savannah Hwy / Martfield Dr 794772 Savannah Hwy / Withe Oak Dr 794775 Savannah Hwy / Wast Oak Parish 794775 Savannah Hwy / Wast Oak Parish 794776 Savannah Hwy / Orleans Rd 764314 Ashley River Rd / Glendale Dr 764314 Ashley River Rd / Glendale Dr 764317 Ashley River Rd / Glendale Dr 764317 Ashley River Rd / Woodland Rd 764517 Ashley River Rd / Woodland Rd 764503 Ashley River Rd / Magwood Dr 764497 Ashley River Rd / Magwood Dr 764497 Ashley River Rd / Sledge Ln 764493 Ashley River Rd / Ashley Hall Plantation Rd 764493 Ashley River Rd / Ashley Hall Plantation Rd 764493 Ashley River Rd / Ashley Hall Plantation Rd 764493 Ashley River Rd / Ashley Hall Plantation Rd 7644948 Ashley River Rd / Ashley Hall Plantation Rd 7644948 Ashley River Rd / Parish River Rd / Section Rd 764493 Ashley River Rd / Parish River Rd 7644948 Ashley River Rd / Parish River Rd 7644948 Ashley River Rd / Parish River St 7644494 Sakley River Rd / Ashley Hall Plantation Rd 7644948 Ashley River Rd / Carverwood Ln 800545 Sam Rittenberg Bird / Orleans Rd 764301 Hwy Gl / Yapanok Rd 764306 Hwy Gl / Yapanok Rd	Sheter; Sidewalk Stone Bench; Sidewalk Stone Bench; Sidewalk	Mid Near Far Mid Mear Mid Near Far Mid Mid Mear Mid Mear	Y Y Y Y Y Y Y Y Y Y Y Y Y Y Y Y Y Y Y	N Y Y N N N N N N N N N N N N N N N N N	Y N N N N N N N N N N N N N N N N N N N	N N N N N N N N N N N N N N N N N N N	N	Street None Street None Street Solar on bus stop sign post Street Solar on bus stop sign post None None None None None None None None Solar on bus stop sign post	Y N N N N N N N N N N N N N N N N N N N
791 792 793 794 795 796 797 798 799 800 801 802 803 804 805 806 807 808 809 811 812 813 814 815 816 817 818 819 820 821	764307 Visitors Center on John St 794765 Savannah Hwy / West Harrison Rd 794765 Savannah Hwy / West Harrison Rd 794765 Savannah Hwy / Farish Rd 794765 Savannah Hwy / Parish Rd 794765 Savannah Hwy / Dupont Rd 794767 Savannah Hwy / Dupont Rd 794767 Savannah Hwy / West Oak Forest Dr 794765 Savannah Hwy / West Oak Forest Dr 794769 Savannah Hwy / Harrison Pr 794769 Savannah Hwy / Harrison Pr 794771 Savannah Hwy / Harrison Pr 794771 Savannah Hwy / Harrison Ave 794775 Savannah Hwy / Waston Ave 794775 Savannah Hwy / Wortson Ave 794775 Savannah Hwy / Wortson Ave 794775 Savannah Hwy / Vortson Rd 794775 Savannah Hwy / Parison Ave 794775 Savannah Hwy / Parison Ave 794775 Savannah Hwy / Parison Ave 794775 Savannah Hwy / Orteans Rd 764313 Ashiey River Rd / Glendale Dr 764324 Ashiey River Rd / Glendale Dr 764527 Ashiey River Rd / Glendale Dr 764527 Ashiey River Rd / Woodland Rd 764503 Ashiey River Rd / Magwood Dr 764809 Ashiey River Rd / Magwood Dr 764807 Ashiey River Rd / Magwood Dr 764807 Ashiey River Rd / Magwood Dr 764807 Ashiey River Rd / Palnetrs Trace Apartments 764437 Ashiey River Rd / Palnetrs Trace Apartments 764438 Ashiey River Rd / Palnetrs Trace Apartments 764434 Orleans Rd / Carrier St 764434 Orleans Rd / Carrier St 764434 Orleans Rd / Carrier St 764436 Orleans Rd / Carrier St 764436 Orleans Rd / Carrier St 764436 Hwy G1 / Cruil Dr 764396 Hwy G1 / Falkirk Dr 764396 Hwy G1 / Falkirk Dr 764396 Hwy G1 / Falkirk Dr	Sheter; Sidewalk; Bus Pull-off Lane Sidewalk Stone Bench; Sidewalk	Mid Near Far Mid Mid Near Mid Near Mid Mid Near Far Far Far Mid Mid Mid Mid	Y Y Y Y Y Y Y Y Y Y Y Y Y Y Y Y Y Y Y	N Y Y N N N N N N N N N N N N N N N N N	Y N N N N N N N N N N N N N N N N N N N	N N N N N N N N N N N N N N N N N N N	N Y N N N N N N N N N N N N N N N N N N	Street Street None Street Solar on bus stop sign post Street Solar on bus stop sign post Solar in Shelter Solar in Shelter	Y N N N N N N N N N N N N N N N N N N N
791 792 793 794 795 796 797 798 799 800 801 802 803 804 805 806 807 808 809 810 811 812 813 814 815 816 817 818 819 821 822	764307 Visitors Center on John St 794765 Savannah Hwy / West Harrison Rd 794765 Savannah Hwy / West Harrison Rd 794765 Savannah Hwy / Parish Rd 764242 Savannah Hwy / Dupont Rd 794767 Savannah Hwy / Dupont Rd 794767 Savannah Hwy / Dupont Rd 794768 Savannah Hwy / Vest Oak Forest Dr 794769 Savannah Hwy / Mest Oak Forest Dr 794769 Savannah Hwy / Harriff Dr 794779 Savannah Hwy / Harriff Dr 794771 Savannah Hwy / Harriff Dr 794772 Savannah Hwy / Harriff Dr 794772 Savannah Hwy / White Oak Dr 794773 Savannah Hwy / White Oak Dr 794773 Savannah Hwy / White Oak Dr 794773 Savannah Hwy / Paraton Ave 79476 Savannah Hwy / Paraton Ave 794775 Savannah Hwy / Paraton Ave 794775 Savannah Hwy / Orleans Rd 764314 Ashley River Rd / Glendale Dr 764314 Ashley River Rd / Glendale Dr 764314 Ashley River Rd / Glendale Dr 764315 Ashley River Rd / Olay Parsonage Rd 764512 Ashley River Rd / Moodland Rd 764503 Ashley River Rd / Moodland Rd 764800 Ashley River Rd / Magwood Dr 764497 Ashley River Rd / Magwood Dr 764497 Ashley River Rd / Sledge Ln 764493 Ashley River Rd / Sledge Ln 764493 Ashley River Rd / Ashley Hall Plantation Rd 764478 Ashley River Rd / Ashley Hall Plantation Rd 764484 Orleans Road / Carverwood Ln 800545 Sam Rittenberg Blwd / Orleans Rd 764310 Hwy 61 / Yapapoo Rd 764390 Hwy 61 / Yapapoo Rd 764390 Hwy 61 / Spanish Oaks Apartments 764393 Hwy 61 / Spanish Oaks Apartments 764393 Hwy 61 / Spanish Oaks Apartments	Shelter; Sidewalk Stone Bench; Sidewalk Stone Bench; Sidewalk	Mid Near Far Mid Mear Mid Near Far Mid Mid Mear Mid Mear	Y Y Y Y Y Y Y Y Y Y Y Y Y Y Y Y Y Y Y	N Y Y N N N N N N N N N N N N N N N N N	Y N N N N N N N N N N N N N N N N N N N	N N N N N N N N N N N N N N N N N N N	N	Street None Street None Street Solar on bus stop sign post Street Solar on bus stop sign post None None None None None None None None Solar on bus stop sign post Solar on bus stop sign post	Y N N N N N N N N N N N N N N N N N N N
791 792 793 794 795 796 797 798 799 800 801 802 803 804 805 806 807 808 809 810 811 812 813 814 815 816 817 818 819 821 822	764307 Visitors Center on John St 794765 Savannah Hwy / West Harrison Rd 794765 Savannah Hwy / West Harrison Rd 794765 Savannah Hwy / Farish Rd 794765 Savannah Hwy / Parish Rd 794765 Savannah Hwy / Dupont Rd 794767 Savannah Hwy / Dupont Rd 794767 Savannah Hwy / West Oak Forest Dr 794765 Savannah Hwy / West Oak Forest Dr 794769 Savannah Hwy / Harrison Pr 794769 Savannah Hwy / Harrison Pr 794771 Savannah Hwy / Harrison Pr 794771 Savannah Hwy / Harrison Ave 794775 Savannah Hwy / Waston Ave 794775 Savannah Hwy / Wortson Ave 794775 Savannah Hwy / Wortson Ave 794775 Savannah Hwy / Vortson Rd 794775 Savannah Hwy / Parison Ave 794775 Savannah Hwy / Parison Ave 794775 Savannah Hwy / Parison Ave 794775 Savannah Hwy / Orteans Rd 764313 Ashiey River Rd / Glendale Dr 764324 Ashiey River Rd / Glendale Dr 764527 Ashiey River Rd / Glendale Dr 764527 Ashiey River Rd / Woodland Rd 764503 Ashiey River Rd / Magwood Dr 764809 Ashiey River Rd / Magwood Dr 764807 Ashiey River Rd / Magwood Dr 764807 Ashiey River Rd / Magwood Dr 764807 Ashiey River Rd / Palnetrs Trace Apartments 764437 Ashiey River Rd / Palnetrs Trace Apartments 764438 Ashiey River Rd / Palnetrs Trace Apartments 764434 Orleans Rd / Carrier St 764434 Orleans Rd / Carrier St 764434 Orleans Rd / Carrier St 764436 Orleans Rd / Carrier St 764436 Orleans Rd / Carrier St 764436 Hwy G1 / Cruil Dr 764396 Hwy G1 / Falkirk Dr 764396 Hwy G1 / Falkirk Dr 764396 Hwy G1 / Falkirk Dr	Sheter; Sidewalk; Bus Pull-off Lane Sidewalk Stone Bench; Sidewalk	Mid Near Far Mid Mid Near Mid Near Mid Mid Near Far Far Far Mid Mid Mid Mid	Y Y Y Y Y Y Y Y Y Y Y Y Y Y Y Y Y Y Y	N Y Y N N N N N N N N N N N N N N N N N	Y N N N N N N N N N N N N N N N N N N N	N N N N N N N N N N N N N N N N N N N	N Y N N N N N N N N N N N N N N N N N N	Street Street None Street Solar on bus stop sign post Street Solar on bus stop sign post Solar in Shelter Solar in Shelter	Y N N N N N N N N N N N N N N N N N N N

826 764330 St Andrews Blvd / Sycamore Ave										
	Sidewalk	Far	Υ	N	Υ	N	N	N	Solar on bus stop sign post	Y
827 764326 St Andrews Blvd / Avondale Ave	Sidewalk; Bike Lane		Y	N	N			N	Street	N
828 764301 Hwy 61 / Oakdale Pl	Sidewalk; Bike Lane		Y	N	N			N	Street	N
829 764274 St. Andrews Blvd / Riverdale Dr	Sidewalk; Bike Lane		Y	N	N			N	Street	N
830 764265 Hwy 61 / Parish Rd	Bike Lane; Sidewalk		Y	N	N			N	None	N
831 764244 Hwy 61 / West Harrison Rd	Sidewalk		Υ	N	N			N	None	N
832 819988 Fielding Connector / Ripley Point Dr		Near	N	N	N	N	N	N	Solar on bus stop sign post	Υ
833 819979 Fielding Connector / Ripley Point Dr.		Near	N	N	N	N	N	N	None	Y
834 764241 St. Andrews Blvd / Savannah Hwy	Crosswalk: Sidewalk		Y	N	Υ			N	None	N
835 2448617 Chuck Dawley Blvd / S Shadow Dr	Sidewalk	Mid	Y	N	N	N	N	N	None	Unknown
836 764259 St Andrews Blvd / Sheldon Rd	Sidewalk: Bike Lane		Y	N	N			N	Street	N
837 794837 St Andrews Blvd / Colony Dr	Sidewalk: Bike Lane		Y	N	N			N	Street	N
838 794839 St Andrews Blvd / Oakdale Pl	Bike Lane; Sidewalk		Y	N	N			N	Street	N
839 764311 St Andrews Blvd / Penn Ave	Sidewalk; Bike Lane		Y	N	N			N	Street	N
840 794841 St Andrews Blvd / Sycamore Ave	Sidewalk	Far	Y	N	Υ	N	N	N	Street	N
841 819980 St. Andrews Blvd / 5th Ave @ Taco Bell				N				N	None	N
842 819981 Ashley River Rd / Carriage Ln	Sidewalk	Mid	Y	N	N	N	N	N	None	N
843 794849 Ashley River Rd / Playground Rd	Sidewalk	IIII	· v	N	N			N	None	N
844 794850 Ashley River Rd / Heathwood Drive	Sidewalk	Mid	· v	N	N	N	N	N	Solar on bus stop sign post	N N
845 794851 Ashley River Rd / Ashley Hall Rd	Sidewalk	IVIIU	· v	N	N			N	None	N N
846 764403 Ashley River Rd / Westover Dr	Bench: Sidewalk	Mid	v	Y- Donated	N N	N	N	N N	Solar on bus stop sign post	N N
847 794854 Ashely River Rd / Wappoo Rd	Commercial Bench; Sidewalk	IVIIG	· v	Y- Commercial	N	.,	.,	N	Street	N N
848 794858 Orleans Rd / Carverwood Ln	Commercial Bench, Sidewalk		'	r- commercial	IN			N N	Street	N N
849 794860 Orleans Rd / Carrie St	Sidewalk		٧	N	N			N N	Street	N N
850 794863 Tobias Gadsden Blvd / Paul Cantrell Blvd	Sidewalk		, , , , , , , , , , , , , , , , , , ,	N	N N			N N	None	N N
				IN				IN		N
	Sidewalk									
851 794866 Ashley River Rd / Ashley Hall Plantation Rd				N				N	None	N
 794866 Ashley River Rd / Ashley Hall Plantation Rd 764499 Ashley River Rd / Magwood Dr 	Sidewalk		Y	N N	N			N	None	N
851 794866 Ashley River Rd / Ashley Hall Plantation Rd 852 764499 Ashley River Rd / Magwood Dr 853 819982 Sahley River Rd / Dogwood Rd			Y N	N N Y	N N			N N	None None	
851 794866 Ashley River Rd / Ashley Hall Plantation Rd 852 764499 Ashley River Rd / Magwood Dr 853 819982 Ashley River Rd / Dogwood Rd 854 819983 Ashley River Rd / Pierpont Ave	Sidewalk Bench		N	N N Y	N			N N N	None None None	N N N
851 794866 Ashley River Rd / Ashley Hall Plantation Rd 852 764499 Ashley River Rd / Magwood Dr 853 819982 Ashley River Rd / Dogwood Rd 854 819983 Ashley River Rd / Plerpont Ave 855 819984 Ashley River Rd / Old Parsonage Rd	Sidewalk	Near		N N Y			N	N N N	None None None None	N N N N
851 794866 Ashley River Rd / Ashley Hall Plantation Rd 852 764499 Ashley River Rd / Magwood Dr 853 819982 Ashley River Rd / Degwood Rd 84 819983 Ashley River Rd / Pierpont Ave 855 819984 Ashley River Rd / Old Parsonage Rd 856 819985 Ashley River Rd / Glendale Dr	Sidewalk Bench Bench; Sidewalk	Near	N	Y	N N		N	N N N N	None None None None None	N N N
851 794866 Ashley River Rd / Ashley Hall Plantation Rd 852 76499 Ashley River Rd / Magwood Dr 853 819982 Ashley River Rd / Dogwood Rd 854 819983 Ashley River Rd / Flerpont Ave 855 819984 Ashley River Rd / Old Parsonage Rd 856 819985 Ashley River Rd / Glendale Dr 857 847937 Ashley River Rd / Ollais Gadson Blvd	Sidewalk Bench Bench; Sidewalk Sidewalk		N Y	Y	N N			N N N N N	None None None None None	N N N N N
851 794866 Ashley River Rd / Ashley Hall Plantation Rd 852 764499 Ashley River Rd / Magwood Dr 853 819982 Ashley River Rd / Degwood Rd 854 819993 Ashley River Rd / Plerpont Ave 855 819994 Ashley River Rd / Id Plarsonage Rd 856 819995 Ashley River Rd / Glendale Dr 857 847937 Ashley River Rd / Tobias Gadson Blvd 858 764246 Calboun St / Courtenay Dr	Sidewalk Bench Bench; Sidewalk	Far	Y Y Y	Y Y N Y	N N N	Y	N N	N N N N	None None None None None None Sone Sone	N N N N
851 794866 Ashley River Rd / Ashley Hall Plantation Rd 852 764499 Ashley River Rd / Magwood Dr 853 819952 Ashley River Rd / Dogwood Rd 854 819982 Ashley River Rd / Depront Ave 855 819984 Ashley River Rd / Old Parsonage Rd 856 819985 Ashley River Rd / Glendale Dr 857 847937 Ashley River Rd / Glendale Dr 858 764246 Calhoun St, Courtenay Dr 859 7240246 Calhoun St, Courtenay Dr 859 7260250 Calbas Gaddeen Blvd / Ashley River Rd	Sidewalk Bench Bench; Sidewalk Sidewalk Bench; Sidewalk		N Y	Y Y N Y N	N N N N Y	Y N		N N N N N	None None None None None Street None	N N N N N
851 794866 Ashley River Rd / Ashley Hall Plantation Rd 852 764499 Ashley River Rd / Magwood Dr 853 819982 Ashley River Rd / Dogwood Rd 854 819983 Ashley River Rd / Depront Ave 855 819984 Ashley River Rd / Ole Parsonage Rd 856 819995 Ashley River Rd / Glendale Dr 857 847937 Ashley River Rd / Glendale Dr 858 764246 Calhoun St / Courtenay Dr 859 220920 Tobias Gadsden Blvd / Ashley River Rd 860 349035 3sm Rittenberg Blvd / Orleans Rd	Sidewalk Bench Bench; Sidewalk Sidewalk	Far	Y Y Y	Y Y N Y	N N N		N	N N N N N	None None None None None Sone None None None None None None None	N N N N N N N N N N N N N N N N N N N
851 794866 Ashley River Rd / Ashley Hall Plantation Rd 852 764499 Ashley River Rd / Magwood Dr 853 819952 Ashley River Rd / Dogwood Rd 854 819982 Ashley River Rd / Depront Ave 855 819984 Ashley River Rd / Old Parsonage Rd 856 819985 Ashley River Rd / Glendale Dr 857 847937 Ashley River Rd / Glendale Dr 858 764246 Calhoun St, Courtenay Dr 859 7240246 Calhoun St, Courtenay Dr 859 7260250 Calbas Gaddeen Blvd / Ashley River Rd	Sidewalk Bench Bench; Sidewalk Sidewalk Bench; Sidewalk	Far	Y Y Y N	Y Y N Y N	N N N N Y		N	N N N N N N	None None None None None Street None	N N N N N N N N N N N N N N N N N N N
851 794866 Ashley River Rd / Ashley Hall Plantation Rd 852 764499 Ashley River Rd / Magwood Dr 853 819982 Ashley River Rd / Dogwood Rd 854 819983 Ashley River Rd / Depront Ave 855 819984 Ashley River Rd / Ole Parsonage Rd 856 819995 Ashley River Rd / Glendale Dr 857 847937 Ashley River Rd / Glendale Dr 858 764246 Calhoun St / Courtenay Dr 859 220920 Tobias Gadsden Blvd / Ashley River Rd 860 349035 3sm Rittenberg Blvd / Orleans Rd	Sidewalk Bench Bench; Sidewalk Sidewalk Bench; Sidewalk	Far	Y Y Y N	Y Y N Y N	N N N N Y		N	N N N N N N N	None None None None None Sone None None None None None None None	N N N N N N N N N N N N N N N N N N N
851 794866 Ashley River Rd / Ashley Hall Plantation Rd 852 764499 Ashley River Rd / Magwood Dr 853 819952 Ashley River Rd / Dogwood Rd 854 819958 Ashley River Rd / Plepront Ave 855 819958 Ashley River Rd / Glendale Dr 856 819958 Ashley River Rd / Glendale Dr 857 847937 Ashley River Rd / Oliohas Gadson Blvd 858 764246 Callmont Y, Courtenay Dr 859 2320920 Toblas Gadsden Blvd / Ashley River Rd 860 848053 Sam Rittenberg Blvd / Orleans Rd 861 848054 Ashley River Rd / Rivinmond St	Sidewalk Bench Bench; Sidewalk Sidewalk Bench; Sidewalk	Far	Y Y Y N	Y Y N Y N	N N N N Y		N	N N N N N N N	None None None None None Street None None None None None None None None	N N N N N N N N N N N N N N N N N N N
851 794866 Ashley River Rd / Ashley Hall Plantation Rd 852 76499 Ashley River Rd / Magwood Dr 853 819892 Ashley River Rd / Dogwood Rd 854 819983 Ashley River Rd / Degwood Rd 855 819984 Ashley River Rd / Ole Parsonage Rd 856 819995 Ashley River Rd / Glendale Dr 857 847937 Ashley River Rd / Dolas Gadson Blvd 858 764246 Calhoun St, Courtenay Dr 859 2320920 Tolas Gadsden Blvd / Ashley River Rd 860 848053 Sam Rittenberg Blvd / Orleans Rd 861 848053 Ashley River Rd / Richmond St 862 848055 Ashley River Rd / Flatners Trace Apartments 863 848055 Ashley River Rd / Sledge Ln 864 839430 Festival Centre Park & Ritle	Sidewalk Bench Bench; Sidewalk Sidewalk Bench; Sidewalk Sidewalk	Far Near	Y Y Y Y Y Y	Y Y N Y N	N N N N Y		N	N N N N N N N N N	None None None None None Street None None None None None None None None	N N N N N N N N N N N N N N N N N N N
851 794866 Ashley River Rd / Ashley Hall Plantation Rd 852 764499 Ashley River Rd / Magwood Dr 853 819982 Ashley River Rd / Degwood Rd 854 819993 Ashley River Rd / Plerpont Ave 855 819994 Ashley River Rd / IdP arsonage Rd 856 819995 Ashley River Rd / Glendale Dr 857 847937 Ashley River Rd / Tobias Gadson Blvd 858 764246 Calboun St / Courtenay Dr 859 2320920 Tobias Gadsden Blvd / Ashley River Rd 860 849035 Ashley River Rd / Richmond St 861 849055 Ashley River Rd / Richmond St 862 849055 Ashley River Rd / Richmond St 863 849055 Ashley River Rd / Richmond St 864 849055 Ashley River Rd / Richmond St 865 849056 Ashley River Rd / Richmond St 866 849056 Ashley River Rd / Richmond St	Sidewalk Bench Bench; Sidewalk Sidewalk Bench; Sidewalk Sidewalk	Far	Y Y Y Y Y Y	Y Y Y N Y N Y N Y Y Y Y Y Y	N N N N Y		N	N N N N N N N N N N N N N N N N N N N	None None None None None Street None None None None None None None None	N N N N N N N N N N N N N N N N N N N
851 794866 Ashley River Rd / Ashley Hall Plantation Rd 852 76499 Ashley River Rd / Magwood Dr 853 819892 Ashley River Rd / Dogwood Rd 854 819983 Ashley River Rd / Degwood Rd 855 819984 Ashley River Rd / Ole Parsonage Rd 856 819995 Ashley River Rd / Glendale Dr 857 847937 Ashley River Rd / Dolas Gadson Blvd 858 764246 Calhoun St, Courtenay Dr 859 2320920 Tolas Gadsden Blvd / Ashley River Rd 860 848053 Sam Rittenberg Blvd / Orleans Rd 861 848053 Ashley River Rd / Richmond St 862 848055 Ashley River Rd / Flatners Trace Apartments 863 848055 Ashley River Rd / Sledge Ln 864 839430 Festival Centre Park & Ritle	Sidewalk Bench Bench; Sidewalk Sidewalk Bench; Sidewalk Sidewalk	Far Near	Y Y Y Y Y Y Y Y Y	Y Y N Y N N Y N N N N N N N N N N N N N	N N N N N N N N N N N N N N N N N N N	N	N N	N N N N N N N N N N	None None None None None None None None	N N N N N N N N N N N N N N N N N N N
851 794866 Ashley River Rd / Ashley Hall Plantation Rd 852 764499 Ashley River Rd / Magwood Dr 853 819982 Ashley River Rd / Dogwood Rd 854 819983 Ashley River Rd / Dogwood Rd 855 819984 Ashley River Rd / Old Parsonage Rd 856 819995 Ashley River Rd / Glendale Dr 857 847937 Ashley River Rd / Tobias Gadson Blvd 858 764246 Calhoun St / Courtenay Dr 859 230920 Tobias Gadsden Blvd / Ashley River Rd 860 840034 Ashley River Rd / Richmond St 861 840034 Ashley River Rd / Richmond St 862 840055 Ashley River Rd / Sledge Ln 864 839430 Festival Centre Park & Ride 865 2319801 Statut Engals Blwd / Wando Crossing Shopping Center	Sidewalk Bench Bench; Sidewalk Sidewalk Bench; Sidewalk Sidewalk Sidewalk Sidewalk	Far Near	Y Y Y Y Y N Y N	Y Y N N Y N N N N N N N N N N N N N N N	N N N N N Y N N	N	N N	N N N N N N N N N N N N	None None None None None Street None None None Street None Street Sone Sone Solar on bus stop sign post	N N N N N N N N N N N N N N N N N N N
851 794866 Ashley River Rd / Ashley Hall Plantation Rd 852 76499 Ashley River Rd / Magwood Dr 853 819982 Ashley River Rd / Degwood Rd 854 819983 Ashley River Rd / Plerpont Ave 855 819984 Ashley River Rd / Old Parsonage Rd 856 819985 Ashley River Rd / Glendale Dr 857 847937 Ashley River Rd / Olasia Gadson Blvd 858 764246 Calhoun St / Courtenay Dr 859 2309920 Tobas Gadsden Blvd / Ashley River Rd 860 848033 Sam Rittenberg Blvd / Orleans Rd 861 848054 Ashley River Rd / Hickmond St 862 848055 Ashley River Rd / Planters Trace Apartments 863 848056 Ashley River Rd / Planters Trace Apartments 864 389430 Testud Centre Park & Rivde 865 2319801 Stuart Engals Blvd / Wando Crossing Shopping Center 866 2320182 Ashley Phosphate Rd / Pepperdam Ave	Sidewalk Bench Bench; Sidewalk Sidewalk Bench; Sidewalk Sidewalk Sidewalk Sidewalk	Far Near	Y Y Y Y Y N Y N	Y N N N N N N N N N N N N N N N N N N	N N N N N Y N N	N	N N	N N N N N N N N N N N N N N N N N N N	None None None None None Street None None None None Street Solar on bus stop sign post Street	N N N N N N N N N N N N N N N N N N N
851 794866 Ashley River Rd / Ashley Hall Plantation Rd 852 764499 Ashley River Rd / Magwood Dr 853 819982 Ashley River Rd / Dogwood Rd 854 819983 Ashley River Rd / Dogwood Rd 855 819984 Ashley River Rd / Ole Parsonage Rd 856 819995 Ashley River Rd / Glendale Dr 857 847937 Ashley River Rd / Diasa Gadson Blvd 858 764246 Calhoun St / Courtenay Dr 859 250920 Tobias Gadsden Blvd / Ashley River Rd 860 848053 Ashley River Rd / Slethmond St 861 848054 Ashley River Rd / Richmond St 862 848055 Ashley River Rd / Sledge Ln 863 848056 Ashley River Rd / Sledge Ln 864 839420 Festival Centre Park & Ride 865 2139801 Stuart Engals Blvd / Wando Crossing Shopping Center 866 2320182 Ashley Phosphate Rd / Pepperdam Ave 867 2300195 Stuart Engals Blvd / Bowman Rd	Sidewalk Bench Bench; Sidewalk Sidewalk Bench; Sidewalk Sidewalk Sidewalk Sidewalk	Far Near Mid	Y Y Y Y N N Y	Y N N N N N N N N N N N N N N N N N N	N N N N N Y N N N N N N N N N N N N N N	N	N N	N N N N N N N N N N N N N N N N N N N	None None None None None Street None None None Street Solar on bus stop sign post Street Street	N N N N N N N N N N N N N N N N N N N