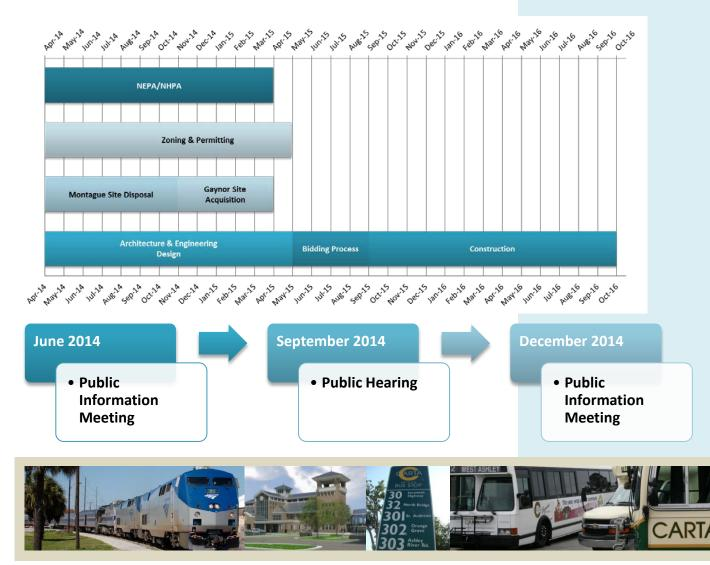
PROJECT SCHEDULE & NEXT STEPS

Next Steps: Summer/Fall 2014

- **G** Federal Transit Administration (FTA) to initiate process for National Environmental Protection Act (NEPA)/National Historic Preservation Act (NHPA);
- **CARTA** to begin the process of disposing of the W. Montague Avenue site;
- **CARTA** to continue development of site and building plan based on public comments;
- □ 2nd Public Meeting September 2014

Project Schedule





Stay informed at www.ridecarta.com/ intermodal-facility

Submit your comments in writing via email to:

cruze@ridecarta.com

or via mail to:

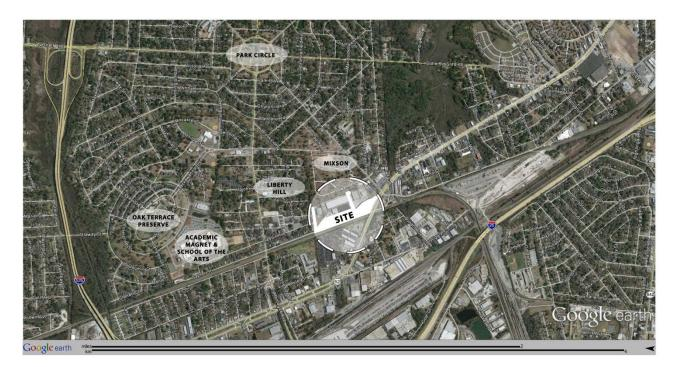
Charleston Area Regional Transportation Authority 36 John Street Charleston, SC 29403

CHARLESTON AREA REGIONAL **TRANSPORTATION AUTHORITY**

NORTH CHARLESTON **REGIONAL INTERMODAL TRANSPORTATION FACILITY**

The North Charleston Regional Intermodal Transportation Facility is proposed for the site where the current Amtrak Station stands on Gaynor Avenue. transportation center that can The Amtrak Station opened in 1956 and is improve the overall operational still in operation today. Plans include a efficiency of CARTA's bus 32,000 square-foot transportation hub transportation system serving the that will provide intermodal connections Charleston metro area, while between the Charleston Area Regional providing connectivity to other Transportation Authority (CARTA), transit alternatives including Amtrak, and Southeastern Stages. Amtrak train service, taxi service, future commuter service options, The purpose of this project is to develop a etc.

fully accessible, modern, intermodal





PROJECT HISTORY

1996 Feasibility Study Project Goals:

- Improve the image of transit in the region
- Integrate transportation modes and improve overall operations
- Promote accessibility of the Intermodal Facility and the modes it serves
- Promote economic development for North Charleston and the region
- Be cost-effective
- Maintain consistency and compatibility with regional and local plans



The 2009 Visioning Session resulted in a terminal building with iconic architectural features modeled after Charleston Union Station, which was constructed in 1907 and destroyed by fire in 1947.





1996: City of North Charleston initiates feasibility study that recommends site located on W. Montague Avenue

1997: City of North Charleston initiates **Environmental Assessment**

1998: Federal Transit Administration (FTA) issues Finding of No Significant Impact

2000: CARTA becomes official public transportation provider and project is transferred from City to CARTA

2001: Project acreage is expanded and Environmental Assessment is conducted

2002: FTA issues Finding of No Significant Impact

2008: CARTA begins architecture and engineering design of the site

2009: Visioning session defines Union Station design and building programming; CARTA completes Phase I of the infrastructure improvements on the site.

2010: Project receives State of Good **Repair Grant**

Design & engineering proceed with negotiations with CSX for sidetrack at W. Montague Site

2011: City of North Charleston receives grant from National Trust for Historic Places to determine historic significance for the Amtrak Station on Gaynor Avenue

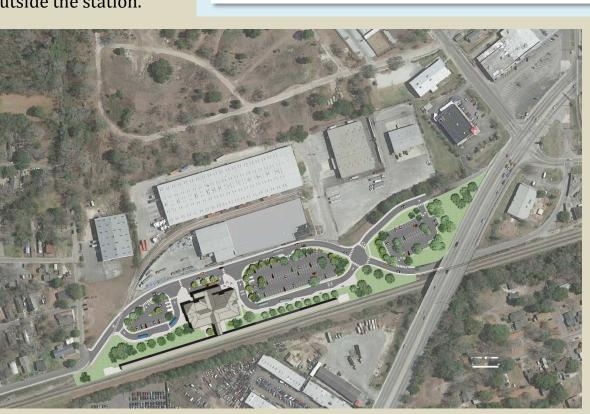
2012: CSX rejects platform permit without sidetrack; costs for sidetrack make site unfeasible for Amtrak

2014: CARTA begins the process of relocating the project to the current Amtrak Station site on Gaynor Avenue

PROJECT OVERVIEW



As a gateway to the Lowcountry, this proposed world-class facility would be a catalyst for future economic opportunity in the community and feature leasable retail, restaurant and office spaces. The project would also celebrate the cultural heritage of the Liberty Hill neighborhood in public spaces both inside and outside the station.



Project Funding: \$14.5 M

The 32,000 square-foot transportation hub proposed for the site of the current Amtrak station on Gaynor Avenue would provide connections between local CARTA bus service, Amtrak, and Southeastern Stages intercity buses.

Funding Partners:

Federal Transit Administration **Charleston County**



CARTA North Charleston Regional Intermodal Transportation Facilit